Call-in Information

• For audio, call:

• For more information and FAQs, see: <u>fisheries.noaa.gov/aquaculture-opportunity-areas</u>



Aquaculture Opportunity Areas (AOAs): Request for Information November 2020



Today's Presenters

 Kristy Beard: NOAA Fisheries Office of Aquaculture, Policy Analyst





 Dr. James Morris: NOS National Centers for Coastal Ocean Science, Marine Ecologist, Coastal Aquaculture Siting and Sustainability



Meeting Ground Rules

This Meeting is:

- An introduction to Aquaculture Opportunity Areas (AOAs) under E.O. 13921
- To accept oral public comments on the requested information in the Request for Information (RFI)

This Meeting is Not:

- Question and answer session
- About any specific permit application



E.O. 13921, Section 7: Aquaculture Opportunity Areas

- The Secretary of Commerce, in consultation with other appropriate Federal officials, appropriate Regional Fishery Management Councils, and in coordination with appropriate State and tribal governments, shall:
 - Within 1 year of date of E.O., identify at least two geographic areas containing locations suitable for commercial aquaculture.
 - Within 2 years of identifying each geographic area, complete a programmatic environmental impact statement (PEIS) for each to assess the impact of siting aquaculture facilities there.
 - Each of following 4 years, identify two more geographic areas and complete PEIS within 2 years.
- These geographic areas will be referred to as AOAs *once the PEIS is complete.*

Executive Order on Promoting American Seafood Competitiveness and Economic Growth

Year 1	Yr 2	Yr 3	Yr 4	Yr 5	Yr 6	Yr 7
I.D. 2 AOAs*	Complete PEIS* for each AOA					
	I.D. 2 AOAs		ete PEIS ch AOA			
		I.D. 2 AOAs		ete PEIS ch AOA		
					ete PEIS ch AOA	
				I.D. 2 Complete PEIS AOAs for each AOA		

*AOAs = Aquaculture Opportunity Areas
PEIS = Programmatic Environmental Impact Statements





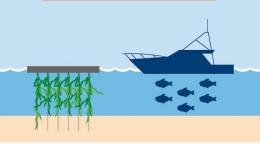
What is an Aquaculture Opportunity Area?

Aquaculture Opportunity Areas show high potential for commercial aquaculture. A science and community-based approach to identifying these areas helps minimize interference with other enterprises, account for current fishing patterns, and protect the ecosystem.

AOAs will expand economic opportunities in coastal and rural areas, and increase our nation's seafood security.



AOAs use the best available science to find appropriate spaces for sustainable aquaculture.



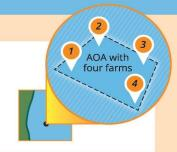
AOAs minimize interactions with other users, such as shipping, fishing, and the military.



Assessment and Use of AOAs

Stakeholder input is essential in the design and location of AOAs and NOAA expects these areas will be shaped through a public process that allows constituents to share their community and stewardship goals, as well as critical insights.

AOA size, exact location, and farm types will be determined through spatial analysis and public input to expand sustainable domestic seafood production while minimizing potential user conflicts. Farms will still need to go through the permitting process and environmental reviews.

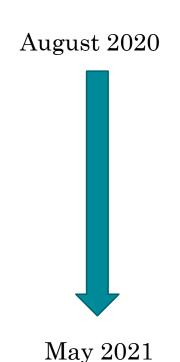




First Two Aquaculture Opportunity Areas under Executive Order on Seafood

- Federal waters off Southern California and in the Gulf of Mexico have been selected for science-based evaluation and development of the first two AOAs.
- These selections were based on the already available spatial analysis data and current industry interest in developing sustainable aquaculture operations in the region.

Aquaculture Opportunity Areas Year 1 Steps



What:

Announced Gulf of Mexico and Southern CA as first two regions to look for AOAs

NCCOS data collection for siting analysis

Continued outreach – introduce AOA concept

Public Notice: request input on siting in 2 initial areas AND national to begin thinking about where to focus for next 8

NCCOS draft "Aquaculture Opportunity Atlas"

Combine public input and results of Atlas to identify potential AOAs

Announce preliminary AOA alternatives to consider in more detail in PEIS



Public Process for AOAs

- Request for Information
 - May be used in NEPA PEIS process, e.g. to develop preliminary alternatives
 - Used to determine future AOA efforts
- Notice of Intent to prepare a PEIS
- Draft PEIS



NEPA: National Environmental Policy Act

PEIS: Programmatic Environmental Impact Statement



Aquaculture in AOAs

- After 3-year process to identify and complete PEIS for each AOA, proposals for operations in AOA
- Aquaculture not required to be in AOA
- The identification of AOAs would not prohibit other legal activities





Permitting Still Required for AOAs

- The federal and state permitting and authorization requirements are the same within AOAs as anywhere else.
 - Aquaculture operations proposed within an AOA would be required to comply with all applicable federal and state laws and regulations (e.g., Clean Water Act, Rivers and Harbors Act, Endangered Species Act [ESA], essential fish habitat under the Magnuson-Stevens Act, Marine Mammal Protection Act).
- Potential impacts to protected species and habitats will be considered at multiple points in the process.
- Coordination with permitting agencies throughout AOA process; include information in PEIS to help inform future permitting needs



Benefit of AOAs

- Identifying areas and completing a PEIS for each AOA will help maximize compatibility of AOAs with other ocean uses
- Background siting and environmental analysis already done; outside AOA applicant still needs that info







Key Takeaways & Common Questions

- The selection of federal waters of the Gulf and southern California **does not** mean the entire regions are AOAs.
- AOAs are about spatial analysis and environmental planning.
 They are not regulatory; NMFS is not permitting or authorizing aquaculture through AOAs.
- The federal and state permitting and authorization requirements are the same within AOAs as anywhere else.
- The identification of AOAs would not prohibit other legal activities from occurring within AOAs.
- AOAs are not related to any specific permit application.







Spatial Planning for Aquaculture Opportunity Areas

Marine Spatial Ecology Division
National Centers for Coastal Ocean Science
National Ocean Service
NOAA



The Ocean Service AquaPortfolio







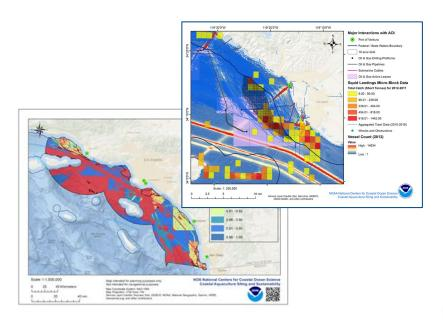


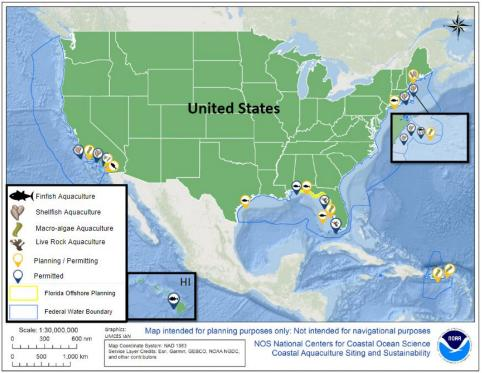




Planning/Siting Science

- Aquaculture Opportunity Areas
- State-designated aquaculture use areas
- Spatial planning for Ports/Harbors
- Dozens of projects around the U.S.







Coastal Manager Support

Our services inform our science and our science improves our services.

Types of support

Spatial planning
Environmental modeling
Environmental science advice
Engineering review



Customers - All federal and state agencies

















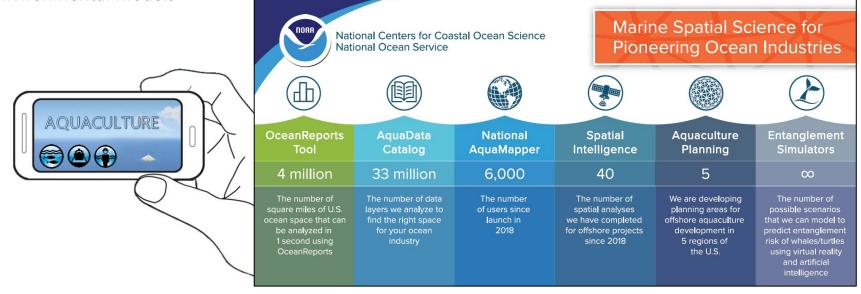



Tools and Technology

- AquaData Catalog
- OceanReports
- National AquaMapper
- Wave Exposure Model
- Entanglement Simulators

Environmental Models







Spatial Planning for Aquaculture Opportunity Areas

What are the planning requirements?





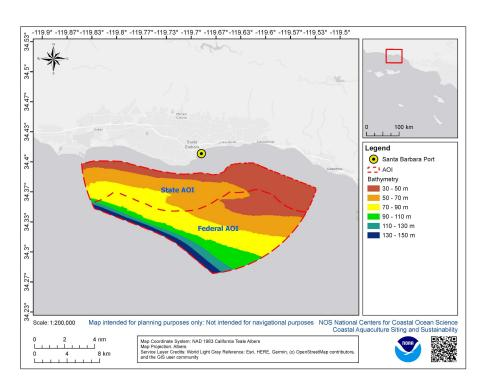


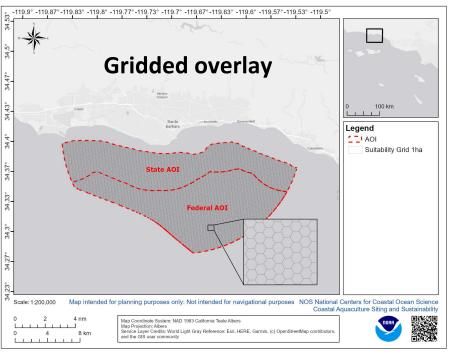
What are the boundaries?
Type of aquaculture?
Environmental requirements?
Maximum distance to shore/port?

Requirement				
Preferred port	Sante Barbara			
Federal/State waters	Federa or State Waters			
Selected culture species	Gia. t Kelp (Macrocystis pyrifera			
Farm Footprint Size	(33 acres (~54 ha)*			
Maximum distance from port	≤8 nm			
Gear depth requirements	≥ 30 and ≤ 150 m			
Seawater temperatu. e	< 20 °C			
Current Velocity	< 1.02 m/s			
Significant way, height	< 4 m			



Determine the Study Area









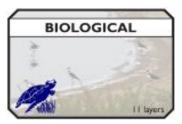
Compile geodatabase




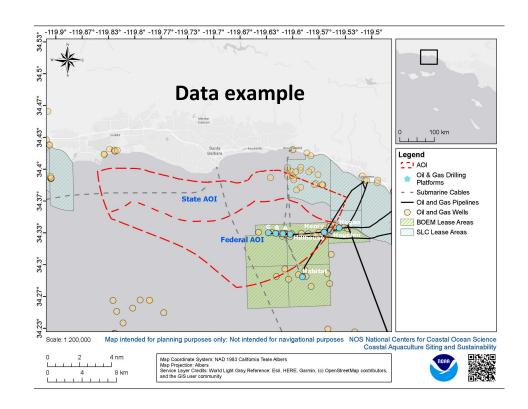








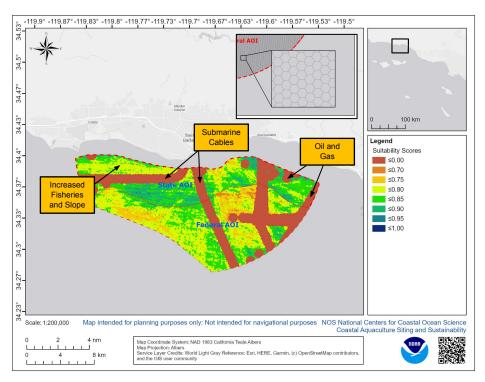




Build a suitability model

Data Layer	Score	
Danger and Restricted Zones	0.5	
Deep Sea Corals (200 m buffer)	0.5	
Habitat Area of Particular Concern	0.5	
Halibut Trawl Ground	0.5	
Hard Bottom Habitat	0	
Marine Protected Areas & Preserves	0.5	
Offshore Oil and Gas Leaves	0.5	
Oil and Gas Pipelines (500 m buffer)	0	
Oil and Cas Veils (500 m buffer)	0	
Shipwrecks & Obstructions (500 m buffer)	0	
Squid Landings by micro-block	0.5	
Submarine Cables (500 m buffer)	0	
Unexploded Ordnance FUDS**	0.5	
Wastewater Discharge (500 m buffer)	0	

A **suitability model** is a **model** that weights locations relative to each other based on given criteria. **Suitability models** aid in finding a favorable location for a new facility, road, or habitat for a species of bird.



Data scoring

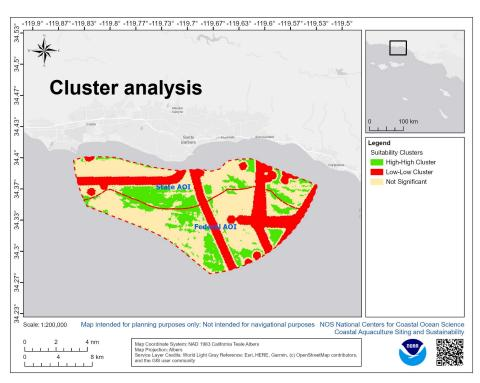
0 = not compatible

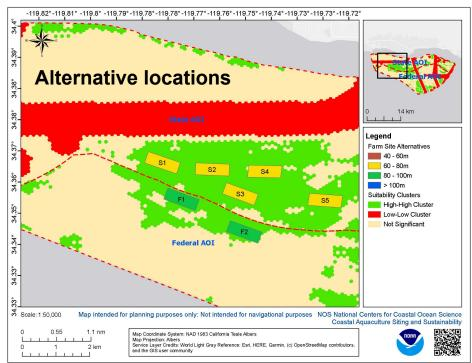
0.5 = may not compatible

1 = compatible



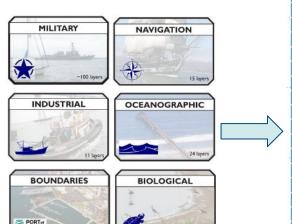
Locate alternatives








Characterize and rank alternative locations



	and the second second		and the same of	
Parameter	Location A	Location B	Location C	Location D
Area (Acres)	390	1630	2640	840
Mean Suitability Score	0.86	0.86	0.84	0.86
Mean Bathymetry	44	39	: 37	33
Mean Slope	0.30	0.43	0.71	0.47
Mean Sediment grain size	0.29	0.68	0.43	0.32
Wave Height hours	50	54	68	58
Temperature hours	3933	3924	3908	3904
Mean VMS Traffic (2009-2019)	23	24	17	12
AIS 2017 Other vessel transits per 1 ina	✓ ♦ 66 ₹		1.90	2.84
AIS 2017 Tug/Tow vessel transits p 1 ha	0.24	 	0.33	0.45
AIS 2017 Tanker vessel transits pe		0	_ 0	0
AIS 2017 Pleasure vessel transits per 1 ha	3.66	1.37	1.43	4.04
AIS 2017 Passenger vessel transits per 1 ha	1.03	5.50	3.66	0.57
AIS 2017 Cargo vessel transits per 1 ha	0	0	0	0
AIS 2017 Fishing vessel transits per 1 ha	0.43	1.21	2.38	0.50
Closest Port	Rye Harbor	Hampton Harbor	Newburyport	Newburyport
EPA Region	1	1	1	1
Coast Guard District	1	1	1	1
US Army Corps of Engineers District	New England	New England	New England	New England
Unexploded Ordnance	Yes	No	No	No



Develop the atlas



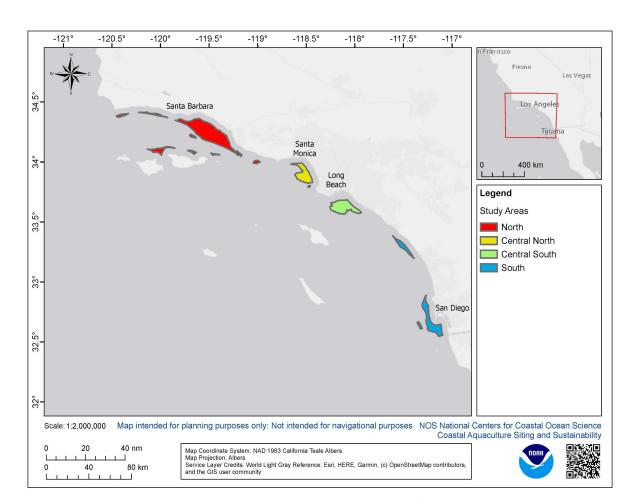




Study area criteria:

- USA Federal Waters (EEZ)
- Depth = 10 150 m
- Distance from shore = 25 nm maximum








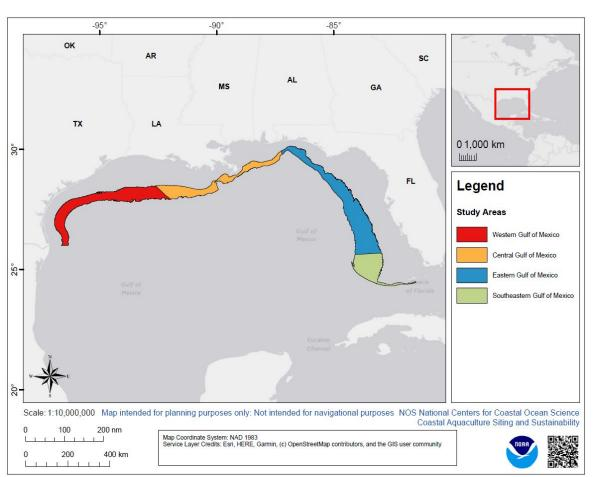
Gulf of Mexico

Study area criteria:

- USA Federal Waters (EEZ)
- Depth = 50 150 m
- Eco-regions (Wilkerson et al. 2009)



Publisher: Commission for Environmental Cooperation (Canada)

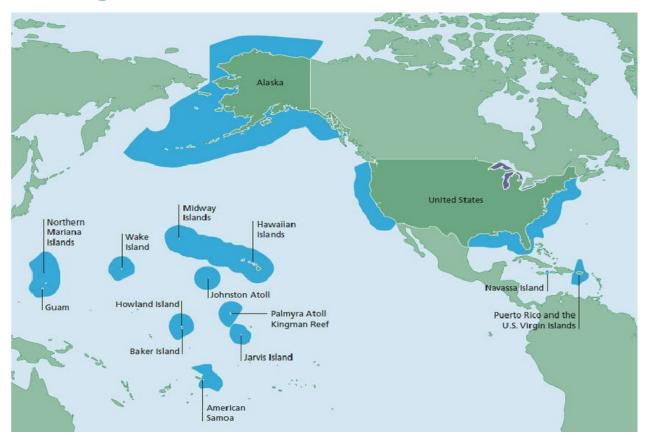


Request for Information

- Questions to inform the identification of the first two AOAs
 - Gulf of Mexico
 - Southern California
- Questions to inform locations for future AOAs, nationally
- RFI can be found at <u>regulations.gov</u> by searching for NOAA-NMFS-2020-0118



Regions for Future AOAs?





National: Future AOAs

- Are there specific locations within those regions that should be considered for future AOAs?
- What resource use conflicts should we consider as we identify future AOAs?
- Is there ongoing environmental, economic, or social science research that would assist in the identification and implementation of future AOAs?





National: Future AOAs

- Please provide information on siting requirements for aquaculture operations to inform spatial analysis for future AOAs:
 - Minimum and maximum depth needed to operate aquaculture farms.
 - Minimum and maximum current conditions that could impact farm operation.
 - Minimum and maximum wave climate that could impact farm operation.
 - Proximity to shore.
- If states express interest, should we also consider state waters as areas for future AOAs?



Gulf of Mexico and Southern California

- In the Gulf of Mexico, we are looking at areas that:
 - Are within the depth range of 50 to 150 meters.
 - Do not have a specified maximum distance from shore.
- In Southern California, we are looking at areas that:
 - Are within the depth range of 10 to 150 meters.
 - Are a maximum distance of 25 nautical miles from shore.

Are there types of aquaculture that these areas may or may not support, or are there other water depths and maximum distances from shore that should be considered, and why?



Gulf of Mexico and Southern California

- Are there specific locations or habitats within Federal waters of the Gulf of Mexico or Southern California
 - that should be considered for AOAs? Are there specific locations that should be avoided?
 - where the presence of aquaculture gear may overlap with areas utilized by protected species (e.g., large whales, sea turtles, dolphins, etc.)?
 - that should be avoided because of concerns about harmful algal blooms or impaired water quality?
- Is there ongoing environmental, economic, or social science research that would assist in the identification and implementation of AOAs in Federal waters of the Gulf of Mexico or Southern California?



Gulf of Mexico and Southern California

- Is there information that may be useful for AOA planning processes in Federal waters of the Gulf of Mexico and Southern California? This includes spatial data or GIS layers representing environmental and socioeconomic considerations, for:
 - Biophysical/oceanographic (wave climate, currents, bathymetry)
 - Natural resources (minerals, energy resources, fishes and aquatic organisms, protected species and habitats, coral reefs, biodiversity)
 - Social and cultural resources
 - Government boundaries
 - Industry (fishing, energy production, transportation, communication cables)
 - Military
 - Navigation



Public Comment Session

- Press *1 to join queue
- 2-minute limit per comment
- Warning slide when 15 seconds remain. Operator will mute you after 2 minutes
- To maximize time to gather comments NOAA will not respond to comments
- We are only accepting comments on the questions asked in the Request for Information on AOAs
- If there is time you can rejoin queue



What's Next?

- Public comment ends on December 22, 2020
- Provide written comments at:
 - regulations.gov
 - Search for NOAA-NMFS-2020-0118
 - Click the "Comment Now!" icon
 - Complete the required fields and enter or attach your comments



