

Coastal Virginia Offshore Wind Commercial (CVOW-C) Project Letter of Authorization

The Virginia Electric and Power Company, doing business as Dominion Energy Virginia (Dominion Energy), and those persons it authorizes or funds to conduct activities on its behalf in the specified geographical region (see **Specified Geographical Region** section and Figure 1 below), are authorized to take marine mammals incidental to construction of the Coastal Virginia Offshore Wind Commercial (CVOW–C) Project (hereafter known as the "CVOW-C Project" or the "Project"), located in state and Federal waters offshore Virginia, subject to the provisions of the Marine Mammal Protection Act (16 USC 1361 *et seq.*; MMPA) of 1972, as amended, and the applicable regulations (see 50 CFR §§ 217.290 - 217.299), provided they are in compliance with all terms, conditions, and requirements described herein.

Effective Dates

This Letter of Authorization (LOA) is effective for a period of five years, beginning on February 5, 2024 and expiring on February 4, 2029.

Specified Geographical Region

The specified geographical region is the Mid-Atlantic Bight, which includes, but is not limited to, the Bureau of Ocean Energy Management (BOEM) Lease Area Outer Continental Shelf (OCS)-A 0483 Commercial Lease of Submerged Lands for Renewable Energy Development, one export cable route, and a sea-to-shore transition point located at the State Military Reservation in Virginia Beach, Virginia (see Figure 1).

Specified Activities

The specified activities are vibratory and impact pile driving of wind turbine generator (WTG; monopile foundations) and offshore substation (OSS) foundations (pin piles for jacket foundations); vibratory pile driving (installation and subsequent removal) of cofferdams; impact pile driving (installation and subsequent removal) of goal posts; site characterization surveys using high-resolution geophysical (HRG) acoustic sources; vessel transit within the specified geographical region to transport crew, supplies, and materials; operation of WTGs; fishery and ecological monitoring surveys; placement of scour protection; and trenching, laying, and burial activities associated with the installation of the export cable from OSSs to shore-based converter stations and inter-array cables between turbines.

1. Permissible Methods of Taking

Dominion Energy may incidentally, but not intentionally, take marine mammals within the specified geographical region in the course of conducting the specified activities, provided Dominion Energy is in complete compliance with all terms, conditions, and requirements described herein.

- (a) Permissible methods of taking consist of:
 - (1) Level B harassment associated with the acoustic disturbance of marine mammals by impact and vibratory pile driving for WTG monopile and OSS jacket foundation installation, impact pile driving (installation and removal) of goal posts, vibratory pile driving (installation and removal) of temporary cofferdams, and HRG site characterization surveys; and
 - (2) Level A harassment associated with impact pile driving of WTG and OSS foundations.
- (b) Take by mortality or serious injury of any marine mammal species is not authorized.
- (c) The incidental taking of marine mammals by the specified activities described in paragraph (a) of this section is limited to the species and stocks found in Table 1.

2. Prohibitions

Except for the takings described under **Permissible Methods of Taking**, it is unlawful for any person to do any of the following in connection with the specified activities described herein:

- (a) Violate or fail to comply with the terms, conditions, and requirements of this LOA or the regulations;
- (b) Take any marine mammal not specified in Table 1;
- (c) Take any marine mammal in Table 1) in any manner other than specified in the Permissible Methods of Taking section or number greater than those specified in Table 1; and
- (d) Take any marine mammal in Table 1 after NMFS determines such takings results in more than a negligible impact on the species or stocks.

Pursuant to 16 USC § 1371(a)(5)(B), NMFS shall withdraw or suspend this authorization to take marine mammals, if, after notice and opportunity for public comment¹, it finds that:

¹ If NMFS determines an emergency exists that poses a significant risk to the well-being of a species or stock, the notice and comment requirement is waived (see 16 USC 1371(a)(5)(C)(i)).

- (1) The methods of taking or the mitigation, monitoring, or reporting measures are not being substantially complied with, or
- (2) The taking authorized in the regulations and this LOA is having, or may have, more than a negligible impact on an affected species or stock.

3. Mitigation Requirements

When conducting the specified activities in the specified geographic region, Dominion Energy must implement the following mitigation measures:

- (a) General conditions. Dominion Energy must comply with the following general measures:
 - A copy of any issued LOA must be in the possession of Dominion Energy and its designees, all vessel operators, visual protected species observers (PSOs), passive acoustic monitoring (PAM) operators, pile driver operators, and any other relevant designees operating under the authority of the issued LOA;
 - (2) Dominion Energy must conduct training for construction, survey, and vessel personnel and the marine mammal monitoring team (PSO and PAM operators) prior to the start of all in-water construction activities in order to explain responsibilities, communication procedures, marine mammal detection and identification, mitigation, monitoring, and reporting requirements, safety and operational procedures, and authorities of the marine mammal monitoring team(s). This training must be repeated for new personnel who join the work during the project. A description of the training program must be provided to NMFS at least 60 days prior to the initial training before in-water activities begin. Confirmation of all required training must be documented on a training course log sheet and reported to NMFS Office of Protected Resources prior to initiating project activities;
 - (3) Prior to and when conducting any in-water construction activities and vessel operations, Dominion Energy personnel and contractors (*e.g.*, vessel operators, PSOs) must use available sources of information on North Atlantic right whale presence in or near the Project Area including daily monitoring of the Right Whale Sightings Advisory System, and monitoring of U.S. Coast Guard VHF Channel 16 throughout the day to receive notification of any sightings and/or information associated with any Slow Zones (*i.e.*, Dynamic Management Areas (DMAs) and/or acoustically-triggered slow zones) to provide situational awareness for both vessel operators, PSO(s), and PAM operator(s). The marine mammal monitoring team must monitor these systems no less than every 4 hours;
 - (4) Any marine mammal observed by project personnel must be immediately communicated to any on-duty PSOs, PAM operator(s), and all vessel captains. Any large whale observation or acoustic detection by PSOs or PAM operators must be conveyed to all vessel captains;
 - (5) For North Atlantic right whales, any visual detection by a PSO or acoustic detection by PAM operators at any distance (where applicable for the specified

activities) must trigger a delay to the commencement of pile driving and HRG surveys;

- (6) In the event that a large whale is sighted or acoustically detected that cannot be confirmed as a non-North Atlantic right whale, it must be treated as if it were a North Atlantic right whale for purposes of mitigation;
- (7) Any PSO has the authority to call for a delay or shutdown of project activities. If a delay to commencing an activity is called for by a PSO, Dominion Energy must take the required mitigative action. If a shutdown of an activity is called for by a PSO, Dominion Energy must take the required mitigative action unless shutdown would result in imminent risk of injury or loss of life to an individual, pile refusal, or pile instability. Any disagreements between the Lead PSO and the activity operator or between the Lead PSO and another PSO regarding delays or shutdowns must only be discussed after the mitigative action has occurred;
- (8) Any marine mammals observed within a clearance or shutdown zone must be allowed to remain in the area (*i.e.*, must leave of their own volition) prior to commencing pile driving activities or HRG surveys;
- (9) If an individual from a species for which authorization has not been granted, or a species for which authorization has been granted but the authorized take number has been met, is observed entering or within the relevant clearance zone prior to beginning a specified activity, the activity must be delayed. If an activity is ongoing and individual from a species for which authorization has not been granted, or a species for which authorization has been granted but the authorized take number has been met, is observed entering or within the relevant shutdown zone, the activity must be shut down (*i.e.*, cease) immediately, unless shutdown would result in imminent risk of injury or loss of life to an individual, pile refusal, or pile instability. The activity must not commence or resume until the animal(s) has been confirmed to have left the clearance or shutdown zones and is on a path away from the applicable zone or after 15 minutes with no further sightings for small odontocetes and pinnipeds or 30 minutes with no further sightings for all other species;
- (10) For in-water construction heavy machinery activities (see Specified Activities section), if a marine mammal is on a path towards or comes within 10 meters (m; 32.8 feet (ft)) of equipment, Dominion Energy must cease operations until the marine mammal has moved more than 10 m on a path away from the activity to avoid direct interaction with equipment;
- (11) All vessels must be equipped with a properly installed, operational Automatic Identification System (AIS) device and Dominion Energy must report all Maritime Mobile Service Identify (MMSI) numbers to NMFS Office of Protected Resources;
- (12) By accepting the LOA, Dominion Energy consents to on-site observation and inspections by Federal agency personnel (including NOAA personnel) during

activities described in this subpart, for the purposes of evaluating the implementation and effectiveness of measures contained within the LOA and this subpart; and

- (13) It is prohibited to assault, harm, harass (including sexually harass), oppose, impede, intimidate, impair, or in any way influence or interfere with a PSO, PAM operator, or vessel crew member acting as an observer, or attempt the same. This prohibition includes, but is not limited to, any action that interferes with an observer's responsibilities, or that creates an intimidating, hostile, or offensive environment. Personnel may report any violations to the NMFS Office of Law Enforcement.
- (b) Vessel strike avoidance measures². Dominion Energy must comply with the following vessel strike avoidance measures while in the specific geographic region, unless an emergency situation presents a threat to the health, safety, life of a person, or when a vessel is actively engaged in emergency rescue or response duties, including vessel-in-distress or environmental crisis response, requires speeds in excess of 10 knots (kn) (11.5 miles per hour (mph)) to fulfill those responsibilities. An emergency is defined as a serious event that occurs without warning and requires immediate action to avert, control, or remedy harm. Speed over ground will be used to measure all vessel speeds:
 - (1) Prior to the start of the Project's activities involving vessels, all vessel personnel must receive a protected species training that covers, at a minimum, identification of marine mammals that have the potential to occur where vessels would be operating; detection and observation methods in both good weather conditions (*i.e.*, clear visibility, low winds, low sea states) and bad weather conditions (*i.e.*, fog, high winds, high sea states, with glare); sighting communication protocols; all vessel speed and approach limit mitigation requirements (*e.g.*, vessel strike avoidance measures); and information and resources available to the project personnel regarding the applicability of Federal laws and regulations for protected species. This training must be repeated for any new vessel personnel who join the Project. Confirmation of the vessel personnel's' training and understanding of the Incidental Take Authorization (ITA) requirements must be documented on a training course log sheet and reported to NMFS within 30 days of completion of training;
 - (2) All vessel operators, operating at any speed and regardless of their vessel's size, must slow down, stop their vessel, or alter course to avoid striking any marine mammal;
 - (3) All vessels, regardless of their size, operating at any speed must have a dedicated visual observer aboard and on duty at all times whose sole responsibility (*i.e.*, must not have duties other than observing) is to monitor for marine mammals within a 180° direction of the forward path of the vessel (90° port to 90°

 $^{^{2}}$ In the event that there is a conflict between the vessel strike measures in this LOA and other implementing vessel/marine mammal regulations (*e.g.*, 50 CFR 224.103, 50 CFR 224.105), Dominion Energy must follow the more protective measures.

starboard) located at an appropriate vantage point for ensuring vessels are maintaining appropriate separation distances. Visual observers must be equipped with alternative monitoring technology (*e.g.*, night vision devices, infrared cameras) for periods of low visibility (*e.g.*, darkness, rain, fog, *etc.*). The dedicated visual observer must receive prior training on protected species detection and identification, vessel strike minimization procedures, how and when to communicate with the vessel captain, and reporting requirements in this subpart. These visual observers may be third-party observers (*i.e.*, NMFS-approved PSOs; see section 4(a)) or trained crew members (see (b)(1) of this subsection);

- (4) At the onset of transiting and continuously thereafter, vessel operators must monitor the U.S. Coast Guard VHF Channel 16, over which North Atlantic right whale sightings are broadcasted. At the onset of transiting and at least once every 4 hours, vessel operators and/or trained crew member(s) must also monitor the project's Situational Awareness System (if applicable), WhaleAlert, and relevant NOAA information systems such as the Right Whale Sighting Advisory System (RWSAS) for the presence of North Atlantic right whales;
- (5) Any large whale sighting by any project-personnel, including any Dominion Energy staff, contractors, or vessel crew, must be immediately communicated to all project-associated vessel operators, PSOs, and PAM operators for situational awareness. Conversely, any large whale observation or detection via a sighting network (*e.g.*, Mysticetus or similar software) by PSOs or PAM operators must be conveyed to vessel operators and crew. An ongoing large whale sighting log sheet must be maintained on each vessel and retained for vessel operator(s) review each day prior to first day's transit for awareness of recent sightings;
- (6) All vessel operators must abide by existing applicable vessel speed regulations (*see* 50 CFR 224.105). Nothing in this subpart exempts vessels from any other applicable marine mammal speed or approach regulations. Vessels must not travel over 10 kn from November 1st through April 30th, annually, in the specified geographic region, and must transit at 10 kn or less within any active North Atlantic right whale Slow Zone (*i.e.*, Dynamic Management Areas (DMAs) or acoustically-triggered slow zone);
- (7) All vessel operators, regardless of their vessel's size, must immediately reduce vessel speed to 10 kn or less for at least 24 hours when a North Atlantic right whale is sighted at any distance by any project-related personnel or acoustically detected by any project-related PAM system. Each subsequent observation or acoustic detection in the Project area shall trigger an additional 24-hour period. If a North Atlantic right whale is reported by project personnel or via any of the monitoring systems (refer back to paragraph (b)(4) of this section) that vessel must operate at 10 kn (11.5 mph) or less for 24 hours following the reported detection;

- (8) All vessels, regardless of size, must immediately reduce speed to 10 kn or less when any large whale, mother/calf pairs, or large assemblages of cetaceans are observed within 500 m (0.31 mi) of an underway vessel;
- (9) If vessel(s) are traveling at speeds greater than 10 kn (*i.e.*, during periods where no other speed restrictions are enacted) in the transit corridor (see Figure 2), in addition to the required dedicated visual observer, Dominion Energy must monitor the transit corridor in real-time with PAM prior to and during transits. If a North Atlantic right whale is detected via visual observation or PAM detection within or approaching the transit corridor, all vessels in the transit corridor must travel at 10 kn or less for 24 hours following the detection. Each subsequent detection shall trigger a 24-hour reset. A slowdown in the transit corridor expires when there has been no further visual or acoustic detection in the transit corridor in the past 24 hours;
- (10) All vessels must maintain a minimum separation distance of 500 m from North Atlantic right whales. If underway, all vessels must steer a course away from any sighted North Atlantic right whale at 10 kn or less such that the 500-m minimum separation distance requirement is not violated. If a North Atlantic right whale is sighted within 500 m of an underway vessel, that vessel operator must turn away from the whale(s), reduce speed, and shift the engine to neutral. Engines must not be engaged until the whale has moved outside of the vessel's path and beyond 500 m. If a whale is observed but cannot be confirmed as a species other than a North Atlantic right whale, the vessel operator must assume that it is a North Atlantic right whale and take the vessel strike avoidance measures described in this paragraph (b)(7) of this section;
- (11) All vessels must maintain a minimum separation distance of 100 m (328 ft) from sperm whales and non-North Atlantic right whale baleen whales. If one of these species is sighted within 100 m of a transiting vessel, the vessel must shift the engine(s) to neutral. Engines must not be engaged until the whale has moved outside of the vessel's path and beyond 100 m;
- (12) All vessels must maintain a minimum separation distance of 50 m (164 ft) from all delphinoid cetaceans and pinnipeds with an exception made for those that approach the vessel (*i.e.*, bow-riding dolphins). If a delphinid cetacean or pinniped is sighted within 50 m of a transiting vessel, the vessel must shift the engine to neutral, with an exception made for those that approach the vessel (*e.g.*, bow-riding dolphins). Engines must not be engaged until the animal(s) has moved outside of the vessel's path and beyond 50 m;
- (13) When a marine mammal(s) is sighted while the vessel(s) is transiting, the vessel must take action as necessary to avoid violating the relevant separation distances (*e.g.*, attempt to remain parallel to the animal's course, slow down, and avoid abrupt changes in direction until the animal has left the area). This measure does not apply to any vessel towing gear or any situation where respecting the relevant separation distance would be unsafe (*i.e.*, any situation where the vessel is navigationally constrained);

- (14) All vessels underway must not divert or alter course to approach any marine mammal;
- (15) Vessel operators must check, daily, for information regarding the establishment of mandatory or voluntary vessel strike avoidance areas (*i.e.*, DMAs, Seasonal Management Areas, Slow Zones) and any information regarding North Atlantic right whale sighting locations; and
- (16) Dominion Energy must submit a North Atlantic Right Whale Vessel Strike Avoidance Plan to NMFS Office of Protected Resources for review and approval at least 180 days prior to the planned start of vessel activity. The plan must provide details on the vessel-based observer and PAM protocols for transiting vessels in the vessel transit corridor. If a plan is not submitted and approved by NMFS prior to vessel operations, all project vessels must travel at speeds of 10 kn (11.5 mph) or less. Dominion Energy must comply with any approved North Atlantic Right Whale Vessel Strike Avoidance Plan.
- (c) *WTG and OSS foundation installation*. The following requirements apply to pile driving activities associated with the installation of WTG and OSS foundations:
 - (1) Vibratory and impact pile driving of foundation piles must not occur November 1st through April 30th, annually;
 - (2) Monopiles must be no larger than 9.5-m in diameter, representing the larger end of the tapered 9.5/7.5-m monopile design. Pin piles must be no larger than 2.8-m in diameter. During all monopile and pin pile installation, the minimum amount of hammer energy necessary to effectively and safely install and maintain the integrity of the piles must be used. Hammer energies must not exceed 4,000 kilojoules (kJ) for monopile installations and 3,000 kJ for pin pile installation. No more than two monopile foundation or two pin piles for jacket foundations may be installed per day;
 - (3) Dominion Energy may initiate foundation pile driving (*i.e.*, vibratory and impact) only from May 1st through October 31st, annually, in accordance with the NMFS-approved Pile Driving Plan;
 - (4) Dominion Energy must only perform foundation pile driving during daylight hours, defined as no later than 1.5 hours prior to civil sunset and no earlier than 1 hour after civil sunrise, and may only continue into darkness if stopping operations represents a risk to human health, safety, and/or pile stability and an Alternative Monitoring Plan has been approved by NMFS. No new pile driving may begin when pile driving continues into darkness;
 - (5) Dominion Energy will utilize a soft-start protocol for all monopile and jacket foundation impact pile driving by performing no more than 6 strikes per 1 minute using hammer energies not to exceed 20 percent. In total, the soft start procedure for each foundation pile will be no less than 20 minutes. No soft-start for vibratory pile driving is necessary;

- (6) Soft-start must occur at the beginning of impact driving and at any time following a cessation of impact pile driving of 30 minutes or longer;
- (7) Dominion Energy must establish clearance and shutdown zones, which must be measured using the radial distance around the pile being driven. Clearance monitoring must begin 60 minutes immediately prior to initiation of pile driving. If a marine mammal is detected within or about to enter the applicable clearance zones 30 minutes prior to the beginning of pile driving (including soft start if impact pile driving) or during pile driving, pile driving must be delayed or shutdown until the animal has been visually observed exiting the clearance zone or until a specific time period has elapsed with no further sightings. The specific time periods are 15 minutes for small odontocetes and pinnipeds, and 30 minutes for all other species;
- (8) For North Atlantic right whales, any visual observation or acoustic detection must trigger a delay to the commencement of pile driving. The clearance zone may only be declared clear if no North Atlantic right whale acoustic or visual detections have occurred within the clearance zone during the 60-minute monitoring period;
- (9) Dominion Energy must deploy at least two functional noise abatement systems that reduce noise levels to the modeled harassment isopleths, assuming 10-dB attenuation, during all foundation pile driving:
 - (i) At least a double bubble curtain must be used;
 - (ii) Any bubble curtain(s) must distribute air bubbles using an air flow rate of at least $0.5 \text{ m}^3/(\text{minute*m})$. The bubble curtain(s) must surround 100 percent of the piling perimeter throughout the full depth of the water column. In the unforeseen event of a single compressor malfunction, the offshore personnel operating the bubble curtain(s) must adjust the air supply and operating pressure such that the maximum possible sound attenuation performance of the bubble curtain(s) is achieved;
 - (iii) The lowest bubble ring must be in contact with the seafloor for the full circumference of the ring, and the weights attached to the bottom ring must ensure 100-percent seafloor contact;
 - (iv) No parts of the ring or other objects may prevent full seafloor contact with a bubble curtain ring;
 - (v) Construction contractors must train personnel in the proper balancing of airflow to the bubble curtain ring. Dominion Energy must provide NMFS Office of Protected Resources with a bubble curtain performance test and maintenance report to review within 72 hours after each pile using a bubble curtain is installed. Additionally, a full maintenance check (*e.g.*, manually clearing holes) must occur prior to each pile being installed;

- (vi) Corrections to the bubble ring(s) to meet the performance standards in this paragraph (c)(9) must occur prior to pile driving of foundation piles
- (vii) For any noise mitigation device in addition to the bubble curtain, Dominion Energy must inspect and carry out appropriate maintenance on the system and ensure the system is functioning properly prior to every pile driving event.
- (10) Dominion Energy must utilize NMFS-approved PAM systems, as described in paragraph (c)(17) of this section. The PAM system components (*i.e.*, acoustic buoys) must not be placed closer than 1 km (0.6 mi) to the pile being driven so that the activities do not mask the PAM system. Dominion Energy must demonstrate and prove the detection range of the system they plan to deploy while considering potential masking from concurrent pile-driving and vessel noise. The PAM system must be able to detect a vocalization of North Atlantic right whales up to 10 km (6.2 mi);
- (11) Dominion Energy must utilize PSO(s) and PAM operator(s), as described in section 4(c). At least three on-duty PSOs must be on the pile driving platform. Additionally, two dedicated-PSO vessels must be used at least 60 minutes before, during, and 30 minutes after all pile driving, and each dedicated-PSO vessel must have at least three PSOs on duty during these time periods. Dominion Energy may request NMFS approval to use alternative technology in lieu of one or two of the dedicated PSO vessels that provide similar marine mammal detection capabilities.
- (12) If a marine mammal is detected (visually or acoustically) entering or within the respective shutdown zone after pile driving has begun, the PSO must call for a shutdown of pile driving and Dominion Energy must stop pile driving immediately, unless shutdown is not practicable due to imminent risk of injury or loss of life to an individual or risk of damage to a vessel that creates risk of injury or loss of life for individuals, or the lead engineer determines there is risk of pile refusal or pile instability. If pile driving is not shutdown due to one of these situations, Dominion Energy must reduce hammer energy to the lowest level practicable and the reason(s) for not shutting down must be documented and reported to NMFS Office of Protected Resources within the applicable monitoring reports (*e.g.*, weekly, monthly) (see section 4(g));
- (13) A visual observation at any distance from a PSO or acoustic detection of a North Atlantic right whale triggers shutdown requirements under paragraph (c)(12) of this section. If pile driving has been shut down due to the presence of a North Atlantic right whale, pile driving may not restart until the North Atlantic right whale has neither been visually or acoustically detected for 30 minutes;
- (14) If pile driving has been shut down due to the presence of a marine mammal other than a North Atlantic right whale, pile driving must not restart until either the marine mammal(s) has voluntarily left the specific clearance zones and has been visually or acoustically confirmed beyond that clearance zone, or, when specific time periods have elapsed with no further sightings or acoustic detections have

occurred. The specific time periods are 15 minutes for small odontocetes and pinnipeds, and 30 minutes for all other marine mammal species. In cases where these criteria are not met, pile driving may restart only if necessary to maintain pile stability at which time Dominion Energy must use the lowest hammer energy practicable to maintain stability;

- (15) Dominion Energy must conduct sound field verification (SFV) measurements during pile driving activities associated with the installation of, at minimum, the first three monopile foundations and for all three OSS foundations (for all 12 pin piles installed). SFV measurements must continue until at least three consecutive piles demonstrate noise levels are at or below those modeled, assuming 10 decibels (dB) of attenuation. Subsequent SFV measurements are also required should larger piles be installed or if additional monopiles are driven that may produce louder sound fields than those previously measured (*e.g.*, higher hammer energy, greater number of strikes, *etc.*). SFV measurements must be conducted as follows:
 - SFV must be conducted in accordance with ISO 18406 standards "Underwater acoustics — Measurement of radiated underwater sound from percussive pile driving" (International Organization for Standardization, 2017);
 - (ii) Measurements must be made at a minimum of four distances from the pile(s) being driven, along a single transect, in the direction of lowest transmission loss (*i.e.*, projected lowest transmission loss coefficient), including, but not limited to, 750 m (2,460 ft) and three additional ranges, including, at least, the modeled Level B harassment isopleth assuming 10 dB attenuation. At least one additional measurement at an azimuth 90 degrees from the array at 750 m must be made. At each location, there must be a near bottom and mid-water column hydrophone;
 - (iii) The recordings must be continuous throughout the duration of all pile driving of each foundation;
 - (iv) The SFV measurement systems must have a sensitivity appropriate for the expected sound levels from pile driving received at the nominal ranges throughout the installation of the pile. The frequency range of SFV measurement systems must cover the range of at least 20 hertz (Hz) to 20 kilohertz (kHz). The SFV measurement systems must be designed to have omnidirectional sensitivity so that the broadband received level of all pile driving exceeds the system noise floor by at least 10 dB. The dynamic range of the SFV measurement system must be sufficient such that at each location, and the signals avoid poor signal-to-noise ratios for low amplitude signals and avoid clipping, nonlinearity, and saturation for high amplitude signals;
 - (v) All hydrophones used in SFV measurements systems are required to have undergone a full system, traceable laboratory calibration conforming to

International Electrotechnical Commission (IEC) 60565, or an equivalent standard procedure, from a factory or accredited source to ensure the hydrophone receives accurate sound levels, at a date not to exceed 2 years before deployment. Additional *in-situ* calibration checks using a pistonphone are required to be performed before and after each hydrophone deployment. If the measurement system employs filters via hardware or software (*e.g.*, high-pass, low-pass, *etc.*), which is not already accounted for by the calibration, the filter performance (*i.e.*, the filter's frequency response) must be known, reported, and the data corrected before analysis.

- (vi) Dominion Energy must be prepared with additional equipment (hydrophones, recording devices, hydrophone calibrators, cables, batteries, *etc.*), which exceeds the amount of equipment necessary to perform the measurements, such that technical issues can be mitigated before measurement;
- (vii) Dominion Energy must submit interim reports within 48 hours after each foundation is measured (see section 4(g) for interim and final reporting requirements);
- (viii) Dominion Energy must not exceed modeled distances to NMFS marine mammal Level A harassment and Level B harassment thresholds, assuming 10-dB attenuation, for foundation installation. If any of the interim SFV measurement reports submitted indicate the modeled distances to NMFS marine mammal Level A harassment and Level B harassment thresholds assuming 10-dB attenuation, then Dominion Energy must implement additional, modified, and/or alternative noise attenuation measures or operational changes that present a reasonable likelihood of reducing sound levels to the modeled distances on all subsequent foundations. Dominion Energy must also increase clearance and shutdown zone sizes to those identified by NMFS until SFV measurements on at least three additional foundations demonstrate acoustic distances to harassment thresholds meet or are less than those modeled assuming 10dB of attenuation. In this situation, Dominion Energy would be required to provide a proposed monitoring plan for expanded zones (per the Biological Opinion) that would detail the proposed expanded zones and any additional monitoring and mitigation that would be implemented. If the harassment zones are expanded beyond an additional 1,500 m (0.93 mi), additional PSOs must be deployed on additional platforms, with each observer responsible for maintaining watch in no more than 180 degrees and of an area with a radius no greater than 1,500 m.
 - (ix) Dominion Energy must optimize the sound attenuation systems (*e.g.*, ensure hose maintenance, pressure testing, *etc.*) to, at least, meet noise levels modeled, assuming 10-dB attenuation, within three piles or else foundation installation activities must cease until NMFS and Dominion

Energy can evaluate the situation and ensure future piles must not exceed noise levels modeled assuming 10-dB attenuation;

- (x) If, after additional measurements conducted pursuant to requirements of paragraph (15)(vii) of this section, acoustic measurements indicate that ranges to isopleths corresponding to the Level A harassment and Level B harassment thresholds are less than the ranges predicted by modeling (assuming 10-dB attenuation), Dominion Energy may request to NMFS Office of Protected Resources a modification of the clearance and shutdown zones. For NMFS Office of Protected Resources to consider a modification request for reduced zone sizes, Dominion Energy must have conducted SFV measurements on an additional three WTG monopile foundations and ensure that subsequent foundations would be installed under conditions that are predicted to produce smaller harassment zones than those modeled assuming 10-dB of attenuation;
- (xi) Dominion Energy must conduct SFV measurements upon commencement of turbine operations to estimate turbine operational source levels and transmission loss rates, in accordance with a NMFS-approved Foundation Installation Pile Driving SFV Plan. SFV must be conducted in the same manner as previously described in paragraph (c)(15) of this section, with appropriate adjustments to measurement distances, number of hydrophones, and hydrophone sensitivities being made, as necessary; and
- Dominion Energy must submit a SFV Plan to NMFS Office of Protected (xii) Resources for review and approval at least 180 days prior to planned start of foundation installation activities and abide by the Plan if approved. At minimum, the SFV Plan must describe how Dominion Energy would ensure that the first three monopile foundation installation sites selected for SFV measurements are representative of the rest of the monopile installation sites such that future pile installation events are anticipated to produce similar sound levels to those piles measured. In the case that these sites/scenarios are not determined to be representative of all other pile installation sites, Dominion Energy must include information in the SFV Plan on how additional sites/scenarios would be selected for SFV measurements. This SFV Plan must also describe approaches that Dominion Energy could take to adjust noise attenuation systems or add systems in the case that any SFV measurements obtained demonstrate that noise levels are above those modeled (assuming 10 dB of attenuation). Furthermore, the SFV Plan must also include how operational noise would be monitored. Operational parameters (e.g., direct drive information, turbine rotation rate) as well as sea state conditions and information on nearby anthropogenic activities (e.g., vessels transiting or operating in the area) must be reported. Additionally, the SFV Plan must also include methodology for collecting, analyzing, and preparing SFV measurement data for submission to NMFS Office of Protected Resources and describe how the effectiveness of the sound attenuation methodology would be

evaluated based on the results. SFV for pile driving may not occur until NMFS approves the SFV Plan for this activity.

- (16) Dominion Energy must submit a Foundation Installation Pile Driving Marine Mammal Monitoring Plan to NMFS Office of Protected Resources for review and approval at least 180 days prior to planned start of foundation pile driving and abide by the Plan if approved. Dominion Energy must obtain both NMFS Office of Protected Resources and NMFS Greater Atlantic Regional Fisheries Office Protected Resources Division's concurrence with this Plan prior to the start of any pile driving. The Plan must include, at a minimum: the final pile driving project design (*e.g.*, number and type of piles, hammer type, noise abatement systems, anticipated start date, *etc.*) and a description of all monitoring equipment and PAM operator and PSO protocols (including number and location of PSOs and PAM operators) for all foundation pile driving. No foundation pile installation can occur without NMFS' approval of the Plan; and
- (17) Dominion Energy must submit a Passive Acoustic Monitoring Plan (PAM Plan) to NMFS Office of Protected Resources for review and approval at least 180 days prior to the planned start of foundation installation activities and abide by the Plan if approved. The PAM Plan must include a description of all proposed PAM equipment, address how the proposed passive acoustic monitoring must follow standardized measurement, processing methods, reporting metrics, and metadata standards for offshore wind. The Plan must describe all proposed PAM equipment, procedures, and protocols including proof that vocalizing North Atlantic right whales will be detected within the clearance and shutdown zones. No pile installation can occur if Dominion Energy's PAM Plan does not receive approval from NMFS Office of Protected Resources and NMFS Greater Atlantic Regional Fisheries Office Protected Resources Division.
- (d) *Cofferdam and goal post installation and removal*. The following requirements apply to the installation and removal of cofferdams and goal posts at the cable landfall construction sites:
 - (1) Installation and removal of cofferdams and goal posts must not occur during nighttime hours (defined as the hours between 1.5 hours prior to civil sunset and 1 hour after civil sunrise);
 - (2) Dominion Energy must establish and implement clearance zones for the installation and removal of cofferdams and goal posts using visual monitoring. These zones must be measured using the radial distance from the cofferdam and goal post being installed and/or removed;
 - (3) Dominion Energy must utilize PSO(s), as described in section 4(d). At least two on-duty PSOs must monitor for marine mammals at least 30 minutes before, during, and 30 minutes after vibratory and impact pile driving associated with cofferdam and casing pipe installation, respectively;

- (4) If a marine mammal(s) is observed entering or is observed within the clearance zones, before vibratory or impact pile driving has begun, the activity must not commence until the animal(s) has exited the zone or a specific amount of time has elapsed since the last sighting. The specific time periods are 15 minutes for small odontocetes and pinnipeds and 30 minutes for all other marine mammal species;
- (5) If a marine mammal is observed entering or within the respective shutdown zone after vibratory or impact pile driving has begun, the PSO must call for a shutdown of pile driving. Dominion Energy must stop pile driving immediately unless shutdown is not practicable due to imminent risk of injury or loss of life to an individual or if there is a risk of damage to the vessel that would create a risk of injury or loss of life for individuals or if the lead engineer determines there is refusal or instability. In any of these situations, Dominion Energy must document the reason(s) for not shutting down and report the information to NMFS Office of Protected Resources in the annual report (as described in section 4(g)). In cases where shutdown is not feasible, pile driving may restart only if necessary to maintain pile stability at which time Dominion Energy must use the lowest hammer energy practicable to maintain stability;
- (6) Pile driving must not restart until either the marine mammal(s) has voluntarily left the specific clearance zones and has been visually or acoustically confirmed beyond that clearance zone, or, when specific time periods have elapsed with no further sightings or acoustic detections have occurred. The specific time periods are 15 minutes for small odontocetes and pinnipeds and 30 minutes for all other marine mammal species; and
- (7) Dominion Energy must employ a soft-start for all impact pile driving of goal posts. Soft start requires contractors to provide an initial set of three strikes at reduced energy, followed by a 30-second waiting period, then two subsequent reduced-energy strike sets.
- (e) *HRG surveys*. The following requirements apply to HRG surveys operating sub-bottom profilers (SBPs) (*i.e.*, boomers, sparkers, and Compressed High Intensity Radiated Pulse (CHIRPS)):
 - (1) Dominion Energy must establish and implement clearance and shutdown zones for HRG surveys using visual monitoring, as described in paragraph (c) of this section;
 - (2) Dominion Energy must utilize PSO(s), as described in section 4(e);
 - (3) Dominion Energy must abide by the relevant Project Design Criteria (PDCs 4, 5, and 7) of the programmatic consultation completed by NMFS' Greater Atlantic Regional Fisheries Office on June 29, 2021 (revised September 2021), pursuant to section 7 of the Endangered Species Act (ESA). To the extent that any relevant Best Management Practices (BMPs) described in these PDCs are more stringent than the requirements herein, those BMPs supersede these requirements;

- (4) SBPs (hereinafter referred to as "acoustic sources") must be deactivated when not acquiring data or preparing to acquire data, except as necessary for testing. Acoustic sources must be used at the lowest practicable source level to meet the survey objective, when in use, and must be turned off when they are not necessary for the survey;
- (5) Prior to starting the survey and after receiving confirmation from the PSOs that the clearance zone is clear of any marine mammals, Dominion Energy is required to ramp-up acoustic sources to half power for 5 minutes prior to commencing full power, unless the equipment operates on a binary on/off switch (in which case ramp-up is not required). Dominion Energy must also ensure visual clearance zones are fully visible (*e.g.*, not obscured by darkness, rain, fog, *etc.*) and clear of marine mammals, as determined by the Lead PSO, for at least 30 minutes immediately prior to the initiation of survey activities using acoustic sources;
- (6) Ramp-up and activation must be delayed if a marine mammal(s) enters its respective shutdown zone. Ramp-up and activation may only be reinitiated if the animal(s) has been observed exiting its respective shutdown zone or until 15 minutes for small odontocetes and pinnipeds, and 30 minutes for all other species, has elapsed with no further sightings;
- (7) Prior to a ramp-up procedure starting or activating acoustic sources, the acoustic source operator (operator) must notify a designated PSO of the planned start of ramp-up as agreed upon with the Lead PSO. The notification time should not be less than 60 minutes prior to the planned ramp-up or activation in order to allow the PSOs time to monitor the clearance zone(s) for 30 minutes prior to the initiation of ramp-up or activation (pre-start clearance). During this 30-minute pre-start clearance period, the entire applicable clearance zones must be visible, except as indicated in paragraph (f)(12) of this section;
- (8) Ramp-ups must be scheduled so as to minimize the time spent with the source activated;
- (9) A PSO conducting pre-start clearance observations must be notified again immediately prior to reinitiating ramp-up procedures and the operator must receive confirmation from the PSO to proceed;
- (10) Dominion Energy must implement a 30-minute clearance period of the clearance zones immediately prior to the commencing of the survey or when there is more than a 30-minute break in survey activities or PSO monitoring. A clearance period is a period when no marine mammals are detected in the relevant zone;
- (11) If a marine mammal is observed within a clearance zone during the clearance period, ramp-up or acoustic surveys may not begin until the animal(s) has been observed voluntarily exiting its respective clearance zone or until a specific time period has elapsed with no further sighting. The specific time period is 15 minutes for small odontocetes and pinnipeds, and 30 minutes for all other species;

- (12) In any case when the clearance process has begun in conditions with good visibility, including via the use of night vision equipment (infrared (IR)/thermal camera), and the Lead PSO has determined that the clearance zones are clear of marine mammals, survey operations may commence (*i.e.*, no delay is required) despite periods of inclement weather and/or loss of daylight. Ramp-up may occur at times of poor visibility, including nighttime, if appropriate visual monitoring has occurred with no detections of marine mammals in the 30 minutes prior to beginning ramp-up;
- (13) Once the survey has commenced, Dominion Energy must shut down acoustic sources if a marine mammal enters a respective shutdown zone, except in cases when the shutdown zones become obscured for brief periods due to inclement weather, survey operations may continue (*i.e.*, no shutdown is required) so long as no marine mammals have been detected. The shutdown requirement does not apply to small delphinids of the following genera: *Delphinus, Stenella, Lagenorhynchus,* and *Tursiops*. If there is uncertainty regarding the identification of a marine mammal species (*i.e.*, whether the observed marine mammal belongs to one of the delphinid genera for which shutdown is waived), the PSOs must use their best professional judgment in making the decision to call for a shutdown. Shutdown is required if a delphinid that belongs to a genus other than those specified in this paragraph (f)(13) of this section is detected in the shutdown zone;
- (14) If an acoustic source has been shut down due to the presence of a marine mammal, the use of an acoustic source may not commence or resume until the animal(s) has been confirmed to have left the Level B harassment zone or until a full 15 minutes (for small odontocetes and seals) or 30 minutes (for all other marine mammals) have elapsed with no further sighting;
- (15) Dominion Energy must immediately shut down any acoustic source if a marine mammal is sighted entering or within its respective shutdown zones. If there is uncertainty regarding the identification of a marine mammal species (*i.e.*, whether the observed marine mammal belongs to one of the delphinid genera for which shutdown is waived), the PSOs must use their best professional judgment in making the decision to call for a shutdown. Shutdown is required if a delphinid that belongs to a genus other than those specified in paragraph (f)(13) of this section is detected in the shutdown zone; and
- (16) If an acoustic source is shut down for a period longer than 30 minutes, all clearance and ramp-up procedures must be initiated. If an acoustic source is shut down for reasons other than mitigation (*e.g.*, mechanical difficulty) for less than 30 minutes, acoustic sources may be activated again without ramp-up only if PSOs have maintained constant observation and no additional detections of any marine mammal occurred within the respective shutdown zones.
- (f) *Fisheries monitoring surveys*. The following requirements apply to fishery monitoring surveys using trap and/or pot gear:

- (1) Survey gear must be deployed as soon as possible once the vessel arrives on station. Gear must not be deployed if there is a risk of interaction with marine mammals. Gear may be deployed after 15 minutes of no marine mammal sightings within 1 nautical mile (nmi; 1,852 m) of the sampling station;
- (2) Dominion Energy and/or its cooperating institutions, contracted vessels, or commercially hired captains must implement the following "move-on" rule: If marine mammals are sighted within 1 nautical mile (nmi (1.2 mi)) of the planned location and 15 minutes before gear deployment, then Dominion Energy and/or its cooperating institutions, contracted vessels, or commercially hired captains, as appropriate, must move the vessel away from the marine mammal to a different section of the sampling area. If, after moving on, marine mammals are still visible from the vessel, Dominion Energy and its cooperating institutions, contracted vessels, or commercially hired captains must move again or skip the station;
- (3) If a marine mammal is at risk of interacting with deployed gear, all gear must be immediately removed from the water. If marine mammals are sighted before the gear is fully removed from the water, the vessel must slow its speed and maneuver the vessel away from the animals to minimize potential interactions with the observed animal;
- (4) Unless using ropeless gear, Dominion Energy must maintain visual marine mammal monitoring effort during the entire period of time that gear is in the water (*i.e.*, throughout gear deployment, fishing, and retrieval);
- (5) All fisheries monitoring gear must be fully cleaned and repaired (if damaged) before each use/deployment;
- (6) Dominion Energy's fixed gear must comply with the Atlantic Large Whale Take Reduction Plan regulations at 50 CFR § 229.32 during fisheries monitoring surveys;
- (7) Trawl tows must be limited to a maximum of a 20-minute trawl time at 3.0 kn (3.5 mph);
- (8) All gear must be emptied as close to the deck/sorting area and as quickly as possible after retrieval;
- (9) All fishery survey-related lines must include the breaking strength of all lines being less than 1,700 pounds (lbs; 771 kilograms (kg)). This may be accomplished by using whole buoy line that has a breaking strength of 1,700 lbs; or buoy line with weak inserts that result in line having an overall breaking strength of 1,700 lbs;
- (10) During any survey that uses vertical lines, buoy lines must be weighted and must not float at the surface of the water and all groundlines must consist of sinking lines. All groundlines must be composed entirely of sinking lines. Buoy lines must utilize weak links. Weak links must break cleanly leaving behind the bitter end of the line. The bitter end of the line must be free of any knots when the weak

link breaks. Splices are not considered to be knots. The attachment of buoys, toggles, or other floatation devices to groundlines is prohibited;

- (11) All in-water survey gear, including buoys, must be properly labeled with the scientific permit number or identification as Dominion Energy's research gear. All labels and markings on the gear, buoys, and buoy lines must also be compliant with the applicable regulations, and all buoy markings must comply with instructions received by the NOAA Greater Atlantic Regional Fisheries Office Protected Resources Division;
- (12) All survey gear must be removed from the water whenever not in active survey use (*i.e.*, no wet storage); and
- (13) All reasonable efforts, that do not compromise human safety, must be undertaken to recover gear.

4. Monitoring and Reporting Requirements

When conducting the specified activities in the specified geographic region, Dominion Energy must implement the following monitoring and reporting measures:

- (a) *Protected species observer (PSO) and passive acoustic monitoring (PAM) operator qualifications.* Dominion Energy must implement the following measures applicable to PSOs and PAM operators:
 - (1) Dominion Energy must use independent, NMFS-approved PSOs and PAM operators, meaning that the PSOs and PAM operators must be employed by a third-party observer provider, must have no tasks other than to conduct observational effort, collect data, and communicate with and instruct relevant crew with regard to the presence of protected species and mitigation requirements;
 - (2) All PSOs and PAM operators must have successfully attained a bachelor's degree from an accredited college or university with a major in one of the natural sciences, a minimum of 30 semester hours or equivalent in the biological sciences, and at least one undergraduate course in math or statistics. The educational requirements may be waived if the PSO or PAM operator has acquired the relevant skills through a suitable amount of alternate experience. Requests for such a waiver must be submitted to NMFS Office of Protected Resources and must include written justification containing alternative experience. Alternate experience that may be considered includes, but is not limited to: previous work experience conducting academic, commercial, or government-sponsored marine mammal visual and/or acoustic surveys; or previous work experience as a PSO/PAM operator. All PSOs and PAM operators should demonstrate good standing and consistently good performance of all assigned duties;

- (3) PSOs must have visual acuity in both eyes (with correction of vision being permissible) sufficient enough to discern moving targets on the water's surface with the ability to estimate the target size and distance (binocular use is allowable); ability to conduct field observations and collect data according to the assigned protocols; sufficient training, orientation, or experience with the construction operation to provide for personal safety during observations; writing skills sufficient to document observations, including but not limited to, the number and species of marine mammals observed, the dates and times of when inwater construction activities were conducted, the dates and time when in-water construction activities were suspended to avoid potential incidental take of marine mammals from construction noise within a defined shutdown zone, and marine mammal behavior; and the ability to communicate orally, by radio, or in-person, with project personnel to provide real-time information on marine mammals observed in the area;
- (4) All PSOs must be trained in northwestern Atlantic Ocean marine mammal identification and behaviors and must be able to conduct field observations and collect data according to assigned protocols. Additionally, PSOs must have the ability to work with all required and relevant software and equipment necessary during observations (as described in paragraphs (b)(5) and (b)(6) of this section);
- (5) All PSOs and PAM operators must successfully complete a relevant training course within the last 5 years, including obtaining a certificate of course completion;
- (6) PSOs and PAM operators are responsible for obtaining NMFS' approval. NMFS may approve PSOs and PAM operators as conditional or unconditional. A conditionally-approved PSO or PAM operator may be one who has completed training in the last 5 years but has not yet attained the requisite field experience. An unconditionally approved PSO or PAM operator is one who has completed training within the last 5 years and attained the necessary experience (*i.e.*, demonstrate experience with monitoring for marine mammals at clearance and shutdown zone sizes similar to those produced during the respective activity). A conditionally approved PSO or PAM operator must be paired with an unconditionally approved PSO or PAM operator;
- (7) At least one on-duty PSO for each activity (*e.g.*, foundation installation, cable landfall construction, and HRG surveys) must be designated as the Lead PSO. The Lead PSO must meet the minimum requirements described in section 4(a)(2) through (5) and have a minimum of ninety days of at-sea experience working in the Northwest Atlantic Ocean and would be required to have no more than eighteen months elapsed since the conclusion of their last at-sea experience;
- (8) PSOs for cable landfall construction (*i.e.*, vibratory pile installation and removal) and HRG surveys may be unconditionally or conditionally approved. PSOs and PAM operators for foundation installation must be unconditionally approved;

- (9) Dominion Energy must submit NMFS previously approved PSOs and PAM operators to NMFS Office of Protected Resources for review and confirmation of their approval for specific roles at least 30 days prior to commencement of the activities requiring PSOs/PAM operators or 15 days prior to when new PSOs/PAM operators are required after activities have commenced;
- (10) For prospective PSOs and PAM operators not previously approved, or for PSOs and PAM operators whose approval is not current, Dominion Energy must submit resumes for approval at least 60 days prior to PSO and PAM operator use. Resumes must include information related to relevant education, experience, and training, including dates, duration, location, and description of prior PSO or PAM operator experience. Resumes must be accompanied by relevant documentation of successful completion of necessary training;
- (11)PAM operators are responsible for obtaining NMFS approval. To be approved as a PAM operator, the person must meet the following qualifications: The PAM operator must demonstrate that they have prior experience with real-time acoustic detection systems and/or have completed specialized training for operating PAM systems and detecting and identifying Atlantic Ocean marine mammals sounds, in particular: North Atlantic right whale sounds, humpback whale sounds, and how to deconflict them from similar North Atlantic right whale sounds, and other cooccurring species' sounds in the area including sperm whales; must be able to distinguish between whether a marine mammal or other species sound is detected, possibly detected, not detected and similar terminology must be used across companies/projects; where localization of sounds or deriving bearings and distance are possible, the PAM operators need to have demonstrated experience in using this technique: PAM operators must be independent observers (*i.e.*, not construction personnel); PAM operators must demonstrate experience with relevant acoustic software and equipment; PAM operators must have the qualifications and relevant experience/training to safely deploy and retrieve equipment and program the software, as necessary; PAM operators must be able to test software and hardware functionality prior to operation; and PAM operators must have evaluated their acoustic detection software using the PAM Atlantic baleen whale annotated data set available at National Centers for Environmental Information (NCEI) and provide evaluation/performance metric;
- (12) PAM operators must be able to review and classify acoustic detections in realtime (prioritizing North Atlantic right whales and noting detection of other cetaceans) during the real-time monitoring periods;
- (13) PSOs may work as PAM operators and vice versa, pending NMFS-approval; however, they may only perform one role at any one time and must not exceed work time restrictions, which must be tallied cumulatively; and
- (14) All PSOs and PAM operators must complete a Permits and Environmental Compliance Plan training and a 2-day refresher session that must be held with the PSO provider and Project compliance representative(s) prior to the start of in-

water project activities (*e.g.*, HRG survey, foundation installation, cable landfall activities *etc.*).

- (b) *General PSO and PAM operator requirements*. The following measures apply to PSOs and PAM operators and must be implemented by Dominion Energy:
 - PSOs must monitor for marine mammals prior to, during, and following all impact pile driving, vibratory pile driving, and HRG surveys that use sub-bottom profilers (with specific monitoring durations and needs described in paragraphs (c) through (f) of this section, respectively). Monitoring must be done while free from distractions and in a consistent, systematic, and diligent manner;
 - (2) All PSOs must be located at the best vantage point(s) on any platform, as determined by the Lead PSO, in order to obtain 360-degree visual coverage of the entire clearance and shutdown zones around the activity area, and as much of the Level B harassment zone as possible. PAM operators may be located on a vessel or remotely on-shore, but must have the appropriate equipment (*i.e.*, computer station equipped with a data collection software system and acoustic data analysis software) available wherever they are stationed, and data or data products must be streamed in real-time or in near real-time to allow PAM operators to provide assistance to on-duty visual PSOs. During foundation installation activities, the PAM operator(s) must monitor to and past the clearance zone for large whales and would assist PSOs in ensuring full coverage of the clearance and shutdown zones;
 - (3) All on-duty PSOs must remain in real-time contact with the on-duty PAM operator(s). PAM operators must immediately communicate all acoustic detections of marine mammals to PSOs, including any determination regarding species identification, distance, and bearing (where relevant) relative to the pile being driven and the degree of confidence (*e.g.*, possible, probable detection) in the determination. All on-duty PSOs and PAM operator(s) must remain in contact with the on-duty construction personnel responsible for implementing mitigations (*e.g.*, delay to pile driving) to ensure communication on marine mammal observations can easily, quickly, and consistently occur between all on-duty PSOs, PAM operator(s), and on-water Project personnel;
 - (4) The PAM operator must inform the Lead PSO(s) on duty of animal detections approaching or within applicable ranges of interest to the activity occurring via the data collection software system, (*e.g.*, Mysticetus or similar system) who must be responsible for requesting that the designated crewmember implement the necessary mitigation procedures (*i.e.*, delay);
 - (5) PSOs must use high magnification (25x) binoculars, standard handheld (7x) binoculars, and the naked eye to search continuously for marine mammals. During foundation installation, at least two PSOs on the pile driving-dedicated PSO vessel must be equipped with functional Big Eye binoculars (*e.g.*, 25 x 150; 2.7 view angle; individual ocular focus; height control); these must be pedestal mounted on the deck at the best vantage point that provides for optimal sea

surface observation and PSO safety. PAM operators must have the appropriate equipment (*i.e.*, a computer station equipped with a data collection software system available wherever they are stationed) and use a NMFS-approved PAM system to conduct monitoring. PAM systems are approved through the PAM Plan as described in section 3(c)(17);

- (6) During periods of low visibility (*e.g.*, darkness, rain, fog, poor weather conditions, *etc.*), PSOs must use alternative technology (*i.e.*, infrared or thermal cameras) to monitor the clearance and shutdown zones as approved by NMFS;
- (7) PSOs and PAM operators must not exceed 4 consecutive watch hours on duty at any time, must have a 2-hour (minimum) break between watches, and must not exceed a combined watch schedule of more than 12 hours in a 24-hour period. If the schedule includes PSOs and PAM operators on-duty for 2-hour shifts, a minimum 1-hour break between watches must be allowed; and
- (8) During daylight hours when equipment is not operating, Dominion Energy must ensure that visual PSOs conduct, as rotation schedules allow, observations for comparison of sighting rates and behavior with and without use of the specified acoustic sources. Off-effort PSO monitoring must be reflected in the monthly PSO monitoring reports.
- (c) *PSO and PAM operator requirements during WTG and OSS foundation installation*. The following measures apply to PSOs and PAM operators during WTG and OSS foundation installation and must be implemented by Dominion Energy:
 - (1) PSOs and PAM operator(s), using a NMFS-approved PAM system, must monitor for marine mammals 60 minutes prior to, during, and 30 minutes following all pile-driving. If PSOs cannot visually monitor the minimum visibility zone prior to pile driving at all times using the equipment described in paragraphs (b)(5) and (6) of this section, pile-driving operations must not commence or must shutdown if they are currently active;
 - (2) At least three on-duty PSOs must be stationed and observing from the activity platform during pile driving and at least three on-duty PSOs must be stationed on each dedicated PSO vessel. Concurrently, at least one PAM operator per acoustic data stream (equivalent to the number of acoustic buoys) must be actively monitoring for marine mammals 60 minutes before, during, and 30 minutes after foundation pile driving in accordance with a NMFS-approved PAM Plan; and
 - (3) Dominion Energy must conduct PAM for at least 24 hours immediately prior to pile driving activities. The PAM operator must review all detections from the previous 24-hour period immediately prior to pile driving.
- (d) *PSO requirements during cable landfall construction*. The following measures apply to PSOs during cofferdam and goal post installation and removal and must be implemented by Dominion Energy:

- (1) At least two PSOs must be on active duty during all activities related to the installation and removal of cofferdams and goal posts; and
- (2) PSOs must monitor the clearance zone for the presence of marine mammals for 30 minutes before, throughout the installation of the sheet piles and casing pipe and for 30 minutes after all pile driving activities have ceased. Sheet pile or casing pipe installation must only commence when visual clearance zones are fully visible (*e.g.*, not obscured by darkness, rain, fog, *etc.*) and clear of marine mammals, as determined by the Lead PSO, for at least 30 minutes immediately prior to initiation of pile driving.
- (e) *PSO requirements during HRG surveys*. The following measures apply to PSOs during HRG surveys using Compressed High Intensity Radiated Pulse (CHIRPs), boomers, and sparkers and must be implemented by Dominion Energy:
 - (1) Between four and six PSOs must be present on every 24-hour survey vessel and two to three PSOs must be present on every 12-hour survey vessel;
 - (2) At least one PSO must be on active duty monitoring during HRG surveys conducted during daylight (*i.e.*, from 30 minutes prior to civil sunrise through 30 minutes following civil sunset) and at least two PSOs must be on active duty monitoring during HRG surveys conducted at night;
 - (3) PSOs on HRG vessels must begin monitoring 30 minutes prior to activating acoustic sources, during the use of these acoustic sources, and for 30 minutes after use of these acoustic sources has ceased;
 - (4) Any observations of marine mammals must be communicated to PSOs on all nearby survey vessels during concurrent HRG surveys; and
 - (5) During daylight hours when survey equipment is not operating, Dominion Energy must ensure that visual PSOs conduct, as rotation schedules allow, observations for comparison of sighting rates and behavior with and without use of the specified acoustic sources. Off-effort PSO monitoring must be reflected in the monthly PSO monitoring reports.
- (f) *Monitoring requirements during fisheries monitoring surveys*. The following measures apply during fisheries monitoring surveys and must be implemented by Dominion Energy:
 - (1) All captains and crew conducting fishery surveys must be trained in marine mammal detection and identification; and
 - (2) Marine mammal monitoring must be conducted within 1 nmi from the planned survey location by the trained captain and/or a member of the scientific crew for 15 minutes prior to deploying gear, throughout gear deployment and use (unless using ropeless gear), and for 15 minutes after haul back.
- (g) *Reporting*. Dominion Energy must comply with the following reporting measures:

- Prior to initiation of any specified activities, Dominion Energy must demonstrate in a report submitted to NMFS Office of Protected Resources that all required training for Dominion Energy personnel (including the vessel crews, vessel captains, PSOs, and PAM operators) has been completed;
- (2) Dominion Energy must use a standardized reporting system during the effective period of the LOA. All data collected related to the Project must be recorded using industry-standard software that is installed on field laptops and/or tablets. Unless stated otherwise, all reports must be submitted to NMFS Office of Protected Resources (*PR.ITP.MonitoringReports@noaa.gov*), dates must be in MM/DD/YYYY format, and location information must be provided in Decimal Degrees and with the coordinate system information (*e.g.*, NAD83, WGS84, *etc.*);
- (3) For all visual monitoring efforts and marine mammal sightings, the following information must be collected and reported to NMFS Office of Protected Resources: the date and time that monitored activity begins or ends; the construction activities occurring during each observation period; the watch status (*i.e.*, sighting made by PSO on/off effort, opportunistic, crew, alternate vessel/platform); the PSO who sighted the animal; the time of sighting; the weather parameters (*e.g.*, wind speed, percent cloud cover, visibility); the water conditions (e.g., Beaufort sea state, tide state, water depth); all marine mammal sightings, regardless of distance from the construction activity; species (or lowest possible taxonomic level possible); the pace of the animal(s); the estimated number of animals (minimum/maximum/high/low/best); the estimated number of animals by cohort (e.g., adults, yearlings, juveniles, calves, group composition, etc.); the description (*i.e.*, as many distinguishing features as possible of each individual seen, including length, shape, color, pattern, scars or markings, shape and size of dorsal fin, shape of head, and blow characteristics); the description of any marine mammal behavioral observations (e.g., observed behaviors such as feeding or traveling) and observed changes in behavior, including an assessment of behavioral responses thought to have resulted from the specific activity; the animal's closest distance and bearing from the pile being driven or specified HRG equipment and estimated time entered or spent within the Level A harassment and/or Level B harassment zone(s); the activity at time of sighting (e.g., pile driving, construction surveys), use of any noise attenuation device(s), and specific phase of activity (e.g., ramp-up of HRG equipment, HRG acoustic source on/off, soft-start for pile driving, active pile driving, etc.); the marine mammal occurrence in Level A harassment or Level B harassment zones; the description of any mitigation-related action implemented, or mitigation-related actions called for but not implemented, in response to the sighting (e.g., delay, shutdown, etc.) and time and location of the action; other human activity in the area, and; other applicable information, as required in any LOA issued under section 5 herein;
- (4) If a marine mammal is acoustically detected during PAM monitoring, the following information must be recorded and reported to NMFS: location of hydrophone (latitude and longitude; in Decimal Degrees) and site name; bottom depth and depth of recording unit (in meters); recorder (model & manufacturer)

and platform type (*i.e.*, bottom-mounted, electric glider, *etc.*), and instrument ID of the hydrophone and recording platform (if applicable); time zone for sound files and recorded date/times in data and metadata (in relation to Universal Coordinated Time (UTC); *i.e.*, Eastern Standard Time (EST) time zone is UTC-5); duration of recordings (start/end dates and times; in International Organization for Standardization (ISO) 8601 format, yyyy-mm-ddTHH:MM:SS.sssZ); deployment/retrieval dates and times (in ISO 8601 format); recording schedule (must be continuous); hydrophone and recorder sensitivity (in dB re. 1 microPascal (μ Pa)); calibration curve for each recorder; bandwidth/sampling rate (in Hz); sample bit-rate of recordings; and, detection range of equipment for relevant frequency bands (in meters);

- (i) For each detection, the following information the following information must be noted: species identification (if possible); call type and number of calls (if known); temporal aspects of vocalization (date, time, duration, *etc.*; date times in ISO 8601 format); confidence of detection (detected, or possibly detected); comparison with any concurrent visual sightings; location and/or directionality of call (if determined) relative to acoustic recorder or construction activities; location of recorder and construction activities at time of call; name and version of detection or sound analysis software used, with protocol reference; minimum and maximum frequencies viewed/monitored/used in detection (in Hz); and name of PAM operator(s) on duty.
- (5) Dominion Energy must compile and submit weekly reports during foundation installation to NMFS Office of Protected Resources that document the daily start and stop of all pile driving associated with the Project; the start and stop of associated observation periods by PSOs; details on the deployment of PSOs; a record of all detections of marine mammals (acoustic and visual); any mitigation actions (or if mitigation actions could not be taken, provide reasons why); and details on the noise attenuation system(s) used and its performance. Weekly reports are due on Wednesday for the previous week (Sunday to Saturday) and must include the information required under this section. The weekly report must also identify which turbines become operational and when (a map must be provided). Once all foundation pile installation is completed, weekly reports are no longer required by Dominion Energy;
- (6) Dominion Energy must compile and submit monthly reports to NMFS Office of Protected Resources during foundation installation that include a summary of all information in the weekly reports, including project activities carried out in the previous month, vessel transits (number, type of vessel, MMIS number, and route), number of piles installed, all detections of marine mammals, and any mitigative action taken. Monthly reports are due on the 15th of the month for the previous month. The monthly report must also identify which turbines become operational and when (a map must be provided). Full PAM detection data and metadata must also be submitted monthly on the 15th of every month for the previous month via the webform on the NMFS North Atlantic Right Whale

Passive Acoustic Reporting System website at https://www.fisheries.noaa.gov/resource/document/passive-acoustic-reportingsystem-templates;

- Dominion Energy must submit a draft annual report to NMFS Office of Protected (7)Resources no later than 90 days following the end of a given calendar year. Dominion Energy must provide a final report within 30 days following resolution of NMFS' comments on the draft report. The draft and final reports must detail the following: the total number of marine mammals of each species/stock detected and how many were within the designated Level A harassment and Level B harassment zone(s) with comparison to authorized take of marine mammals for the associated activity type; marine mammal detections and behavioral observations before, during, and after each activity; what mitigation measures were implemented (i.e., number of shutdowns or clearance zone delays, etc.) or, if no mitigative actions was taken, why not; operational details (*i.e.*, days and duration of impact and vibratory pile driving, days, days and amount of HRG survey effort, etc.); any PAM systems used; the results, effectiveness, and which noise attenuation systems were used during relevant activities (*i.e.*, foundation pile driving); summarized information related to situational reporting; and any other important information relevant to the Project, including additional information that may be identified through the adaptive management process. The final annual report must be prepared and submitted within 30 calendar days following the receipt of any comments from NMFS on the draft report. If no comments are received from NMFS within 60 calendar days of NMFS' receipt of the draft report, the report must be considered final;
- (8) Dominion Energy must submit its draft 5-year report to NMFS Office of Protected Resources on all visual and acoustic monitoring conducted within 90 calendar days of the completion of activities occurring under the LOA. A 5-year report must be prepared and submitted within 60 calendar days following receipt of any NMFS Office of Protected Resources comments on the draft report. If no comments are received from NMFS Office of Protected Resources within 60 calendar days of NMFS Office of Protected Resources receipt of the draft report, the report shall be considered final;
- (9) Dominion Energy must provide the initial results of the complete SFV measurements to NMFS Office of Protected Resources in an interim report after each foundation installation event as soon as they are available and prior to any subsequent foundation installation, but no later than 48 hours after each completed foundation installation event. The report must include, at minimum: hammer energies/schedule used during pile driving, including, the total number of strikes and the maximum hammer energy; the model-estimated acoustic ranges (R_{95%}) to compare with the real-world sound field measurements; peak sound pressure level (SPL_{pk}), root-mean-square sound pressure level that contains 90 percent of the acoustic energy (SPL_{rms}), and sound exposure level (SEL, in single strike for pile driving, SEL_{ss},), for each hydrophone, including at least the maximum, arithmetic mean, minimum, median (L50) and L5 (95 percent

exceedance) statistics for each metric; estimated marine mammal Level A harassment and Level B harassment acoustic isopleths, calculated using the maximum-over-depth L5 (95 percent exceedance level, maximum of both hydrophones) of the associated sound metric; comparison of modeled results assuming 10-dB attenuation against the measured marine mammal Level A harassment and Level B harassment acoustic isopleths; estimated transmission loss coefficients; pile identifier name, location of the pile and each hydrophone array in latitude/longitude; depths of each hydrophone; one-third-octave band single strike SEL spectra; if filtering is applied, full filter characteristics must be reported; and hydrophone specifications including the type, model, and sensitivity. Dominion Energy must also report any immediate observations which are suspected to have a significant impact on the results including but not limited to: observed noise mitigation system issues, obstructions along the measurement transect, and technical issues with hydrophones or recording devices. If any insitu calibration checks for hydrophones reveal a calibration drift greater than 0.75 dB, pistonphone calibration checks are inconclusive, or calibration checks are otherwise not effectively performed, Dominion Energy must indicate full details of the calibration procedure, results, and any associated issues in the 48-hour interim reports;

- (10) Dominion Energy must conduct abbreviated SFV for all foundation installations for which the complete SFV monitoring is not carried out, whereas a single acoustic recorder must be placed at an appropriate distance from the pile, in alignment with the completed Biological Opinion. All results must be included in the weekly reports. Any indications that distances to the identified Level A harassment and Level B harassment thresholds for marine mammals were exceeded must be addressed by Dominion Energy, including an explanation of factors that contributed to the exceedance and corrective actions that were taken to avoid exceedance on subsequent piles;
- (11)The final results of all SFV measurements from each foundation installation must be submitted as soon as possible, but no later than 90 days following completion of all annual SFV measurements. The final reports must include all details included in the interim report and descriptions of any notable occurrences, explanations for results that were not anticipated, or actions taken during foundation installation. The final report must also include at least the maximum, mean, minimum, median (L_{50}) and L_5 (95 percent exceedance) statistics for each metric; the SEL and SPL power spectral density and/or one-third octave band levels (usually calculated as decidecade band levels) at the receiver locations should be reported; range of transmission loss coefficients; the local environmental conditions, such as wind speed, transmission loss data collected on-site (or the sound velocity profile); baseline pre- and post-activity ambient sound levels (broadband and/or within frequencies of concern); a description of depth and sediment type, as documented in the Construction and Operation Plan (COP), at the recording and foundation installation locations; the extents of the measured Level A harassment and Level B harassment zone(s); hammer energies required for pile installation and the number of strikes per pile; the hydrophone

equipment and methods (*i.e.*, recording device, bandwidth/sampling rate; distance from the pile where recordings were made; the depth of recording device(s)); a description of the SFV measurement hardware and software, including software version used, calibration data, bandwidth capability and sensitivity of hydrophone(s), any filters used in hardware or software, any limitations with the equipment, and other relevant information; the spatial configuration of the noise attenuation device(s) relative to the pile; a description of the noise abatement system and operational parameters (*e.g.*, bubble flow rate, distance deployed from the pile, *etc.*), and any action taken to adjust the noise abatement system. A discussion which includes any observations which are suspected to have a significant impact on the results including but not limited to: observed noise mitigation system issues, obstructions along the measurement transect, and technical issues with hydrophones or recording devices;

- (12) If at any time during the project Dominion Energy becomes aware of any issue or issues which may (to any reasonable subject-matter expert, including the persons performing the measurements and analysis) call into question the validity of any measured Level A harassment or Level B harassment isopleths to a significant degree, which were previously transmitted or communicated to NMFS Office of Protected Resources, Dominion Energy must inform NMFS Office of Protected Resources within 1 business day of becoming aware of this issue or before the next pile is driven, whichever comes first;
- (13) If a North Atlantic right whale is acoustically detected at any time by a project-related PAM system, Dominion Energy must ensure the detection is reported as soon as possible to NMFS, but no longer than 24 hours after the detection via the 24-hour North Atlantic right whale Detection Template (https://www.fisheries.noaa.gov/resource/document/passive-acoustic-reporting-system-templates). Calling the hotline is not necessary when reporting PAM detections via the template;
- (14) Full detection data, metadata, and location of recorders (or GPS tracks, if applicable) from all real-time hydrophones used for monitoring during construction must be submitted within 90 calendar days following completion of activities requiring PAM for mitigation via the International Organization for Standardization (ISO) standard metadata forms available on the NMFS Passive Acoustic Reporting System website (https://www.fisheries.noaa.gov/resource/document/passive-acoustic-reporting-system-templates). Submit the completed data templates to nmfs.nec.pacmdata@noaa.gov. The full acoustic recordings from real-time systems must also be sent to the National Centers for Environmental Information (NCEI) for archiving within 90 days following completion of activities requiring PAM for mitigation. Submission details can be found at: https://www.ncei.noaa.gov/products/passive-acoustic-data;
- (15) Dominion Energy must submit situational reports if specific circumstances occur, including but not limited to the following:

- (i) All instances wherein an exemption is taken must be reported to the NMFS Office of Protected Resources within 24 hours;
- (ii) If a North Atlantic right whale is observed at any time by PSOs or project personnel, Dominion Energy must ensure the sighting is immediately (if not feasible, as soon as possible and no longer than 24 hours after the sighting) reported to NMFS, the U.S. Coast Guard, and the Right Whale Sightings Advisory System (RWSAS). If in the Northeast Region (Maine to Virginia/North Carolina border) call (866-755-6622). If in the Southeast Region (North Carolina to Florida) call (877-WHALE-HELP or 877-942-5343). If circumstances arise where calling NMFS is not possible, reports must be made to the U.S. Coast Guard via channel 16 or through the WhaleAlert app (*http://www.whalealert.org/*). The sighting report must include the time, date, and location of the sighting, number of whales, animal description/certainty of sighting (provide photos/video if taken), Lease Area/project name, PSO/personnel name, PSO provider company (if applicable), and reporter's contact information;
- (iii) If a North Atlantic right whale is observed at any time by PSOs or project personnel, Dominion Energy must submit a summary report to NMFS Greater Atlantic Regional Fisheries (GARFO; nmfs.gar.incidental-take@noaa.gov), NMFS Office of Protected Resources, and NMFS Northeast Fisheries Science Center (NEFSC; ne.rw.survey@noaa.gov) within 24 hours with the above information and the vessel/platform from which the sighting was made, activity the vessel/platform was engaged in at time of sighting, project construction and/or survey activity at the time of the sighting (e.g., pile driving, cable installation, HRG survey), distance from vessel/platform to sighting at time of detection, and any mitigation actions taken in response to the sighting;
- (iv) If a large whale other than a North Atlantic right whale is observed at any time by PSOs or project personnel, Dominion Energy must report the sighting to the WhaleAlert app (*http://www.whalealert.org/*);
- (v) In the event that personnel involved in the Project discover a stranded, entangled, injured, or dead marine mammal, Dominion Energy must immediately report the observation to NMFS. If in the Greater Atlantic Region (Maine to Virginia) call the NMFS Greater Atlantic Stranding Hotline (866-755-6622); if in the Southeast Region (North Carolina to Florida), call the NMFS Southeast Stranding Hotline (877-942-5343). Separately, Dominion Energy must report the incident to NMFS Office of Protected Resources (*PR.ITP.MonitoringReports@noaa.gov*); if in the Greater Atlantic region (Maine to Virginia), to NMFS Greater Atlantic Regional Fisheries Office (GARFO; *nmfs.gar.incidental-take@noaa.gov*, *nmfs.gar.stranding@noaa.gov*); if in the Southeast region (North Carolina to Florida), to NMFS Southeast Regional Office (SERO; *secmammalreports@noaa.gov*); and to the U.S. Coast Guard, as soon as feasible but within 24-hours. The report (via phone or email) must include

contact (name, phone number, *etc.*), the time, date, and location of the first discovery (and updated location information if known and applicable); species identification (if known) or description of the animal(s) involved; condition of the animal(s) (including carcass condition if the animal is dead); observed behaviors of the animal(s), if alive; if available, photographs or video footage of the animal(s); and general circumstances under which the animal was discovered; and

(vi) In the event of a vessel strike of a marine mammal by any vessel associated with the Project or if project activities cause a non-auditory injury or death of a marine mammal, Dominion Energy must immediately report the incident to NMFS. If in the Greater Atlantic Region (Maine to Virginia) call the NMFS Greater Atlantic Stranding Hotline (866-755-6622) and if in the Southeast Region (North Carolina to Florida) call the NMFS Southeast Stranding Hotline (877-942-5343). Separately, Dominion Energy must immediately report the incident to NMFS Office of Protected Resources (PR.ITP.MonitoringReports@noaa.gov) and, if in the Greater Atlantic region (Maine to Virginia), NMFS GARFO (*nmfs.gar.incidental-take@noaa.gov, nmfs.gar.stranding@noaa.gov*) or, if in the Southeast region (North Carolina to Florida), NMFS SERO (secmanmalreports@noaa.gov). The report must include the time, date, and location of the incident; species identification (if known) or description of the animal(s) involved; vessel size and motor configuration (inboard, outboard, jet propulsion); vessel's speed leading up to and during the incident; vessel's course/heading and what operations were being conducted (if applicable); status of all sound sources in use; description of avoidance measures/requirements that were in place at the time of the strike and what additional measures were taken, if any, to avoid strike; environmental conditions (e.g., wind speed and direction, Beaufort sea state, cloud cover, visibility) immediately preceding the strike; estimated size and length of animal that was struck; description of the behavior of the marine mammal immediately preceding and following the strike; if available, description of the presence and behavior of any other marine mammals immediately preceding the strike; estimated fate of the animal (e.g., dead, injured but alive, injured and moving, blood or tissue observed in the water, status unknown, disappeared); and to the extent practicable, photographs or video footage of the animal(s). Dominion Energy must immediately cease all on-water activities until the NMFS Office of Protected Resources is able to review the circumstances of the incident and determine what, if any, additional measures are appropriate to ensure compliance with the terms of the LOA. NMFS Office of Protected Resources may impose additional measures to minimize the likelihood of further prohibited take and ensure MMPA compliance. Dominion Energy may not resume their activities until notified by NMFS Office of Protected Resources; and

(16) Any lost gear associated with the fishery surveys will be reported to the NOAA Greater Atlantic Regional Fisheries Office Protected Resources Division (*nmfs.gar.incidentaltake@noaa.gov*) as soon as possible or within 24 hours of the documented time of missing or lost gear. This report must include information on any markings on the gear and any efforts undertaken or planned to recover the gear. All reasonable efforts, that do not compromise human safety, must be undertaken to recover gear.

5. Modifications to Letter of Authorization

- (a) This LOA shall be modified, upon request by Dominion Energy, provided that:
 - (1) The specified activities and mitigation, monitoring, and reporting measures, as well as the anticipated impacts, are the same as those described and analyzed for promulgation of the regulations (see 50 CFR § 217.290-299 (excluding changes made pursuant to the adaptive management provision in paragraph (c)(1) of this section); and
 - (2) NMFS Office of Protected Resources determines that the mitigation, monitoring, and reporting measures required by the previous LOA were implemented successfully.
- (b) Any LOA modification request by Dominion Energy that includes changes to the activity or the mitigation, monitoring, or reporting measures (excluding changes made pursuant to the adaptive management provision found in Section 5(c)), shall be approved, provided that:
 - (1) NMFS Office of Protected Resources determines that the changes to the activity or the mitigation, monitoring, or reporting do not change the findings made for the regulations in this subpart and do not result in more than a minor change in the maximum annual or five-year total estimated number of takes for any species; and
 - (2) NMFS Office of Protected Resources may, if appropriate, publish a notice of proposed LOA in the *Federal Register*, including the associated analysis of the change, and solicit public comment before issuing the LOA.
- (c) Adaptive Management: NMFS Office of Protected Resources may modify (including delete, modify, or add to) the existing mitigation, monitoring, or reporting measures (after consulting with Dominion Energy regarding the practicability of the modifications), if doing so creates a reasonable likelihood of more effectively accomplishing the goals of the mitigation and monitoring.
 - (1) Possible sources of data that could contribute to the decision to modify the mitigation, monitoring, or reporting measures in an LOA include, but are not limited to:
 - (i) Results from Dominion Energy's monitoring(s);
 - (ii) Results from other marine mammals and/or sound research or studies; and

- (iii) Any information that reveals marine mammals may have been taken in a manner, extent, or number not authorized by the regulations in this subpart or subsequent LOA.
- (2) If the modifications to the mitigation, monitoring, or reporting measures are substantial, NMFS Office of Protected Resources shall publish a notice of proposed LOA in the Federal Register and solicit public comment.
- (3) If NMFS Office of Protected Resources determines that an emergency exists that poses a significant risk to the well-being of species or stocks of marine mammals in Table 1, this LOA may be modified without prior notice or opportunity for public comment. Notice would be published in the *Federal Register* within 30 days of the action.

Should you have questions regarding this LOA or the required conditions found herein, please contact NMFS Office of Protected Resources staff, Jaclyn Daly (*jaclyn.daly@noaa.gov*) and Kelsey Potlock (*kelsey.potlock@noaa.gov*).

MARZIN.CATHERINE GAELLE.1365836082 Date: 2024.01.31 15:55:10 -05'00'

For Kimberly Damon-Randall,

Date

Director, Office of Protected Resources, National Marine Fisheries Service.

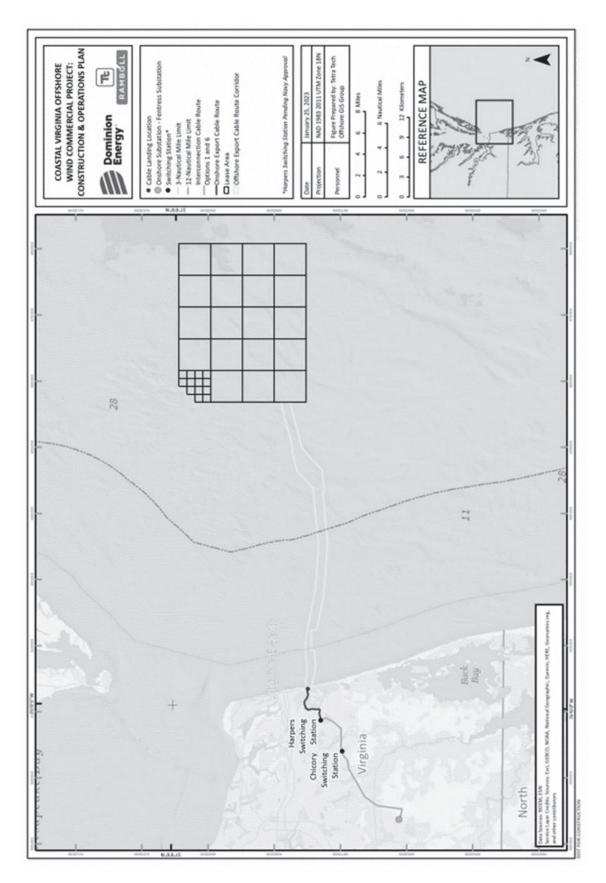
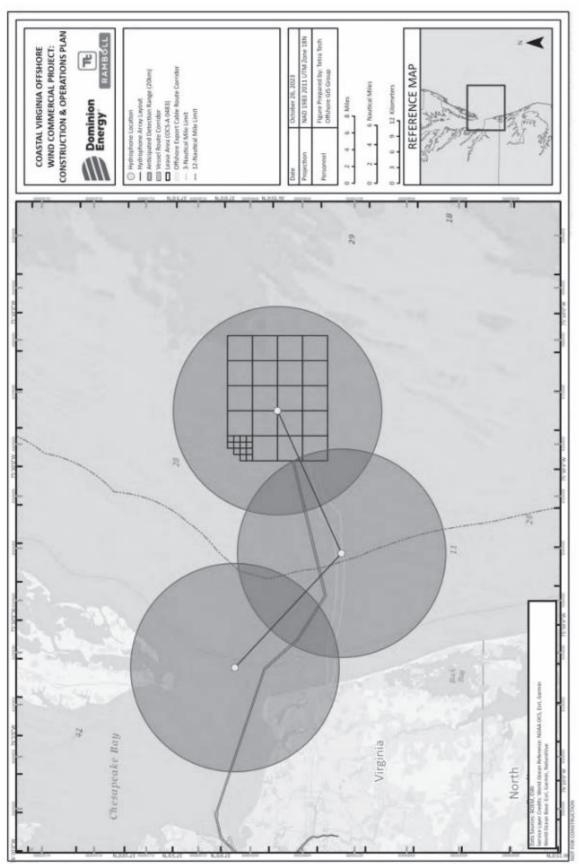
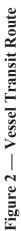


Figure 1 — Project Location





Harassment Level B 116 208 242 17 ∞ 9 2 5-year Total Take Level A Harassment 15 0 2 0 0 ∞ Order Artiodactyla – Cetacea – Superfamily Mysticeti (baleen whales) Harassment Level B 113 130 56 \mathfrak{c} \mathcal{C} Maximum Annual Take Family Balaenopteridae (rorquals) Level A Harassment Family Physeteridae Family Balaenidae Family Kogiidae 0 0 0 4 4 ∞ Canadian Eastern Western North Atlantic Western Atlantic Western North North Atlantic Gulf of Maine Nova Scotia Atlantic Coastal Stock C) Project Incidental to All Specified Activities Eubalaena glacialis Scientific Name Kogia breviceps Balaenoptera acutorostrata Balaenoptera borealis macrocephalus Balaenoptera novaeangliae Megaptera physalus Physeter Pygmy sperm whale North Atlantic right Humpback whale Common Name Sperm whale* Minke whale Fin whale* Sei whale* whale*

Table 1 – Maximum Annual and 5-year Total Take Authorized For the Coastal Virginia Offshore Wind Commercial (CVOW-

			Family Delphinidae			
Atlantic spotted dolphin	Stenella frontalis	Western North Atlantic	0	7,360	0	26,764
Atlantic white-sided dolphin	Lagenorhynchus acutus	Western North Atlantic	0	36	0	111
		Western North Atlantic - Offshore	0	4,290	0	7,892
Bottlenose dolphin	Tursiops truncatus	Southern Migratory Coastal	0	450	0	450
		Southern Migratory Coastal and Western North Atlantic - Offshore	0	5,520	0	16,620
Clymene dolphin	Stenella clymene	Western North Atlantic	0	5	0	10
Common dolphin	Delphinus delphis	Western North Atlantic	0	7,360	0	25,860
False killer whale	Pseudorca crassidens	Western North Atlantic	0	4	0	8
Melon-headed whale	Peponocephala electra	Western North Atlantic	0	5	0	10
Pilot whale <i>spp</i> . (comprising long- finned and short- finned pilot whale)	Globicephala melas and Globicephala macrorhynchus	Western North Atlantic	0	82	0	212
Pantropical spotted dolphin	Stenella attenuata	Western North Atlantic	0	40	0	140

Risso's dolphin	Grampus griseus	Western North Atlantic	0	50	0	173
		Fami	Family Phocoenidae (porpoises)	ises)		
Harbor porpoise	Phocoena phocoena	Gulf of Maine/Bay of Fundy	1	40	2	141
		Order Car	Order Carnivora – Superfamily Pinnipedia	² innipedia		
		Fam	Family Phocidae (earless seals)	eals)		
Gray seal	Halichoerus grypus	Western North Atlantic	1	83	2	218
Harbor seal	Phoca vitulina	Western North Atlantic	1	83	2	218
* Endancound Crossing Ant listed supplies	Ant linted amonian					

* Endangered Species Act-listed species

Seals - visual detection 500 500 500 500 250 250 porpoises Harbor 750 750 500 500750 750 Dolphins and pilot whales detection visual 500 500 500 500 250 250 Marine Mammals Mysticetes and sperm whales -All other detection visual 2,0001,7501,7502,0001,0001,0005,1006,500 Vibratory Pile Driving Installation Impact Pile Driving Installation WTG Monopile Foundations right whale) -PAM detection North Atlantic All species (other than $10,000^{\circ}$ $10,000^{\circ}$ North Atlantic Any distance^e Any distance^e right whale detection visual PAM detection North Atlantic Any distance right whale -Any distance Two Piles Per Day One Pile Per Day One Pile Per Day Two Piles Per Two Piles Per One Pile Per Minimum Visibility Zone (meters)^b Minimum Visibility Zone Day Day Day Mitigation Zones^{a/} (meters) Foundations Shutdown Clearance (meters)^d (meters)^d (meters)^d Clearance Zone Zone Zone

Table 2 – Distances To Thresholds and Mitigation Zones During Vibratory And Impact Pile Driving Of WTG Monopile

Shutdown	One Pile Per Day		1,000	250	500	250
Zone (meters)	Two Piles Per Day		1,000	250	500	250
Level A H (Acoustic R	Level A Harassment (Acoustic Range, R95%)		Impact pile driving: 5,663 Vibratory pile driving: 158	663 158		
Level B H (Acoustic R	Level B Harassment (Acoustic Range, R95%)	I Vi	Impact pile driving: 6,182 Vibratory pile driving: 8,866	182 8,866		

a - The minimum visibility zone, an area in which marine mammals must be able to be visually detected, extends 2.0 km.

b – Dominion Energy may request modification of these zones based on the results of sound field verification. c – The PAM system must be able to detect a vocalization of North Atlantic right whales up to 10 km (6.2 mi); however, other marine mammals detected by PAM within respective clearance and shutdown zones would trigger mitigative action. d – This zone applies to both visual and PAM.

e-By foundation installation PSOs.

Table 3 – Distances To Thresholds and Mitigation Zones During Vibratory And Impact Pile Driving Of Shallow OSS Jacket

rounauous			OS	OSS Jacket Foundations	ons			
					Marine Mammals			
Mitigati	Mitigation Zones ^{a'}	North Atlantic right whale - PAM detection	North Atlantic right whale - visual detection	All species (other than North Atlantic right whale) - PAM detection	All other Mysticetes and sperm whales - visual detection	Dolphins and pilot whales - visual detection	Harbor porpoises	Seals - visual detection
			Impact	Impact Pile Driving Installation	illation			
Minimum V (me	Minimum Visibility Zone (meters) ^b				2,000			
Clearance	One Pile Per Day				5,100	500	750	500
zoue (meters) ^d	Two Piles Per Day			3000 01	6,500	500	750	500
Shutdown	One Pile Per Day	Any distance	Any distance	10,000	1,750	500	750	500
zone (meters) ^d	Two Piles Per Day				1,750	500	750	500
			Vibrator	Vibratory Pile Driving Installation	tallation			
Minimum V (me	Minimum Visibility Zone (meters)				2,000			
Clearance	One Pile Per Day	A we distance	ومصحود	10 0000	1,000	250	500	250
conc (meters) ^d	Two Piles Per Day		Auty unstance	10,000	1,000	250	500	250

Shutdown	One Pile Per Day	1,000	250	500	250
zone (meters)	Two Piles Per Day	 1,000	250	500	250
Level A H (Acoustic R	Level A Harassment (Acoustic Range, R95%)	Impact pile driving: 2,680 Vibratory pile driving: 75	2,680 g: 75		
Level B H (Acoustic R	Level B Harassment (Acoustic Range, R93%)	Impact pile driving: 2,172 Vibratory pile driving: 3,601	2,172 : 3,601		

a - The minimum visibility zone, an area in which marine mammals must be able to be visually detected, extends 2.0 km.

b-Dominion Energy may request modification of these zones based on the results of sound field verification. c-The PAM system must be able to detect a vocalization of North Atlantic right whales up to 10 km (6.2 mi), however, other marine mammals detected by PAM

within respective clearance and shutdown zones would trigger mitigative action. d - This zone applies to both visual and PAM.

e-By foundation installation PSOs.

Installa	ation and Removal of Temporary Coffe	erdams		
	Distances to Thresholds			
Marine Mammal Species Groups	Level A Harassment (SEL _{cum}) (meters)	Level B Harassment (SPL RMS) (meters)		
Low-frequency cetaceans	108	_		
Mid-frequency cetaceans	0	_		
High-frequency cetaceans	0	_		
Phocid Pinnipeds	0	_		
All marine mammals	_	3,097		
	Mitigation Zones			
Marine Mammals	Clearance Zone Shutdown Zone (meters) (meters)			
North Atlantic right whale - visual detection	Any distance			
All other Mysticetes and sperm whales	1,000 1,000			
Delphinids	250	100		
Pilot whale spp.	1,000	1,000		
Harbor porpoises	250	100		
Seals	250	100		

Table 4 – Distances To Thresholds and Mitigation Zones During Nearshore Cable Landfall Activities (Temporary Cofferdams; Vibratory Pile Driving)

Note: SEL_{cum} = cumulative sound exposure level; SPL RMS = sound pressure level root-mean-square.

Install	ation and Removal of Temporary Goal	Posts		
	Distances to Thresholds			
Marine Mammal Species Groups	Level A Harassment (SEL _{cum}) (meters)	Level B Harassment (SPL RMS) (meters)		
Low-frequency cetaceans	590.9	_		
Mid-frequency cetaceans	21.0	_		
High-frequency cetaceans	703.8	_		
Phocid Pinnipeds	316.2	_		
All marine mammals	_	1,450		
	Mitigation Zones			
Marine Mammal Species Groups	Clearance Zone Shutdown Zone (meters) (meters)			
North Atlantic right whale - visual detection	Any distance			
All other mysticetes and sperm whales	1,000 1,000			
Delphinids	250	100		
Pilot whale spp.	1,000	1,000		
Harbor porpoises	750	100		
Seals	500	100		

Table 5 – Distances To Thresholds and Mitigation Zones During Nearshore Cable Landfall Activities (Temporary Goal Posts; Impact Pile Driving)

Note: SEL_{cum} = cumulative sound exposure level; SPL RMS = sound pressure level root-mean-square.

	High-resolut	tion Geophysical (H	RG) Site Character	ization and Assessn	nent Surveys
Marine Mammals	Level B Haras	ssment Zone (SPL F	RMS) (meters)	Clearance Zone	Shutdown Zone
	5	Sub-bottom Profiler	S	(meters)	(meters)
	Boomer	Sparker	CHIRPs		
North Atlantic right whale - visual detection				500	500
Endangered species (excluding North Atlantic right whales)	21.9	100	10.2	500	500
All other marine mammals ^a				100	100

Table 6 – Distances To The Level B Harassment Threshold and Mitigation Zones During HRG Surveys

Note: SPL RMS = sound pressure level root-mean-square; Compressed High Intensity Radiated Pulse = CHIRP.a – Exceptions are noted for delphinids from genera Delphinus, Lagenorhynchus, Stenella, Tursiops, and both seal species.

Table 7 – Vessel Separation Distances

Vessel Separation	Distances (meters)
North Atlantic right whale	500
Sperm whales and other non-North Atlantic right whale baleen whales	100
Delphinids and pinnipeds ^a	50

a – *The shutdown requirement does not apply to small delphinids of the following genera: Delphinus, Stenella, Lagenorhynchus, and Tursiops.*