

# BOEM OCS PERMIT L23-025 CGG INCEPTION 4D OBN SURVEY PROTECTED SPECIES OBSERVER REPORT

Final V2



# BOEM OCS PERMIT L23-025 CGG INCEPTION 4D OBN SURVEY PROTECTED SPECIES OBSERVER REPORT

### Final

Report Reviewer	
Name	Date of Review
Jason Dean	30 May 2024

Final Report Approval			
Name Ben Finkes			
Title	Environmental Manager		
Signature	Ben Finkes		
Date	89FEC50C12574D7 Aug 15, 2024		

This report was prepared by RPS within the terms of its engagement and in direct response to a scope of services. This report is strictly limited to the purpose and the facts and matters stated in it and does not apply directly or indirectly and must not be used for any other application, purpose, use or matter. In preparing the report, RPS may have relied upon information provided to it at the time by other parties.

Prepared by: Anna Williams Prepared for: JerMichael Braxton

### **RPS – A Tetra Tech Company**

575 N Dairy Ashford, Suite 700 Houston, Texas 77079

**T** +1 713-482-3813

**E** Anna.Williams@tetratech.com

### Magseis Fairfield (TGS)

10451 Clay Road Houston, TX 77041

**T** +1 346-400-3682

**E** JerMichael.Braxton@tgs.com

# **Contents**

	Acro	onyms and Abbreviations	V
1	EXE	ECUTIVE SUMMARY	5
2	INTE	RODUCTION	6
_	2.1	BOEM and NMFS Reporting Requirements	
_			
3		OJECT OVERVIEW	
	3.1	Vessel Summary	
	3.2	Summary of Survey Equipment Used	
4		NITORING AND MITIGATION PROGRAM	
	4.1	Monitoring: PSOs and PAM Operators	
	4.2	Visual Monitoring: Protocols and Methods	
		4.2.1 Daylight Visual	
	4.3	Monitoring: PAM Protocols and Methods	
		4.3.1 Onboard PAM	
		4.3.2 PAM Parameters	
		4.3.3 Hydrophone Deployment	
	4.4	Monitoring: Data Collection	
		4.4.1 Data Collection Requirements & Methods	
	4.5	Mitigation Measures	
	4.6	Reporting	
		4.6.1 Injured or Dead Protected Species	
		4.6.2 Non-functioning PAM System During Source Activity	
		4.6.3 Monthly Interim Reports	
		4.6.4 Final Report	
5		TA RECORDS AND ANALYSIS METHODS	
	5.1	Operation Activity	
	5.2	Monitoring Effort	
		5.2.1 Summary of Environmental Conditions	
	5.3	Visual Sightings of Protected Species	
		5.3.1 Closest Point of Approach	
		5.3.2 Detection Rate	
		5.3.3 Behavior and Behavior Change	
	5.4	Monitoring Tools Efficacy and Comparisons Assessment	
	5.5	Mitigation Measures Implemented	
	5.6	Data Quality Control	22
6	RES	SULTS	23
	6.1	Operation Activity	23
	6.2	Monitoring Effort	24
	6.3	Environmental Conditions	24
7	DDC	OTECTED SPECIES OBSERVATION RESULTS	20
7	7.1		
	1.1	Visual Sightings	
	7.2	Acoustic Detection Summary	
	7.3	Protected Species Incident Reporting	
	7.3 7.4	Summary of Mitigation Measures Implemented	
	1.4	Outsitiary of whitigation weasures implemented	32

		7.4.1	Mitigation for Sound Exposure from Survey Equipment	32
		7.4.2	Mitigation for Strike Avoidance	33
8	SUM	//ARY		34
	8.1	Interpre	tation of the Results	34
	8.2	Monitori	ing Efficacy and Comparison Assessment	34
		8.2.1	Effectiveness of PAM	34
	8.3	Effective	eness of Monitoring and Mitigation	35
9	LITER	RATURE	CITED	36
Tab	les			
		ES and I	POEM Paparting Paguiroments	5
			BOEM Reporting Requirementsvey parameters	
			f dates in areas of operation by vessel	
		-	f key survey events by vessel	
		-	f project vessel specifications	
			pment operated by each survey vessel	
			toring methodology on each survey vessel	
			a State scale	
		-	pehavior state analysis variables	
		•	ntrol editing performed by RPS on PSO datasets by data field	
		-	of regulated sound source operations on the source vessels	23
lable	12: St		of seismic source operations broken down by source status on the source	23
Table	13· Sı		of monitoring effort, visual and acoustic, by vessel and by source activity	23
Table	10. 00			24
Table	14: To		toring effort, visual and acoustic, during day and night by airgun source	
			status on the R/V Fulmar Explorer and R/V Oceanic Champion	24
Table	15: St	ummary	of visibility during visual monitoring effort on the R/V Oceanic Champion and	
			mar Explorer	
			of Beaufort Sea State during visual monitoring during the survey	
			of swell height during visual monitoring during the survey	
Table	18. Sı	ımmary	of precipitation during visual monitoring during the survey	27
		-	of glare during visual monitoring during the survey	27
Table	20: De		records collected for each protected species visually detected during the	
		-		
			summary of dolphins observed during the survey	
			summary of sea turtles observed during the survey	29
Table	23: A\		PA of protected species to seismic sources or vessel, while active and	30
Table	24: De	etections	that occurred while the sources were active	31
Table	25: Ad	coustic d	etections and source activity during the survey	32
Table	26: Sı		of mitigation actions implemented on the R/V Fulmar Explorer and R/V c Champion	33
Table	27: Sı		of protected species detections occurring inside the species/species group	
_			separation distances for R/V Fulmar Explorer	33
Table	28: Sı		of protected species detections occurring inside the species/species group	
		specific	separation distances for R/V Oceanic Champion	33

Table 29: Monitoring effort, protected species detections and detection rate for each monitoring method
Figures
Figure 1: Simplified pathway of data through the PAM system onboard each source vessel
Appendices
Appendix A: BOEM Permit, LOA, NMFS Biological Opinion
Appendix B : Environmental Management Plan
Appendix C : Map of Survey Area
Appendix D : Survey Vessel Photos
Appendix E : PSOs and PAM Operators
Appendix F : Reticle Binocular Calibration Tables
Appendix G: PAM Calibration Certificates
Appendix H: Vessel Specific PAM Deployment Procedures
Appendix I: Excel Data Sheets of Monitoring Effort, Source Operations and Detections of Protected Species During the Survey
Appendix J: Letters of Data Certification
Appendix K: Photographs of Protected Species Visually Detected During the Survey
Appendix L : Protected species Distribution Maps
Appendix M : Screenshots of Protected Species Acoustically Detected During the Survey

Appendix N : Dead Protected Species Sighting Report

# **Acronyms and Abbreviations**

4D 4-Demensional

ADC Analog Digital Converter

BO Biological Opinion on the Federally Regulated Oil and Gas Program Activities in the

Gulf of Mexico

BOEM Bureau for Ocean Energy Management

BZ Buffer Zone

CPA Closest Point of Approach
DAQ Data Acquisition Unit

dB Decibel

dB re 1 μPa (rms) Decibel related to 1 micropascal (root mean square)

DSLR Digital Single Lens Reflex

EMP Environmental Management Plan

EOW End of Watch

EPU Electronic Processing Unit ESA Endangered Species Act

EZ Exclusion Zone

FFT Engine Noise Fast Fourier Transform

GOM Gulf of Mexico

GPS Global Positioning System

HF High Frequency

Hz hertz
kHz Kilohertz
km Kilometer

km² Square kilometers

kts Knot/s
LA Louisiana
LF Low Frequency

LOA Letter of Authorization

m Meters

MMPA Marine Mammal Protection Act
NMFS National Marine Fisheries Service
OPR Office of Protected Resources
PAM Passive Acoustic Monitoring
PSO Protected Species Observer

R/V Research vessel SOW Start of Watch

TOAD Time-of-Arrival-Distance

TX Texas

USB Universal Serial Base

USFWS United States Fish and Wildlife Service

UTC Coordinated Universal Time

### 1 EXECUTIVE SUMMARY

The CGG Inception 4-Demensional (4D) Ocean Bottom Node (OBN) Survey was conducted by Magseis Fairfield (TGS) in United States (US) federal waters of the Gulf of Mexico (GOM) off the coast of Texas (TX). The survey comprised the Walker Ridge and Green Canyon protraction areas of the GOM, operating under survey permit. This report is the Final Protected Species Report for the survey, conducted under Bureau of Ocean Energy Management (BOEM) Permit L23-025 and covers the protected species monitoring and mitigation efforts on two source vessels utilized by CGG Services (CGG) and TGS for this survey.

The two source vessels, research vessel (*R/V*) Fulmar Explorer and *R/V* Oceanic Champion, each towed two airgun arrays comprising a total of 64 airguns and conducted operations under Permit L23-025, on the *R/V* Fulmar Explorer from 10 February 2024 to 30 April 2024 and on the *R/V* Oceanic Champion from 29 January 2024 to 21 March 2024.

Protected Species Observers (PSOs) and Passive Acoustic Monitoring (PAM) Operators, provided through RPS, were assigned to each vessel conducting 24-hour source operations to undertake visual and acoustic observations and implement mitigation protocols, in accordance with the BOEM survey permit, the National Marine Fisheries Service (NMFS) Letter of Authorization (LOA), and NMFS Biological Opinion on the Federally Regulated Oil and Gas Program Activities in the Gulf of Mexico (BO). Mitigation protocols for this survey included establishment of buffer zones (BZ) and exclusion zones (EZ) for marine mammals and other protected species including sea turtles, visual and acoustic monitoring, and strike avoidance mitigation measures. The *R/V Fulmar Explorer* and *R/V Oceanic Champion* had three PSOs and four PAM operators onboard each vessel.

For the survey conducted under Permit L23-025, the seismic sources were active for a total of 1,669 hours and 2 minutes, of which 1,467 hours and 7 minutes were at full volume. PSOs conducted visual observations for a total of 1,234 hours and 46 minutes, and PAM operators monitored for a total of 1,946 hours and 34 minutes.

A total of 36 detection events of protected species occurred during the survey, 31 of which were marine mammal detections and five sea turtle detections.

Marine mammal detections consisted of 10 visual-only sightings, 20 acoustic-only detections, and one correlated visual and acoustic detection. Visual-only detections of cetaceans consisted of five identified delphinid species: Atlantic spotted dolphin (*Stenella frontalis*), bottlenose dolphin (*Tursiops truncatus*), clymene dolphin (*Stenella clymene*), pantropical spotted dolphin (*Stenella attenuata*) and spinner dolphin (*Stenella longirostris*). Additionally, there was one visual-only detection of an unidentified delphinid species. Acoustic-only detections consisted entirely of unidentified delphinid species. The one correlated visual and acoustic detection consisted of an unidentified delphinid species.

Sea turtle detections consisted of five sighting of three identified species: green sea turtle (*Chelonia mydas*), Kemp's ridley sea turtle (*Lepidochelys kempii*), and loggerhead sea turtle (*Caretta caretta*). Additionally, there were two sightings of unidentified shelled sea turtle species.

There was one sighting made of a dead Kemp's ridley sea turtle. For that sighting, the animal appeared to have been dead for a few days. There were no indications that the survey activities caused or contributed to the death of the animal. The sighting was reported to NMFS and BOEM as described further in this report and as required by the Permit and LOA.

In accordance with stipulations set forth under Permit L23-025 and the GOM BO, a total of nine mitigation actions were implemented for the sound sources, including six delays to activation of the source, two voluntary turtle pauses, and one shutdown of the active source. There were eight vessel strike avoidance maneuvers for protected species during the survey.

### 2 INTRODUCTION

The CGG Inception 4D OBN Survey was conducted by TGS in US federal waters of the GOM (GOM) off the coast of TX. The survey comprised the Walker Ridge and Green Canyon protraction areas of the GOM, operating under survey permit. This report is the Final Protected Species Report for the survey, conducted under BOEM Permit L23-025 and covers the protected species monitoring and mitigation efforts on the two source vessels, *R/V Fulmar Explorer* and *R/V Oceanic Champion*, utilized by CGG and TGS for this survey.

NMFS and BOEM have advised that sound-producing survey equipment operating in the hearing range of marine species has the potential to cause acoustic harassment, particularly to marine mammals. Protected species monitoring for the survey was conducted in accordance with BOEM and NMFS standards outlined in the BO.

The survey company conducting operations was responsible for contracting Protected Species Observers (PSOs) through a provider to conduct monitoring and mitigation for protected species, including marine mammals, sea turtles, Endangered Species Act (ESA-listed) fish species such as Gulf sturgeon, oceanic whitetip shark, and giant manta rays during their activities. Monitoring and mitigation procedures that were implemented during the survey are described in Section 4 of this report.

# 2.1 BOEM and NMFS Reporting Requirements

This report summarizes the information required by the BOEM survey permit L20-022 and the BO, identified in Table 1. A copy of these documents are provided in Appendix A and an Environmental Management Plan (EMP) in Appendix B, which documents reporting requirements from each of those documents.

**Table 1: NMFS and BOEM Reporting Requirements** 

Required Content	Source Reference	Location Addressed in Technical Report
PSOs must use a standardized data collection form, whether hard copy or electronic. PSOs shall record detailed information about any implementation of mitigation requirements, including the distance of animals to the acoustic source and description of specific actions that ensued, the behavior of the animal(s), any observed changes in behavior before and after implementation of mitigation, and if shutdown was implemented, the length of time before any subsequent ramp-up of the acoustic source. If required mitigation was not implemented, PSOs should record a description of the circumstances.	NMFS BO	Appendix I: Excel Data Sheets of Monitoring Effort, Source Operations and Detections of Protected Species During the Survey
The Marine Mammal Protection Act (MMPA) authorization (as applicable) and BOEM Permit/Plan holder shall submit a draft comprehensive report to BOEM/BSEE (protectedspecies@boem.gov and protectedspecies@bsee.gov) and NMFS (nmfs.psoreview@noaa.gov) on all activities and monitoring results within 90 days of the completion of the survey or expiration of the MMPA authorization (as applicable) or BOEM Permit/Plan, whichever comes sooner, or if an issued MMPA authorization is valid for greater than one year, the summary report must be submitted on an annual basis,. The report must describe all activities conducted and sightings of protected species near the activities, must provide full documentation of methods, results, and interpretation pertaining to all monitoring, and must summarize the dates and locations of survey operations and all protected species sightings (dates, times, locations, activities, associated survey activities, and information regarding locations where the acoustic source was used). A final report must be submitted within 30 days following resolution of any comments on the draft report.		This Technical Report
The MMPA authorization (as applicable) and BOEM Permit/Plan holder must report sightings of any injured or dead aquatic protected species immediately, regardless of the cause of injury or death. For injured or dead non-marine mammal aquatic protected species, report incidents to the hotlines listed at https://www.fisheries.noaa.gov/report (phone numbers vary by state). For	NMFS BO Appendix A	7.3 Protected Species Incident Reporting

Required Content	Source Reference	Location Addressed in Technical Report
reporting dead or injured marine mammals, refer to the reporting requirements specified in the MMPA authorization (as applicable), associated with the activity being conducted.		
SEISMIC SURVEY OPERATION, MONITORING, AND REPORTING GUIDELINES: The applicant will follow the guidance provided under Appendix A. Seismic Survey Mitigation and PSO Protocols found in the BO issued by NMFS on March 13, 2020. The guidance can be accessed on NOAA Fisheries internet website at https://www.fisheries.noaa.gov/resource/document/appendices-biological-opinion-federallyregulated-oil-and-gas-survey-gulf-mexico.	BOEM Survey Permit L22-003	This Technical Report
VESSEL-STRIKE AVOIDANCE/REPORTING: The applicant will follow the guidance provided under Appendix C. GOM Vessel Strike Avoidance and Injured/Dead Aquatic Protected Species Reporting Protocols found in the BO issued by NMFS on March 13, 2020. The Appendix can be accessed on the NOAA Fisheries internet site at https://www.fisheries.noaa.gov/resource/document/appendicesbiological-opinion-federally-regulated-oil-and-gas-survey-gulf-mexico	BOEM Survey Permit L22-003	7.3 Protected Species Incident Reporting 7.4.2 Mitigation for Strike Avoidance
NMFS and BSEE must be notified via email (nmfs.psoreview@noaa.gov and protectedspecies@bsee.gov, respectively) as soon as practicable with the time and location off any operations conducted without an active PAM system. The notification will include the vessel name, the time and location (GIS position) in which the PAM system ceased function where seismic operations continued.	NMFS BO Appendix A	4.6.2 Non-functioning PAM System During Source Activity
PSOs must use standardized electronic data forms. PSOs must record detailed information about any implementation of mitigation requirements, including the distance of marine mammals to the acoustic source and description of specific actions that ensued, the behavior of the animal(s), any observed changes in behavior before and after implementation of mitigation, and if shutdown was implemented, the length of time before any subsequent ramp-up or activation of the acoustic source. If required mitigation was not implemented, PSOs must record a description of the circumstances.		Appendix I: Excel Data Sheets of Monitoring Effort, Source Operations and Detections of Protected Species During the Survey

rpsgroup.com

Required Content	Source Reference	Location Addressed in Technical Report	
The Holder must submit a summary report to NMFS on all activities and monitoring results within 90 days of the completion of the survey or expiration of the LOA, whichever comes sooner, and must include all information described above under section 5(c) of this LOA. If an issued LOA is valid for greater than one year, the summary report must be submitted on an annual basis.			
The report must describe activities conducted and sightings of marine mammals, must provide full documentation of methods, results, and interpretation pertaining to all monitoring, and must summarize the dates and locations of survey operations and all marine mammal sightings (dates, times, locations, activities, associated survey activities, and information regarding locations where the acoustic source was used). In addition to the report, all raw observational data must be made available to NMFS.	ducted and sightings of marine mammals, must provide and interpretation pertaining to all monitoring, and must survey operations and all marine mammal sightings ociated survey activities, and information regarding as used). In addition to the report, all raw observational		
The Holder must provide geo-referenced time-stamped vessel track lines for all time periods in which airguns (full array or single) were operating. Track lines must include points recording any change in airgun status (e.g., when the airguns began operating, when they were turned off). GIS files must be provided in ESRI shapefile format and include the Coordinated Universal Time (UTC) date and time, latitude in decimal degrees, and longitude in decimal degrees. All coordinates must be referenced to the WGS84 geographic coordinate system.		GIS files are provided as a separate shapefile	
The draft report must be accompanied by a certification from the lead PSO as to the accuracy of the report, and the lead PSO may submit directly to NMFS a statement concerning implementation and effectiveness of the required mitigation and monitoring	NMFS LOA, Section 6 (a) v	Appendix J: Letters of Data Certification	
In the event that personnel involved in the survey activities discover an injured or dead marine mammal, the Holder must report the incident to the Office of Protected Resources (OPR), NMFS and to the Southeast Regional Stranding Network as soon as feasible.	NMFS LOA, Section 6 (c) i	7.3 Protected Species Incident Reporting	

rpsgroup.com

### 3 PROJECT OVERVIEW

The objectives of this survey were to collect data to support: site characterization, development of a ground model, ensure the seabed is clear of obstructions, and identification of buried archaeological features in compliance with BOEM regulations and guidelines.

The survey area is located 454 kilometers (km) (245 nautical miles) southeast of Port Galveston, TX, and 305 km (165 nautical miles) southwest of Port Fourchon, Louisiana (LA), in the Walker Ridge and Green Canyon protraction areas in US GOM (Appendix C). Water depths in this portion of the survey area ranged from 1852 to 2471 meters (m). The working prospect covers approximately 685 square kilometers (km2), with the node patch covering approximately 240 km2 in the center of the survey area (Table 2).

Table 2: General survey parameters

Area Parameters	
General Location	GOM, Walker Ridge and Green Canyon
Prospect Size (km²)	685
Water Depth	1852 to 2471 meters
Port location	Galveston, TX; Port Fourchon, LA
Source Vessels	R/V Fulmar Explorer, R/V Oceanic Champion
Other Vessels Involved	Olympic Artemis (Node Vessel), Marianne-G (Support Vessel)

Table 3 outlines the dates each vessel was in the portion of the survey area covered in this permit and Table 4 outlines the key survey events dates.

Table 3: Summary of dates in areas of operation by vessel

Vessel Name	Dates on Project		Area of Operation
R/V Fulmar Explorer	09 February 2024	30 April 2024	Walker Ridge and Green Canyon
R/V Oceanic Champion	27 January 2024	22 March 2024	Walker Ridge and Green Canyon

Table 4: Summary of key survey events by vessel

Event	R/V Fulmar Explorer	R/V Oceanic Champion	
PSO Team Mobilizes	05 February 2024	10 January 2024	
Kick-off Meetings	07 February 2024, 15 February 2024	17 January 2024, 10 February 2024	
Vessel Departs Dock - PSO Effort Begins	09 February 2024	25 January 2024 – vessel departed dock to perform testing in Texas waters before transit to the survey area	
r 30 Ellort begins		27 January 2024 – PSO effort begins for survey	
Array Testing Begins	10 February 2024	29 January 2024	
Data Acquisition Commences	11 February 2024	02 February 2024	
Extended Preaks in	17 February 2024 to 19 February 2024 – weather patterns	04 Echruary 2024 to 06 Echruary 2024	
Extended Breaks in Acquisition	18 March 2024 to 28 April 2024 – break in acquisition until reshooting was required	04 February 2024 to 06 February 2024 – weather patterns	
Data Acquisition Complete	30 April 2024	21 March 2024	
Vessel Reaches Dock - PSO Effort Complete	30 April 2024*	22 March 2024	

<sup>\*</sup>PSO effort for the *R/V Fulmar Explorer* ended on this date, however the vessel did not reach dock, instead transited to a separate project permit area once acquisition was completed

# 3.1 Vessel Summary

The survey was undertaken by two source vessels, *R/V Fulmar Explorer* and *R/V Oceanic Champion*, each towing six airgun arrays comprising a total of 64 airguns.

The two source vessels conducted data acquisition for the survey area, on the *R/V Fulmar Explorer* from 11 February 2024 to 18 March 2024 and on the *R/V Oceanic Champion* from 02 February 2024 to 21 March 2024. All project vessels initially mobilized out of Galveston, TX, which was utilized along with Port Fourchon, LA as the ports of call for the duration of the survey.

Specifications of each vessel are provided in Table 5 and photos of each vessel are included in Appendix D.

Table 5: Summary of project vessel specifications

Vessel Name	Vessel Operator	Length (m)	Width (m)	Production Speed knots (kts)	Max Speed (kts)
R/V Fulmar Explorer	SeaBird Exploration Vessels LTD	80.35	19.20	4.50	15.00
R/V Oceanic Champion	Vestland Offshore	106.30	22.40	4.50	16.60
Olympic Artemis	Olympic Shipping AS	87.75	19.00	N/A	13.40
Marianne-G	Groen	57.40	13.80	N/A	12.00

# 3.2 Summary of Survey Equipment Used

The two source vessels, *R/V Fulmar Explorer and R/V Oceanic Champion*, each towed two source arrays comprising a total of 64 airguns, the configuration is described in Table 6. Each array was activated in succession with the total operating source volume of 5,110 cubic inches (cu in) on the *R/V Fulmar Explorer* and 5,100 cu in on the *R/V Oceanic Champion*. The design while in acquisition was a "flip flop" pattern for dual sources, with the shot point intervals of approximately 26 m at survey speeds of no more than 4.50 knots (kts).

Table 6: Survey equipment operated by each survey vessel

R/V Fulmar Explorer	
Energy Source	Frequency/Energy Specifications
Bolt 1900 LLXT airguns Two towed source arrays Three strings per array 10-12 airguns per string Total of 64 airguns	Volume: 5,110 cu in Frequency: ~1024 Hz Intensity: ~261 dB re 1µPa at 10 m in water (peak to peak)
R/V Oceanic Champion	
Energy Source	Frequency/Energy Specifications
G-GUN II airguns Two towed source arrays Three strings per array 10-12 airguns per string Total of 64 airguns	Volume: 5,100 cu in Frequency: ~12 Hz Intensity: ~2000 dB re 1µPa at 10 m in water (peak to peak)

#### MONITORING AND MITIGATION PROGRAM 4

This section describes the protected species monitoring and mitigation measures established to meet the requirements of BOEM permit and NMFS BO. Survey mitigation measures were designed to minimize potential impacts of the survey activities on marine mammals, sea turtles, and other protected species of interest.

The following monitoring protocols were implemented to meet these objectives, and each are described in detail in a sub-section below:

### R/V Fulmar Explorer and R/V Oceanic Champion

- Visual observations were required to be conducted from port to port during daytime hours, to provide real-time sighting data, allowing for the implementation of mitigation procedures as necessary.
- A PAM system was deployed with PAM operators in place to conduct continuous acoustic monitoring, day and night, during source activity or when source activity was anticipated, to augment visual observations, implement mitigation measures, and provide additional marine mammal detection data.
  - In recognition of brief periods of PAM malfunction/downtime, the NMFS BO allowed for the sound sources to remain active for 30 minutes without acoustic monitoring, both day and night. It also allowed for an additional 2 hours of no acoustic monitoring during the day if visual observations were continuous, Beaufort Sea State was at B4 or below, and there had been no acoustic detections in the past two hours.
  - Outages over 30 minutes were reported to NMFS directly, describing the date, time, duration, location, source activity, reason for outage, resolution and follow up.
- Protected species BZs and EZs were established around the regulated sound sources, with delays to initiation and shutdowns of the active source, as well as voluntary turtle pauses, implemented when protected species were detected within these zones.

#### 4.1 **Monitoring: PSOs and PAM Operators**

Trained and experienced PSOs and PAM Operators were assigned to each vessel during survey activities to conduct the monitoring for protected species, record and report detections, and request mitigation actions in accordance with the established regulatory requirements and monitoring plan.

RPS was responsible for ensuring that each PSO and PAM Operator met the minimum requirements set forth by BOEM in Permit Area stipulations and by NMFS. BOEM and NMFS PSO requirements include training in protected species identification and behavior, in addition to field experience in protected species observation in the Atlantic Ocean or the Gulf of Mexico.

RPS was responsible for the provision of training certifications and resumes to be reviewed and approved by BOEM prior to deployment on the vessel.

RPS was responsible for providing the PSOs and PAM Operators with vessel-specific and survey contractor-specific training and Environmental Project Inductions were provided by RPS, TGS, and CGG during project kick-off meetings, conducted prior to the start of survey operations and prior to scheduled crew changes.

All certified PSOs and PAM Operators who were deployed during the survey operations are listed in Appendix E.

Page 11

rpsgroup.com

#### 4.2 **Visual Monitoring: Protocols and Methods**

A team of PSOs were deployed on each survey vessel in sufficient numbers to meet the monitoring requirements of that vessel, as outlined in Table 7. PSOs monitored while the vessel was in transit and prior to and during all sound source operations conducted by the vessel. Visual monitoring was also conducted during all periods between sound source activities to collect additional protected species data. One or two PSOs monitored at a time and PSOs rotated monitoring shifts as needed to maximize concentration and to meet the watch requirements of the survey permit (watch periods not to exceed 2 hours without a minimum 1-hour break, and a maximum duration or 12 hours in a 24-hour period).

Visual monitoring locations on each vessel were selected in consideration of the following factors:

- To afford PSOs a 360-degree viewpoint around the vessel and acoustic sources, such that the exclusion zones (EZ) around the sound sources and the strike avoidance separation distances could be simultaneously monitored,
- Provide the highest vantage point possible to allow for monitoring out to the greatest distances ahead of, and around, the vessel,
- Provide shelter from inclement weather, as needed. 3.
- Provide real-time communication with vessel, equipment operators, and PAM operator.

PSOs conducted their visual monitoring by actively scanning with the naked eye out to the furthest observation points visible, methodically sweeping areas closer to the vessel and focusing on the BZs, EZs, and ahead of the vessel. PSOs conducted regular sweeps of the surrounding areas using magnification devices as described below in Table 7. PSOs monitored for cues that might indicate the presence of protected species including but not limited to splashing, footprints, blows, and presence of other marine species (diving seabirds, fish feeding activity, etc.).

Table 7: Visual monitoring methodology on each survey vessel

	R/V Fulmar Explorer and R/V Oceanic Champion
Total Number of PSOs	3
Number of PSOs on Watch - Day	1-2
Visual Monitoring Equipment - Day	Hand-held reticle binoculars (7x50, 10x50)  Big Eyes binoculars  Digital Single Lens Reflex (DSLR) cameras with 300-mm zoom
Visual Monitoring Conducted at Night	No
Visual Monitoring Equipment - Night	-
Range Estimation	Reticle binoculars, naked eye
Primary Monitoring Location	Bridge wings, bridge deck

Displays inside the bridge showed current information about the vessel (e.g., position, speed, heading, etc.), sea conditions (e.g. water depth, sea temperature, etc.), and weather (e.g. wind speed and direction, air temperature, etc.). Environmental conditions, along with vessel and acoustic source activity, were recorded at least once an hour, or every time there was a change of one or more of the variables (for example, visibility, sea state, etc.).

Page 12

rpsgroup.com

### 4.2.1 Daylight Visual

The PSOs on board were equipped with hand-held reticle binoculars (e.g., 7 x 50, 10 x 50), Big Eyes binoculars (e.g., 25 x 150; 2.7 view angle; individual ocular focus; height control), and DSLR cameras with zoom lens of 300-mm to aid in visual watches conducted during the day. PSO teams used field notebooks to record data while on watch and laptops were used to enter data.

Range estimates were made by comparison to object of known distance, as well as with reticle binoculars. Reticle binoculars were calibrated whenever possible to ensure accuracy of distance data. These reticle calibration tables are provided in Appendix F.

# 4.3 Monitoring: PAM Protocols and Methods

#### 4.3.1 Onboard PAM

Acoustic monitoring was used to augment visual monitoring efforts in the detection, identification and locating of marine mammals. Acoustic monitoring was required to be conducted continuously, day and night, during all source operations and on any day that production was expected.

Acoustic monitoring was undertaken by trained and experienced PAM Operators, each of whom had completed a BOEM-accepted PSO training course and an RPS in-house PAM training course, which includes use of the PAM systems on board a vessel. PAM monitoring shifts were no longer than four hours in duration followed by at least a two-hour break.

The PAM systems were installed on each vessel in a location which provided space for the system, allowed for quick communication with the navigation team and source operators. Information about the vessel (including position, heading, and speed), water depth, source activity, and PAM system status (including cable deployments/retrievals, changes to the system) were recorded at least once every shift or whenever any of the parameters changed.

Acoustic monitoring for marine mammals was conducted aurally and visually, utilizing PAMGuard software installed on the PAM system. Low to mid-frequency delphinid whistles, clicks, and burst pulses, as well as sperm whale clicks and baleen whale vocalizations, could be visualized in PAMGuard's spectrogram modules. Odontocete clicks could also be visualized in low frequency (LF) and high frequency (HF) click detector modules. Settings adjustments to amplitude range, amplitude triggers, and spectral content filters, among others, could be made in PAMGuard's spectrogram. Click detector modules were utilized to maximize the distinction between cetacean vocalizations and ambient signal. The map module within PAMGuard could be utilized to attempt localizing the position and range of vocalizing marine mammals. Sound recordings could be made using the HF and LF sound recording modules when potential marine mammal vocalizations were detected, or when the operator noted unknown or unusual sound sources.

### 4.3.2 PAM Parameters

Passive acoustic monitoring systems, designed to detect most species of marine mammals, were installed on each of the source vessels. The systems were developed by Seiche Measurements Limited and consisted of the following main components: a tow cable with hydrophone array attachment, a deck cable, sounds cards, a computer and a suite of analysis software. Spare systems were also present on board each vessel, in the event the main system components became damaged or inoperable. The diagram in Figure 1 is a simplified depiction of the PAM system installed on each source vessel. Further PAM system specifications can be found in Appendix G.

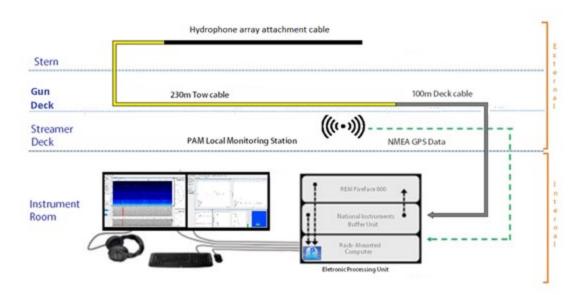


Figure 1: Simplified pathway of data through the PAM system onboard each source vessel

The linear hydrophone array attachment cable on each source vessel contained six individual hydrophone elements and a depth transducer, with spacing as shown in Figure 2. The forward hydrophone pair (H1, H2) was used to analyze and record LF sound (10 through 24,000 Hz); the middle hydrophone pair (H3, H4) was used to analyze and record middle frequencies (200 through 200,000 Hz), and the trailing hydrophone pair (H5, H6) was used to analyze and record HF sound (2,000 through 200,000 Hz).

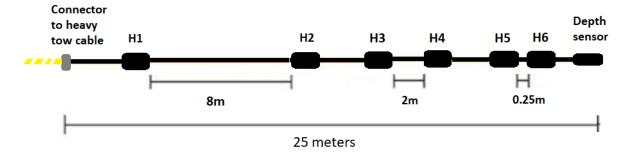


Figure 2: Diagram of 6-hydrophone element separation of the 25m hydrophone array cable

The hydrophone array section was attached to a 230-meter heavy duty tow cable installed on the back deck of each vessel. The deck cable interfaced between the tow cable, and the Electronic Processing Unit (EPU) located at the monitoring station. The EPU contained a buffer unit with Universal Serial Base (USB) output, an RME Fireface 800 Analog Digital Converter (ADC) unit with firewire output, and a rack-mounted computer. A Global Positioning System (GPS) feed was supplied by each vessel's navigation system and connected to the PAM system using a USB port. Data from the hydrophone cable's depth transducer was routed through the buffer unit to the computer, via USB connection. The acoustic monitoring software PAMGuard was utilized for monitoring during the survey.

Raw feed from the two designated HF hydrophone elements was digitized in the buffer unit using an analogue-digital National Instruments data acquisition (DAQ) soundcard at a sampling rate of 500 kHz. The output was filtered for HF content and visualized using the PAMGuard software. PAM Operators configured settings for digital pre-filter and trigger filters to optimize the detection capabilities of their vessels' system. PAMGuard used the difference between the time that a signal arrived at each of the two hydrophones to calculate and display the bearing to the source of the signal. A scrolling bearing/time

module displayed the filtered data in real time, allowing for the detection and directional mapping of click trains. Additional components of the HF click detector system in PAMGuard were an amplitude/time display that registered click intensity data in real time, as well as click waveform, click spectrum, and Wigner plot displays, providing the PAM Operator immediate review of individual click characteristics in the identification process.

Raw feed from the designated LF hydrophone elements was routed from the buffer unit to the RME Fireface 800 unit, where it was digitized at a sampling rate of 48 kHz. The relatively LF output was further processed within PAMGuard by applying Engine Noise Fast Fourier Transform (FFT) filters, including click suppression and spectral noise removal filters (e.g., median filter, average subtraction, Gaussian kernel smoothing and thresholding). Filtered LF content was visualized in two spectrograms, one displaying two channel feeds at frequency ranges of three to 24 kHz, and another displaying one channel feed at a frequency range of 0 to 3 kHz. LF click detector modules allowed for review of individual click characteristics as well as the detection and tracking of click trains.

A map module on the LF system interfaced with GPS data provided by the vessel to display the vessel location and could be used to determine range and bearing estimates based on clicks tracked in the click detector module. PAMGuard contains a function for calculating the range to vocalizing marine mammals based upon the least squares fit test. This method is most effective with animals that are relatively stationary in comparison to the moving vessel, such as humpback whales. The mathematical function estimates the range to vocalizing marine mammals by calculating the most likely crossing of a series of bearing lines generated from tracked clicks or whistles and plotted on a map display. Additionally, the bearings of detected whistles and moans were calculated using a Time-of-Arrival-Distance (TOAD) method (the signal time delay between the arrival of a signal on each hydrophone is compared), and presented on a radar display, along with amplitude information for the detected signal as a proxy for range.

#### **Hydrophone Deployment** 4.3.3

On the R/V Fulmar Explorer, the hydrophone cable was deployed from a winch on the gun deck from the center of the stern of the vessel. When fully deployed the trailing end of the PAM cable was 80 meters astern of the vessel, the trailing pair of hydrophones were approximately 30 meters from the center of the source, and tow depths averaged 11 meters.

On the R/V Oceanic Champion, the hydrophone cable was hand deployed from the streamer deck at an anchor point on either side of the vessel. When fully deployed the trailing end of the PAM cable was 70 meters astern of the vessel, the trailing pair of hydrophones were approximately 50 meters from the center of the source, and tow depths averaged 9 meters.

A more detailed description of the hydrophone deployment methods for each vessel can be found in Appendix H.

#### **Monitoring: Data Collection** 4.4

During or immediately after each detection event, the PSOs and PAM Operators recorded the detection details in a standardized datasheet provided to them by RPS. Excel data forms included tabs for project data, monitoring effort data, source operations data, and protected species detection data. RPS supplied a set of standardized variables for specific data fields that were on the data form provided to their PSOs.

Each detection event was linked to an entry on an effort datasheet where specific environmental conditions and vessel activity were logged.

Species identifications were made for visual detections whenever the distance of the animal(s), length of the sighting, and visual observation conditions allowed. Whenever possible during detections, photographs were taken with DSLR cameras that had telephoto lenses. Marine mammal identification manuals were consulted, and photos were examined during observation breaks to confirm identifications.

Page 15

While acoustic monitoring does not allow assessment of group size with the same level of precision as by visual observation, the LF and HF click detector modules in PAMGuard allow PAM Operators to identify when multiple animals are vocalizing simultaneously or in very close succession. Click detectors present cetacean click trains on computer displays, spatially differentiated by relative bearings to the hydrophone array, so when multiple click trains occur simultaneously or in close succession, and the click trains come from different bearings, the PAM Operator knows the click trains originate from different animals. While this does not allow the PAM Operator to estimate a total group size, it does provide the PAM Operator an estimate for the minimum group size.

### 4.4.1 Data Collection Requirements & Methods

Data was collected to meet the requirements of BOEM and NMFS as summarized in Table 1 of this report.

PSOs and PAM Operators collected data in handwritten notepads and on portable tablet devices during watches. During watch breaks and at the end of daylight hours, data was compiled in proprietary data forms on laptop computers and backed up on portable hard drives.

# 4.5 Mitigation Measures

The following mitigation actions were required for visual and acoustic detections of marine mammals and sea turtles, including CGG voluntary enhanced mitigation measures, on the survey:

- Establishment of BZ around acoustic arrays
  - 1500-meter BZ for all true whales (Rice's whale, Sperm whale, Kogia species and all beaked whales)
  - 1000-meter BZ for all other marine mammals and sea turtles
- Establishment of EZ around energy sources with operating frequencies below 200 kHz for operations
  - 1500-meter EZ for all true whales (Rice's whale, Sperm whale, Kogia species and all beaked whales)
  - 500-meter EZ for all other marine mammals and sea turtles
- CGG voluntary enhanced mitigation for the survey included a six to eight shot turtle pause implemented for any sea turtle within 100m of the active source, such that the turtle is greater than 200m from the source upon resumption of source activity.
- Search periods of 30 minutes, conducted visually and acoustically (daytime) or acoustically (all periods of reduced visibility, including night) prior to the initiation of the acoustic array from silence.
- If marine mammals or sea turtles were detected inside their respective BZ during the search period prior to the initiation of the sources, delays to the initiation of the sound sources were implemented until all animals had been observed exiting the BZ, or when the animals were not observed exiting, 15 minutes for small odontocetes and 30 minutes for all other marine mammals and sea turtles were implemented. All delays for acoustic-only detections were for 30 minutes.
- Shutdown of the active sources upon detection of marine mammals inside their respective EZ. Shutdown was not required for dolphins of the genera *Steno, Tursiops, Stenella,* and *Lagenodelphis*. In the event of an acoustic detection of dolphins inside the EZ, unless a visual observer or PAM Operator could confirm that the animals detected were not of one of the four shutdown-exempted genera listed above, the detection was assumed to have been of one of those genera, and no shutdown was required.

- Once the sound sources had been shutdown for a protected species detection, operations would resume with ramp-up following at least either all animals were observed exiting the exclusion zone, or when they were not observed exiting, 30 minutes had passed.
- Strike Avoidance and Vessel Separation Distances

The following strike avoidance procedures were implemented for detections of protected species in the survey area.

- Vessel operators must maintain a vigilant watch for all aquatic protected species. Vessels must slow down, stop their vessel, or alter course, as appropriate and regardless of vessel size, to avoid striking any protected species, including marine mammals, sea turtles, and ESA-listed fish species such as Gulf sturgeon, oceanic whitetip shark, and giant manta ray.
- When protected species are sighted while a vessel is underway, the vessel should take act avoid violating the relevant minimum separation distances listed below. If protected species are sighted within their relevant separation distance, the vessel should reduce speed and/or shift the engine to neutral, not engaging the engines until animals are clear of the area. Vessels were not required to shift into neutral for animals that voluntarily approach. For vessels limited in maneuverability, maintaining separation distances were not required if doing so would put the safety of crew or vessel at risk. The minimum separation distances are:
  - 500 meters: All baleen whales including the Rice's whale (formerly known as the Bryde's whale)
  - 100 meters: Sperm whales
  - 50 meters: All other marine mammals (including manatees), and sea turtles, and the ESA-listed fish species.
- Vessel speeds must be reduced to 10 kts or less when mother/calf pairs, pods, or large assemblages of any marine mammal are observed near a vessel.

# 4.6 Reporting

Reporting requirements of the BOEM Permit Area, NMFS LOA, and BO are outlined in Table 1. Both BOEM and NMFS require that monthly interim reports and a final survey report be prepared, detailing source operations, PSO/PAM effort, detection of protected species and any mitigation measures taken.

# 4.6.1 Injured or Dead Protected Species

Any injured or dead marine mammal or sea turtle observed either by a PSO on watch or by a crew member was required be reported to BOEM and NMFS as described in Table 1.

Reporting requirements included a phone notification to the NMFS Regional Stranding hotline as soon as practicably possible, made by either the Lead PSO or shore based PSO Provider, as communications permitted from the vessel.

In the event of an injured or dead protected species detection, the Lead PSO would also prepare a written report in accordance with NMFS standard reporting guidelines, using the template provided by BOEM in the permit, which would be submitted to the agencies.

# 4.6.2 Non-functioning PAM System During Source Activity

There were no PAM outage events during source activity that met the BO reporting requirements outlined in Table 1 of this report.

### 4.6.3 Monthly Interim Reports

RPS has prepared monthly interim reports to meet the BOEM permit, NMFS LOA, and NMFS BO report requirements outlined in Table 1 of this report. Interim reports for the *R/V Fulmar Explorer* were submitted on 01 March 2024, 01 April 2024, and 01 May 2024 and for the *R/V Oceanic Champion* on 01 February 2024, 01 March 2024, and 01 April 2024.

### 4.6.4 Final Report

RPS has prepared this technical report to meet the BOEM permit, NMFS LOA, and NMFS BO final report requirements outlined in Table 1 of this report. Each of the elements of the required final PSO report is provided in Table 1, referencing the section in this technical report where the element is addressed.

## 5 DATA RECORDS AND ANALYSIS METHODS

# 5.1 Operation Activity

PSOs and PAM Operators collected the operational status of regulated equipment each day that the equipment was deployed on the *R/V Fulmar Explorer* and *R/V Oceanic Champion*.

The R/V Fulmar Explorer and R/V Oceanic Champion recorded the start of line times and the end of line times for the equipment during acquisition. The vessel also recorded the status of the equipment while acquisition occurred by noting full power or shutdowns due to mitigation actions.

# **5.2** Monitoring Effort

PSOs and PAM Operators recorded monitoring effort by entering start of watch (SOW) and end of watch (EOW) times into data sheets where the vessel position and environmental data was also documented for that duration.

Total monitoring effort was calculated by summing the durations of each watch period. Where the monitoring effort entry did not also indicate the source status for that monitoring period, source data was cross referenced during analysis to calculate the duration of monitoring conducted while regulated sources were on and off.

Acoustic monitoring while the acoustic sources were silent included monitoring during 1 hour after source operations ceased and other recorded silent periods in which the PAM cable could remain deployed without interfering with operations.

Visual monitoring while the acoustic sources was silent included monitoring conducted during transit to/from survey site and any other recorded silent periods (extended line changes, brief sequence changes, mitigation action, equipment downtime, or weather standby time).

# 5.2.1 Summary of Environmental Conditions

Each PSO monitoring effort data form included environmental conditions present during that watch period. Environmental variables were recorded every 60 minutes, or when conditions changed. Beaufort Sea State was recorded for each monitoring period using the accepted scale (Table 8).

Table 8: Beaufort Sea State scale

Beau Numb	fort Description Der	Wave Height	Sea Conditions
0	Calm	0 m	Sea like a mirror
1	Light air	0–0.3 m	Ripples with appearance of scales are formed, without foam crests
2	Light breeze	0.3–0.6 m	Small wavelets still short but more pronounced; crests have a glassy appearance but do not break
3	Gentle breeze	0.6–1.2 m	Large wavelets; crests begin to break; foam of glassy appearance; perhaps scattered white horses
4	Moderate breeze	1–2 m	Small waves becoming longer; fairly frequent white horses
5	Fresh breeze	2–3 m	Moderate waves taking a more pronounced long form; many white horses are formed; chance of some spray
6	Strong breeze	3–4 m	Large waves begin to form; the white foam crests are more extensive everywhere; probably some spray

7	High wind	4–5.5 m	Sea heaps up and white foam from breaking waves begins to be blown in streaks along the direction of the wind; spindrift begins to be seen
8	Gale	5.5–7.5 m	Moderately high waves of greater length; edges of crests break into spindrift; foam is blown in well-marked streaks along the direction of the wind
9	Severe gale	7–10 m	High waves; dense streaks of foam along the direction of the wind; sea begins to roll; spray affects visibility
10	Storm	9–12.5 m	Very high waves with long overhanging crests; resulting foam in great patches is blown in dense white streaks along the direction of the wind; on the whole the surface of the sea takes on a white appearance; rolling of the sea becomes heavy; visibility affected
11	Violent storm	11.5–16 m	Exceptionally high waves; small- and medium-sized ships might be for a long time lost to view behind the waves; sea is covered with long white patches of foam; everywhere the edges of the wave crests are blown into foam; visibility affected
12	Hurricane force	>14 m	The air is filled with foam and spray; sea is completely white with driving spray; visibility very seriously affected

Sea swell heights observed during visual monitoring were gauged by PSOs in meters, assigned to one of three swell height categories (<2, 2-4, >4) and recorded for the *R/V Fulmar Explorer* and *R/V Oceanic Champion*. PSOs also recorded visibility during monitoring effort, in kilometers, where recorded values were selected from categories (>5, 2-5, 1-2, 0.5-1, 0.3-0.5, 0.1-0.3, 0.05-0.1, <0.05). Wind speed, wind direction, percentage of cloud cover, glare intensity and presence of/type of precipitation were other environmental conditions recorded during visual monitoring effort.

# 5.3 Visual Sightings of Protected Species

PSOs used standardized reporting forms provided by RPS to record all detections of marine mammals and sea turtles made during survey operations. These records were completed any time a sighting was made, regardless of distance, not just for detections where mitigation was implemented.

Sighting identification or detection event numbers were assigned chronologically for all protected species observed on the *R/V Fulmar Explorer* and *R/V Oceanic Champion* throughout the vessel's survey activity. A new detection number was assigned for a new species sighting or when enough time had passed between observations of animals of the same species such that PSOs could not be certain that they were observing the same animals previously documented. A standard duration of time was to be applied between observations: 15 minutes for delphinid and pinniped detections and 30 minutes for large whales and sea turtles. If there were multiple species in a single detection, the same sighting identification or detection event was used.

Protected species movement relative to the vessel and pace, as well as initial and subsequent behavior states, were recorded for each protected species sighting where standardized categories for each were provided as controlled fields in the provided data form.

# 5.3.1 Closest Point of Approach

All PSOs recorded closest point of approach (CPA) and the source status at the CPA.

### 5.3.2 Detection Rate

Detection rate was calculated using the number of protected species events per hour of monitoring effort, both visual and acoustic for all vessels. On the *R/V Fulmar Explorer* and *R/V Oceanic Champion*, when more than one PSO was on watch simultaneously, effort was not duplicated: one hour of monitoring effort by two PSOs consisted of one hour of effort for the purpose of detection rate calculations.

#### **Behavior and Behavior Change** 5.3.3

The PSO protected species detection template included an initial behavior and initial pace field for the detection. It included the direction of travel relative to the vessel at initial detection, pace, and direction of travel at final detection and other behaviors documented throughout the event. Where these data points were not included as specific entries in the data form, the information was sometimes available in a detection summary.

Protected species detection events were reviewed and categorized as having exhibited a change in behavior state or no observed change in behavior state.

The variables utilized to analyze change in behavior state are provided in Table 9.

Table 9: Change in behavior state analysis variables

Data Field	Variables	Analysis Method
Change in	Yes	<ul> <li>A detection narrative was provided that described a change.</li> <li>Initial and final pace were provided and were different.</li> <li>Initial and final direction of travel relative to vessel were provided and were different</li> </ul>
Change in Behavior	No	<ul> <li>If of the above criteria for an observed behavior change were satisfied, 'No change' was selected and detection data was then evaluated to determine whether no change was in fact observed or whether there was insufficient data provided to indicate whether a behavior change had been observed</li> </ul>
Behavior change description	Insufficient data	<ul> <li>Initial and final pace data fields were empty.</li> <li>Initial and final direction of travel relative fields were empty.</li> <li>No detection narrative was provided.</li> <li>No subsequent behaviors after initial behavior state were provided.</li> <li>Detection duration (difference between initial and final detection time) suggested that observations may have occurred that were not documented in the data form</li> </ul>
	Other direction change	<ul> <li>Any direction change that could not classified as moving away or approaching</li> </ul>
	Pace change	Any change in pace

#### 5.4 Monitoring Tools Efficacy and Comparisons Assessment

Visual monitoring was mostly conducted by unaided eye, where handheld reticle binoculars, big eye binoculars and DSLR cameras with zoom lenses were also used to confirm a sighting or assist in making a species identification. The comparison of the monitoring tools efficacy will be limited to the vessel that conducted monitoring of the different sound sources utilized during the survey.

#### 5.5 Mitigation Measures Implemented

Mitigation measures were implemented on the R/V Fulmar Explorer and R/V Oceanic Champion as previously described. The onboard PSO team communicated requested mitigation in real time to survey operators that controlled the operation of the regulated sound sources or to the vessel crew operating the vessel, depending on the type of action required. Communications were conducted over handheld radios or in person.

Page 21

Implemented mitigation actions were recorded on PSO data sheets in the detection data form and in the operations activity logs.

For each mitigation action, the mitigation downtime associated with that action was calculated. Mitigation downtime was the duration of the break in regulated source operations as required by the regulatory protocols: the duration of time that an animal was observed inside an EZ and any additional clearance time required before regulated sources could be activated. Mitigation downtime did not include any additional downtime that a survey operator needed to resume acquisition: additional vessel maneuvering time, time to deploy or calibrate equipment etc. Some detections included this additional downtime as a different field, production loss, but this variable was not recorded for every mitigation action taken.

# **5.6** Data Quality Control

The RPS data analysts reviewed all of the PSO data sets received from the *R/V Fulmar Explorer* and *R/V Oceanic Champion* conducted quality control as described in Table 10.

Table 10: Quality control editing performed by RPS on PSO datasets by data field

Data Type Data Field		Corrections Made
Monitoring	SOW / EOW	Times were corrected or added where error was evident, typically by inconsistency with adjacent times
Monitoring Effort	Daytime vs. Nighttime	<ul> <li>Failures to adjust time to UTC were corrected.</li> <li>Times were corrected when end of effort overlapped with start of subsequent effort</li> </ul>
Source Operations	Testing	<ul> <li>Testing status was not used as a separate category.</li> <li>Based on the survey days and monitoring effort times, testing was either added to the "on" status or not added to operations totals at all.</li> </ul>
Protected Species Detections	Position	<ul> <li>Positions that plotted out of place were corrected using effort positions of corresponding times, where available</li> <li>When positions could not be corrected and position was on land, detection was removed from detection plots</li> </ul>

### 6 RESULTS

This section of the report details sound source operations, protected species monitoring effort, environmental conditions during monitoring effort, detection data and distribution inside and outside the permit area during source operations and source silences.

The monitoring effort, source operations and protected species detections for the *R/V Fulmar Explorer* and *R/V Oceanic Champion* are also provided in excel datasets in Appendix I and letters of data certifications are provided in Appendix J.

# 6.1 Operation Activity

The survey operations began with each vessel conducting source calibrations in the survey area before proceeding to acquisition, according to the survey plan. Survey operations were briefly suspended when necessary for weather, equipment maintenance, vessel to vessel transfer operations, or port calls for provisions and crew change.

The dates of operation, total days of regulated source activity, and hours of regulated source operations (shown in decimal hours [hh.hh]) by the source vessels are provided in Table 11.

Table 11: Summary of regulated sound source operations on the source vessels

Vessel	Dates of Operation		Total Hours of Regulated Source Operations (hh.hh)
R/V Fulmar Explorer	10 February 2024 to 30 April 2024	39	711.05
R/V Oceanic Champion	29 January 2024 to 21 March 2024	52	957.98

The breakdown of source operations (shown in decimal hours [hh.hh]) by source status are provided in Table 12.

Table 12: Summary of seismic source operations broken down by source status on the source vessels

	R/V Fulmar Explorer	R/V Oceanic Champion	Total
Source Status	Duration (hh.hh)	Duration (hh.hh)	Duration (hh.hh)
Testing at Reduced Source Volume	03.97	16.58	20.55
Ramp-up	79.00	102.37	181.37
Full Volume while not Acquiring Production Data	32.43	39.98	72.41
Full volume while Acquiring Production Data	595.65	799.05	1394.70
Total Source Activity	711.05	957.98	1669.03

## **6.2** Monitoring Effort

Visual and acoustic monitoring effort for the *R/V Fulmar Explorer and R/V Oceanic Champion* during the survey is summarized in Table 13, shown by activity of the seismic sources and by the type of source utilized.

Table 13: Summary of monitoring effort, visual and acoustic, by vessel and by source activity status

Vessel and Type of Source Utilized	Source Equipment Active		Source Equipment Inactive		
	Duration (hh.hh)		Duration (hh.hh)		
	Visual	PAM	Visual	PAM	
R/V Fulmar Explorer Airguns	372.85	711.05	180.97	98.00	
R/V Oceanic Champion Airguns	489.30	957.98	191.65	179.54	

The combined total breakdown for visual only monitoring effort and concurrent visual and acoustic monitoring effort undertaken during day and night, according to source activity status, is provided for the *R/V Fulmar Explorer* and *R/V Oceanic Champion* in Table 14.

Table 14: Total monitoring effort, visual and acoustic, during day and night by airgun source activity status on the R/V Fulmar Explorer and R/V Oceanic Champion

	Day (hh.hh)			Night (hh	Night (hh.hh)		
Monitoring Effort	Total	Source Active	Source Inactive	Total	Source Active	Source Inactive	
Visual Monitoring Only	225.37	00.00	225.37	00.00	00.00	00.00	
Visual and Acoustic Monitoring	1009.40	862.15	147.25	00.00	00.00	00.00	
Acoustic Monitoring Only	00.00	00.00	00.00	937.16	806.88	130.28	
Total	1234.77	862.15	372.62	937.16	806.88	130.28	

### 6.3 Environmental Conditions

Environmental conditions can have an impact on the probability of detecting protected species in a survey area. The environmental conditions present during visual observations undertaken the survey were favorable to moderate.

Visibility was indicated in kilometers and recorded in one of eight categories (>5, 2-5, 1-2, 0.5-1, 0.3-0.5, 0.1-0.3, 0.05 to 0.1, and <0.05). The majority of monitoring effort 59% was conducted in conditions where visibility extended to greater than 5 kilometers, 40% of monitoring effort occurred while visibility was between 0.5 and 5 kilometers, and only 1% of monitoring effort was conducted while visibility extended to less than 0.5 kilometers. The duration of monitoring conducted at each visibility classification is provided in Table 15.

Table 15: Summary of visibility during visual monitoring effort on the R/V Oceanic Champion and R/V Fulmar Explorer

Min the title	R/V Fulmar Explorer	R/V Oceanic Champion	Total	Percent of Total Project	
Visibility	Duration (hh.hh)	Duration (hh.hh)	Duration (hh.hh)	%	
>5 km	330.02	394.28	724.30	59	
2 to 5 km	181.03	234.33	415.36	34	
1 to 2 km	17.88	27.92	45.80	4	
0.5 to 1 km	04.75	23.80	28.55	2	
0.3 to 0.5 km	00.42	00.00	00.42	<1	
0.1 to 0.3 km	2.02	00.00	02.02	<1	
0.05 to 0.1 km	2.98	00.62	03.60	<1	
<.05 km	14.72	00.00	14.72	1	
Total	553.82	680.95	1234.77	100	

Monitoring effort for the *R/V Fulmar Explorer* and *R/V Oceanic Champion* was conducted in Beaufort Sea States ranging from Level 1 to Level 8, however, a majority of the monitoring effort 54% accumulated in sea states at or below Level 3, which is considered favorable conditions for most protected species monitoring Table 16. Visual observations at Level 4 Beaufort Sea States or higher accounted for 46% of the total visual monitoring effort.

Table 16. Summary of Beaufort Sea State during visual monitoring during the survey

Beaufort Sea State	R/V Fulmar Explorer R/V Oceanic Champion		Total	Percent of Total Project
	Duration (hh.hh)	Duration (hh.hh)	Duration (hh.hh)	%
B1	04.52	15.40	19.92	2
B2	101.85	181.33	283.18	23
B3	146.30	209.48	355.78	29
B3 or Less	252.67	406.21	658.88	54
B4	149.05	172.82	321.87	26
B5	96.11	85.97	182.08	15
B6	38.32	03.43	41.75	3
B7	14.55	12.52	27.07	2
B8	03.12	00.00	03.12	<1
Total	553.82	680.95	1234.77	100

Monitoring effort was conducted in swell heights greater than 4 meters. However, most of the effort was conducted at swell heights below 2 meters, which accounted for 80% of the total monitoring effort Table 17.

Table 17. Summary of swell height during visual monitoring during the survey

Swell Height	R/V Fulmar Explorer	R/V Oceanic Champion	Total	Percent of Total Project
	Duration (hh.hh)	Duration (hh.hh)	Duration (hh.hh)	%
< 2 m	402.73	583.80	986.53	80
2 – 4 m	148.35	81.82	230.17	19
> 4 m	02.74	15.33	18.07	1
Total	553.82	680.95	1234.77	100

Precipitation may also obscure visibility and sea surface. However, light rain, heavy rain, haze and thin fog only attributed to 34% of the total visual effort Table 18. These conditions did not affect visibility to a point where operations had to be suspended.

Table 18. Summary of precipitation during visual monitoring during the survey

Precipitation	R/V Fulmar Explorer	R/V Oceanic Champion	Total	Percent of Total Project	
	Duration (hh.hh)	Duration (hh.hh)	Duration (hh.hh)	%	
Clear	293.05	522.82	815.87	66	
Light Rain	23.15	31.90	55.05	4	
Heavy Rain	05.68	06.62	12.30	1	
Thin Fog	0.50	20.10	20.60	2	
Haze	231.44	99.51	330.95	27	
Total	553.82	680.95	1234.77	100	

Glare may also obscure visibility and sea surface. For 34% of the survey, visibility was not affected by glare (Table 20). These conditions did not affect visibility to a point where operations had to be suspended.

Table 19. Summary of glare during visual monitoring during the survey

Glare	R/V Fulmar Explorer	R/V Oceanic Champion	Total	Percent of Total Project	
	Duration (hh.hh)	Duration (hh.hh)	Duration (hh.hh)	%	
None	196.05	224.62	420.67	34	
Mild	78.27	72.71	150.98	12	
Moderate	49.93	188.55	238.48	19	
Severe	229.57	195.07	424.64	35	
Total	553.82	680.95	1234.77	100	

#### 7 PROTECTED SPECIES OBSERVATION RESULTS

#### **Visual Sightings** 7.1

This section of the report summarizes visual sightings of protected species made during the survey. There were 16 protected species detections, both inside and outside the permit area, (n= 11 delphinid detections, n = 5 sea turtle detections). Detections consisted of five species of marine mammal species, three species of sea turtle, as well as unidentified dolphins and shelled sea turtles.

Of the 16 visual detections, 12 detection events (75%) were identified to the species level while the remaining four detection events (25%) were identified to family level or a higher taxonomic level (classified as unidentified delphinids or unidentified shelled sea turtles).

A table of all protected species sightings is provided as part of an excel datasheet attachment in Appendix I. Photographs of the identified protected species visually detected during the survey are provided in Appendix K. The distribution of protected species detections both inside and outside the permit area is provided in Appendix L.

Table 20 shows the total number of detection records and the number of individuals detected for each protected species during the survey. The locations of these detections, by group, can be found in Appendix L.

Table 20: Detection records collected for each protected species visually detected during the survey

Species	Total Number of Visual Detection Records	Total Number of Animals	
Atlantic Spotted Dolphin	1	7	
Bottlenose Dolphin	3	21	
Clymene Dolphin	1	3	
Pantropical Spotted Dolphin	3	35	
Spinner Dolphin	1	5	
Unidentified Dolphin	2	52	
Total Dolphins	11	123	
Green Sea Turtle	1	1	
Kemp's Ridley Sea Turtle	1	1	
Loggerhead Sea Turtle	1	1	
Unidentified Shelled Sea Turtle	2	2	
Total Sea Turtles	5	5	
Total Protected Species	16	128	

#### 7.1.1 **Detection and Distance Summaries**

The most commonly detected species was the pantropical spotted dolphin (two detections of 19 estimated individuals). The number of detection events, approximate number of animals observed, mean group sizes, mean distances from vessel at first detection, and detection rate for each protected species detected over the course of the survey are provided for dolphins in Table 21 and for sea turtles in Table 22.

Page 28

Unidetified dolphins accounted for the largest mean group size of 26.00 (Table 21).

Table 21: Detection summary of dolphins observed during the survey

Dolphins	Atlantic Spotted Dolphin	Bottlenose Dolphin	Clymene Dolphin	Pantropical Spotted Dolphin	Spinner Dolphin	Unidentified Dolphin
# of Detection Records	1	3	1	3	1	2
Estimated # of Individuals Detected	7	21	3	35	5	52
Mean Group Size	7.00	7.00	3.00	11.67	5.00	26.00
Mean Distance (m) at First Detection	20.00	233.33	100.00	53.33	75.00	825.00
Detection Rate	0.00081	0.00243	0.00081	0.00243	0.00081	0.00162

There were no visual sightings of whales during the survey.

There were three species of shelled sea turtles detected, as well as two detections of unidentified shelled sea turtles. The mean observed sea turtle group size was 1.00 as shown in Table 22.

Table 22: Detection summary of sea turtles observed during the survey

Sea Turtles		Kemp's Ridley Sea Turtle	Loggerhead Sea Turtle	Unidentified Shelled Sea Turtle
# of Detection Records	1	1	1	2
Estimated # of Individuals Detected	1	1	1	2
Mean Group Size	1.00	1.00	1.00	1.00
Mean Distance (m) at First Detection	60.00	300.00	20.00	85.00
Detection Rate	0.00081	0.00081	0.00081	0.00081

The difference between the closest observed approach of marine mammals to active sources, versus inactive sources were small, with distances generally closer for detections when the sources were inactive (Table 23).

Table 23: Average CPA of protected species to seismic sources or vessel, while active and inactive

	Source Deployed - Active		Source Deployed - Inactive		Source Not Deployed	
Species Detected	Number of Detections	0.000.100.	Number of Detections		Number of Detections	0.000
Atlantic Spotted Dolphin	-	-	-	-	1	5.00
Bottlenose Dolphin	-	-	-	-	3	52.00
Clymene Dolphin	-	-	-	-	1	30.00
Pantropical Spotted Dolphin	1	160.00	1	250.00	1	30.00
Spinner Dolphin	1	290.00	1	600.00	-	-
Unidentified Dolphin	2	750.00	-	-	-	-
Total Dolphins	4	487.50	2	425.00	6	36.83
Green Sea Turtle	-	-	1	80.00	_	-
Kemp's Ridley Sea Turtle	1	350.00	-	-	_	-
Loggerhead Sea Turtle	1	100.00	1	80.00	-	-
Unidentified Shelled Sea Turtle	1	100.00	1	90.00	1	100.00
Total Sea Turtles	3	183.33	3	83.33	1	100.00
Total Protected Species	7	357.14	5	220.00	7	45.86

Table 24: Detections that occurred while the sources were active

Species	Vessel	Visual Detection Number	Group Size	CPA to Active Source (m)	Behavior at Initial Detection	Animal(s) Pace at Initial Detection	Subsequent Behaviors Observed	Behavior at Final Detection	Animal(s) Pace at Final Detection
Pantropical Spotted Dolphin	R/V Fulmar Explorer	3	17	160.00	Swimming below surface, parallel in same direction as vessel	Moderate	Porpoising, surfacing, bow riding	Swimming away from vessel	Moderate
Unidentified Dolphin	R/V Fulmar Explorer	4	2	200.00	Swimming below surface, crossing ahead of vessel	Moderate	Porpoising, surfacing	Swimming below surface, crossing ahead of vessel	Moderate
Unidentified Dolphin	R/V Fulmar Explorer	7	50	1300.00	Breaching, parallel in the opposite direction as vessel	Vigorous	Fast travel	Fast travel, parallel in opposite direction as vessel	Vigorous
Spinner Dolphin	R/V Oceanic Champion	3	5	290.00	Porpoising in variable directions	Vigorous	Breaching / Jumping / Acrobatic behavior, swimming below surface, swimming	Swimming away from vessel	Moderate

<sup>\*</sup> Full detection narratives are provided in Excel data sheet

#### 7.2 **Acoustic Detection Summary**

There were 21 acoustic detections of marine mammals associated with the survey. All acoustic detections were of dolphins identified at the family level. There was one correlated visual and acoustic detection.

Screenshots of acoustically detected protected species during the survey are provided in Appendix M.

For all acoustic detections, the initial indication of detection was by visual detection of tonal sounds on a spectrogram.

Of the 21 acoustic detections for the survey, 16 occurred when the sources were active and 5 occurred while the sources were inactive (Table 25). All acoustic detections were made on the R/V Fulmar Explorer and R/V Oceanic Champion.

Table 25: Acoustic detections and source activity during the survey

	R/V Fulmar Explorer	R/V Oceanic Champion
# of Detection Records	17	4
Number of detections while Source was Active	15	1
Number of detections while Source was Inactive	2	3
Detection Rate	0.01494	0.00352

#### 7.3 **Protected Species Incident Reporting**

There was one observation of a dead protected species during the survey. The observation was reported to the NMFS stranding hotline and consisted of one dead Kemp's ridley sea turtle. For the detection event, the PSOs concluded that there were no indication the animal's injuries were related to the survey operations.

The protected species incident is summarized below, and the report that was provided to BOEM and NMFS is included in Appendix N.

On 07 February 2024 at 15:55 UTC, marine debris was spotted off the port side bow 300 meters from the Oceanic Champion, at a bearing of 270 degrees. A picture of the debris was taken to further inspect what it was. Once the image was zoomed a deceased Kemp's Ridley sea turtle was seen entangled in the debris. No movement was seen from the turtle to indicate it was alive. The turtle had discolorations on its body to further indicate it was not alive. No vessel strike avoidance maneuver was implemented as was not within the separation distance. No source mitigation was required.

#### 7.4 **Summary of Mitigation Measures Implemented**

#### Mitigation for Sound Exposure from Survey Equipment 7.4.1

Requisite mitigation actions for protected species detected during the survey were requested by PSOs/PAM Operators and implemented by source operators. For the R/V Fulmar Explorer and R/V Oceanic Champion, there were six delays to initiate source activity for protected species detections, there were two voluntary turtle pauses implemented, and there was one shutdown (Table 26). Mitigation actions were from both visual and acoustic detections.

Page 32

BOEM OCS PERMIT L23-025 CGG INCEPTION 4D OBN SURVEY PROTECTED SPECIES OBSERVER REPORT | Final V2 | 15 August 2024

rpsgroup.com

Table 26: Summary of mitigation actions implemented on the R/V Fulmar Explorer and R/V Oceanic Champion

	Dolph	Dolphins		Sea Turtles		All Species	
Mitigation Action	No.	Mitigation Downtime (hh.hh)	No.	Mitigation Downtime (hh.hh)	No.	Mitigation Downtime (hh.hh)	
Delay to Initiation of Source	5	06.63	1	0.67	6	07.30	
Voluntary Turtle Pause	-	-	2	0.07	2	00.07	
Shutdown of Active Source	1	0.67	-	-	1	00.67	
All Mitigation Actions	6	07.30	3	00.74	9	08.04	

# 7.4.2 Mitigation for Strike Avoidance

There were eight strike avoidance mitigation for vessel or towed equipment interactions with protected species required during this survey. The mitigation actions are summarized in Table 26 for the *R/V Fulmar Explorer* and Table 27 for *R/V Oceanic Champion*.

Table 27: Summary of protected species detections occurring inside the species/species group specific separation distances for *R/V Fulmar Explorer* 

Date	Visual Detection Number	Species	Number of Animals	CPA to Vessel (m)	Strike Avoidance Maneuver
14 February 2024	01	Green sea turtle	1	20.00	Maintained speed, kept course
26 February 2024	03	Pantropical spotted dolphin	17	5.00	Maintained speed
02 March 2024	04	Unidentified dolphin	2	40.00	Maintained speed, kept course
06 March 2024	06	Loggerhead se turtle	1	20.00	Maintained speed, kept course
19 March 2024	08	Atlantic spotted dolphin	7	5.00	Maintained speed, kept course
29 April 2024	12	Bottlenose dolphin	12	5.00	Maintained speed
29 April 2024	13	Pantropical spotted dolphin	16	1.00	Maintained speed

Table 28: Summary of protected species detections occurring inside the species/species group specific separation distances for *R/V Oceanic Champion* 

Date	Visual Detection Number	Species	Number of Animals	CPA to Vessel (m)	Strike Avoidance Maneuver
27 January 2024	01	Bottlenose dolphin	6	1.00	Speed reduction

## 8 SUMMARY

## 8.1 Interpretation of the Results

Most of the marine mammal and sea turtle species that were detected during the survey were species that occur commonly in the Gulf of Mexico and that are regularly observed by PSOs and PAM Operators during survey activities. Each species detected was observed within its predicted range with no species encounters occurring outside of that species normal range.

For the marine mammal species groups (all except spinner dolphins), the distance at initial detection and at closest approach was greater when the regulated sound sources were on, but the sample sizes were still too small to be statistically significant. No behaviors were documented that suggested adverse impacts had occurred to any protected species encountered as a result of the survey activities undertaken.

# 8.2 Monitoring Efficacy and Comparison Assessment

During the survey, two different monitoring methods were used to detect protected species. Each method is discussed in Section 4 Mitigation and Monitoring Methods

- 1. Daytime unaided eye where PSOs made regular and frequent sweeps of the surrounding area with reticle binoculars and/or big-eye reticle binoculars.
- 2. PAM, which was used both day and night.

Table 29 breaks down monitoring effort by protected species detections and the detection rate for each monitoring method on both source vessels in 24-hour operations.

Table 29: Monitoring effort, protected species detections and detection rate for each monitoring method

	Visual Monitoring	PAM
Monitoring Effort (hh.hh)	1234.77	1946.57
Number of Marine Mammal Detections	11	21
Detection Rate	0.00891	0.01079
Number of Sea Turtle Detections	5	-
Detection Rate	0.00405	-

#### 8.2.1 Effectiveness of PAM

PAM had lower detection rate compared to visual monitoring, which is not usual for PAM systems deployed on industry vessels where many factors can limit the efficacy of the system.

- The deployment configuration of a towed hydrophone cable is limited by vessel specific
  features such as the presence of thrusters and propeller because the PAM Operator must
  identify a safe location for deployment of the cable where entanglement risk for the cable is
  low.
- Vessel noise from the propellers occurs in the low-frequency range and at high decibel levels and has the potential to mask marine mammal vocalizations, especially those of large

mysticete whales that produce calls that overlap in frequency with this vessel noise. Additional masking may occur from the vessel itself, especially for animals like dolphins that will frequently approach the front of the vessel and ride at the surface, where their highly directional vocalizations can be blocked by the hull.

Additionally, PAM detections are limited to vocalizing marine mammals where many species exhibit highly variable vocalizing behavior that changes depending on behavior state, social structure factors and age and gender. Environmental conditions can also limit the efficacy of PAM where increased background noise could result in masking of vocalizations that overlap in frequency with the noise.

Despite the limitations that exist with PAM systems, there was one daytime acoustic detection made during the survey that was not accompanied by a visual sighting of the marine mammals, so this monitoring method enabled the detection of marine mammals that would otherwise not have been detected visually.

# 8.3 Effectiveness of Monitoring and Mitigation

In order to minimize the potential impacts to marine mammals and sea turtles, PSOs and PAM Operators assigned to all the survey vessels were prepared to implement mitigation measures whenever protected species were detected approaching, entering, or within the designated exclusion/buffer zones. Mitigation actions for airgun sources were implemented successfully during nine detection events. PSOs and PAM Operators searched the exclusion zones prior to activation of sound sources and survey crew confirmed that exclusion zones were clear prior to initiating operations. Airgun sources were initiated gradually, in ramp-up format whenever multiple airguns would be active simultaneously.

Strike avoidance maneuvering was implemented during eight detection events.

There was one sighting of a dead protected species during the survey.

Visual and acoustic observations yielded a total 36 protected species detections and included marine mammals and sea turtles. PSOs and PAM Operators likely did not detect all animals present; however, it is highly unlikely that protected species were not detected inside the exclusion and buffer zones while the sources were active, especially since zones were relatively small and PSOs were equipped with multiple tools to augment visual monitoring. The environmental conditions present during monitoring were generally good for detecting protected species, especially inside the exclusion and buffer zones.

The monitoring and mitigation measures required by the GOM BO and the survey permit appear to have been an effective means to protecting the marine species encountered during survey operations.

# 9 LITERATURE CITED

Bureau of Ocean Energy Management (BOEM) Permit

United States Fish and Wildlife Service (USFWS). 2019. Marine Mammal Protection Act (MMPA). 16 U.S.C.

National Marine Fisheries Service (NMFS) Endangered Species Act Section 7 Biological Opinion. Biological Opinion of the Federally Regulated Oil and Gas Survey Activities in the Gulf of Mexico. 2020. Appendix A & C.

# **Appendix A: BOEM Permit, LOA, NMFS Biological**Opinion



# United States Department of the Interior

#### BUREAU OF OCEAN ENERGY MANAGEMENT

Gulf of Mexico Regional Office 1201 Elmwood Park Blvd New Orleans, Louisiana 70123-2394

#### ELECTRONIC MAIL - RETURN RECEIPT REQUESTED

12/22/23

CGG Services (US), Inc. Attention: Mr. Alain Viau 10300 Town Park Drive Houston, TX 77072

Dear Mr. Viau:

Your request for a program modification for OCS Permit L23-025 received November 29, 2023, has been approved. Modification 01 approves the change in contractor, node type, and acquisition vessels, as described in the attached request letter. Magseis Fairfield will conduct operations for CGG Services (US), Inc. within the previously approved permit area.

CGG Services (US), Inc. and its contractor are required to follow all requirements and mitigations as listed in Attachment A of the originally approved OCS Permit L23-025 and all subsequent approved program modifications. Furthermore, any conditions stated in the applicable Letter of Authorization issued by the National Marine Fisheries Service must also be followed. **BOEM** must be advised immediately upon the completion of the survey.

If you have any questions, please call Goh Sakulpitakphon at (504) 736-5731 (tanaporn.sakulpitakphon@boem.gov) or the Office of Resource Evaluation, Data Acquisition and Special Projects Unit at (504) 736-3231 (GGPermitsGOMR@boem.gov).

Sincerely,

TEREE CAMPBELL Date: 2023.12.22 08:21:35 -06'00'

Digitally signed by TEREE CAMPBELL

For Carlos Alonso Resource Studies Section Chief Gulf of Mexico Office Office of Resource Evaluation

ATTACHMENT A December 22, 2023

#### **Conditions of Approval**

1. COMPLIANCE WITH BIOLOGICAL OPINION TERMS AND CONDITIONS AND REASONABLE AND PRUDENT MEASURES: This approval is conditioned upon compliance with the Reasonable and Prudent Measures and implementing Terms and Conditions of the Biological Opinion issued by the National Marine Fisheries Service on March 13, 2020, and the amendment issued on April 26, 2021. This includes mitigation, particularly any appendices to Terms and Conditions applicable to the plan, as well as record-keeping and reporting sufficient to allow BOEM and BSEE to comply with reporting and monitoring requirements under the BiOp; and any additional reporting required by BOEM or BSEE developed as a result of BiOp implementation. The NMFS Biological Opinion may be found here: (<a href="https://www.fisheries.noaa.gov/resource/document/biological-opinion-federally-regulated-oil-and-gas-program-activities-gulf-mexico">https://www.fisheries.noaa.gov/resource/document/appendices-biological-opinion-federally-regulated-oil-and-gas-program-gulf-mexico</a>). The amendment provided updates to Appendices A, C and I which may be found here: <a href="https://repository.library.noaa.gov/view/noaa/29355">https://repository.library.noaa.gov/view/noaa/29355</a>.

- NOTIFICATION OF INTENTION TO TRANSIT RICE'S WHALE AREA CONDITION OF APPROVAL (COA): Operators or their recognized representative must notify the Bureau of Ocean Energy Management (BOEM) or Bureau of Safety and Environmental Enforcement (BSEE) as appropriate of their intention to transit through the Rice's (formerly Bryde's in 2020 Biological Opinion and subsequent amendment) whale area (from 100- to 400- meter isobaths from 87.5° W to 27.5° N as described in the species' status review plus an additional 10 km around that area) (see figure below) when this transit is associated with either an initial plan/application or as part of a change to an existing plan/application when either vessel route and/or support base changes. If proposing to transit through any portion of the Rice's whale area, the BOEM Permit/Plan holder shall submit their notification to transit and concurrence to fulfil the reporting requirements as stated below to BOEM/BSEE (protectedspecies@boem.gov and protectedspecies@bsee.gov). In the case of a post-approval change in vessel route or change in a support base, your intention to transit through the Rice's whale area should be made by contacting the BOEM or BSEE Point of Contact for the most recent applicable permit or application. Please be advised that changes to the use of a support base may trigger a revised plan (e.g., 30 CFR § 550.283), revised application, or modified permit (for geological and geophysical [G&G] activities). You will be required to follow the requirements defined below as originally outlined (as Bryde's whale) in the 2020 Biological Opinion and April 2021 Amendment to the Incidental Take Statement and Revised Appendices issued by the National Marine Fisheries Service (NMFS). Note these conditions of approval refer to the species as the Rice's whale (*Balaenoptera ricei*). Until 2021, the species was known as Bryde's whale (Balaenoptera edeni).
  - 1. Vessel operators and crews must maintain a vigilant watch for Rice's whales and slow down, stop their vessel, or alter course, as appropriate and regardless of vessel size, to avoid striking any Rice's whale. Visual observers monitoring the 500 m vessel strike avoidance zone for Rice's whales can be either third-party observers or crew members (e.g., captain), but crew members responsible for these duties must be provided sufficient training to distinguish aquatic protected species to broad taxonomic groups, as well as those specific species detailed further below. If the species is indistinguishable, then operators should assume it is a Rice's whale and act accordingly (see below).

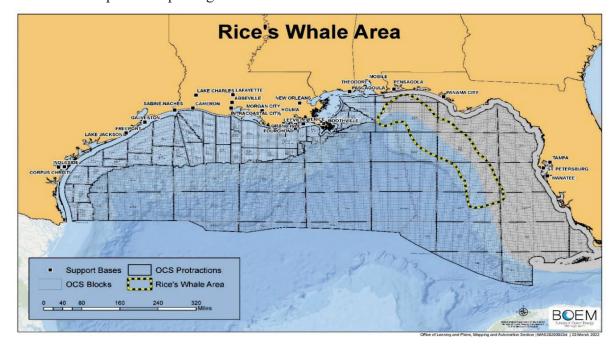


- 2. If transiting within the Rice's whale area (figure below), operators must notify BOEM and/or BSEE of their plans prior to transit and include what port is used for mobilization and demobilization and explain why the transit is necessary. If an unavoidable emergency transit through this area occurs (i.e., safety of the vessel or crew is in doubt or the safety of life at sea is in question), it must be reported immediately after the emergency is over and must include all required information referenced herein. After completing transit through the Rice's whale area, you must prepare a report of transit describing the time the vessel entered and departed the Rice's whale area, any Rice's whale sightings or interactions (e.g., vessel avoidance) that occurred during transit, and any other marine mammal sightings or interactions. Minimum reporting information is described below:
  - i. The plan, permit or other BOEM or BSEE number used to identify the activity;
  - ii. Automatic Identification System (AIS), if available;
  - iii. Time and date vessel entered and exited the Rice's whale area;
  - iv. Time, date, water depth, and location (latitude/longitude) of the first sighting of the animal;
  - v. Name, type, and call sign of the vessel in which the sighting occurred;
  - vi. Species identification (if known) or description of the animal involved;
  - vii. Approximate size of animal (if known);
  - viii. Condition of the animal during the event and any observed injury / behavior (if known);
    - ix. Photographs or video footage of the animal, if available;
    - x. General narrative and timeline describing the events that took place;
  - xi. Time and date vessel departed Rice's whale area;
  - xii. Trackline (e.g., time, location, and speed) of vessel while within Rice's whale area; and
  - xiii. Environmental conditions, including Beaufort Sea State (BSS) and any other relevant weather conditions including cloud cover, fog, sun glare, and overall visibility to the horizon.
- 3. Upon conclusion of transit, operators must submit reports to <u>protectedspecies@boem.gov</u> and <u>protectedspecies@bsee.gov</u> within 24 hours of transit through the Rice's whale area. The title of the email should include "Transit through Rice's Whale Area."
- 4. All vessels, regardless of size, must observe a 10-knot, year-round speed restriction in the Rice's whale area during daylight hours. The only exception to the 10-knot vessel speed restriction would be when observing the speed restriction would cause the safety of the vessel or crew to be in doubt or the safety of life at sea to be in question.

- 5. All vessels must maintain a minimum separation distance of 500 m from Rice's whales. If a whale is observed but cannot be confirmed as a species other than a Rice's whale, the vessel operator must assume that it is a Rice's whale and take appropriate action.
- 6. All vessels 65 feet or greater associated with oil and gas activity (e.g., source vessels, chase vessels, supply vessels) must have a functioning Automatic Identification System (AIS) onboard and operating at all times as required by the U.S. Coast Guard. If the U.S. Coast Guard does not require AIS for the vessel, it is strongly encouraged. At minimum, the reporting (as specified within this COA) must be followed and include trackline (e.g., time, location, and speed) data.
- 7. No transit is permissible at nighttime or during low visibility conditions (e.g., BSS 4 or greater) except for emergencies (i.e., when the safety of the vessel or crew would otherwise be in doubt or the safety of life at sea is in question).
- 8. If an operator while operating within the Rice's whale area
  - i. Exceeds the 10-knot vessel speed,
  - ii. Does not maintain a 500 m minimum separation distance from a Rice's whale, and/or
  - iii. Conducts transit during nighttime or during low visibility conditions (e.g., BSS 4 or greater),

the operator must notify BSEE and BOEM by emailing protectedspecies@bsee.gov and <a href="mailto:protectedspecies@boem.gov">protectedspecies@boem.gov</a> within 24 hours. The notification must be reported as a separate and distinct notification to the transit report with the title "Transit Deviation" in the subject line. The notification must provide a detailed explanation as to why the Transit Deviation occurred.

9. This COA does not remove or alter the need to comply with any other applicable regulatory or legal requirements with respect to vessel operations, including as outlined in the amended Appendix C - Gulf of Mexico Vessel Strike Avoidance and Injured/Dead Aquatic Protected Species Reporting Protocols.



- 3. **SEISMIC SURVEY OPERATION, MONITORING, AND REPORTING GUIDELINES**: The applicant will follow the guidance provided under Appendix A: Seismic Survey Mitigation and Protected Species Observer Protocols found in the Biological Opinion amendment issued by the National Marine Fisheries Service on April 26, 2021. The guidance can be accessed on NOAA Fisheries internet website at https://repository.library.noaa.gov/view/noaa/29355.
- 4. MARINE TRASH AND DEBRIS AWARENESS AND ELIMINATION: The applicant will follow the guidance provided under Appendix B. Gulf of Mexico Marine Trash and Debris Awareness and Elimination Survey Protocols found in the Biological Opinion issued by the National Marine Fisheries Service on March 13, 2020. The guidance can be accessed on NOAA Fisheries internet website at <a href="https://www.fisheries.noaa.gov/resource/document/appendices-biological-opinion-federally-regulated-oil-and-gas-program-gulf-mexico">https://www.fisheries.noaa.gov/resource/document/appendices-biological-opinion-federally-regulated-oil-and-gas-program-gulf-mexico</a>.
- 5. VESSEL-STRIKE AVOIDANCE/REPORTING: The applicant will follow the protocols provided under Appendix C. Gulf of Mexico Vessel Strike Avoidance and Injured/Dead Aquatic Protected Species Reporting Protocols found in the Biological Opinion amendment issued by the National Marine Fisheries Service on April 26, 2021. The guidance can be accessed on the NOAA Fisheries internet site at <a href="https://repository.library.noaa.gov/view/noaa/29355">https://repository.library.noaa.gov/view/noaa/29355</a>.
- 6. **SEA TURTLE RESUSCITATION GUIDELINES**: The applicant will follow the guidance provided under Appendix J. Sea Turtle Handling and Resuscitation Guidelines found in the Biological Opinion issued by the National Marine Fisheries Service on March 13, 2020. The guidance can be accessed on the NOAA Fisheries internet site at <a href="https://www.fisheries.noaa.gov/resource/document/appendices-biological-opinion-federally-regulated-oil-and-gas-program-gulf-mexico">https://www.fisheries.noaa.gov/resource/document/appendices-biological-opinion-federally-regulated-oil-and-gas-program-gulf-mexico</a>.
- 7. SLACK-LINE PRECAUTIONS CONDITION OF APPROVAL: If operations require the use of flexible, small diameter (< 2 inch) lines to support operations (with or without divers), operators/contractors must reduce the slack in the lines, except for human safety considerations, to prevent accidental entanglement of protected species (i.e. species protected under the Endangered Species Act [ESA] and/or Marine Mammal Protection Act [MMPA]). This requirement includes tether lines attached to remotely operated equipment. The requirements below must be followed for any activities entailing use of flexible, small diameter lines that will not remain continuously taut, except when complying with these requirements would put the safety of divers, crew, or the vessel at risk:
  - Operators must utilize tensioning tools and/or other appropriate procedures to reduce unnecessary looseness in the lines and/or potential looping;
  - The lines must remain taut, as long as additional safety risks are not created by this action;
  - A line tender must be present at all times during dive operations and must monitor the line(s) the entire time a diver is in the water; and
  - Should the line tender and/or diver become aware of an entanglement of an individual protected species, the reporting requirements described in the *Reporting Requirements* COA must be followed as soon as safety permits.
- 8. REPORTING REQUIREMENTS CONDITION OF APPROVAL: Review of your proposed activities identified use of equipment that has the potential for entanglement and/or entrapment of protected species (i.e. species protected under the Endangered Species Act [ESA] and/or Marine Mammal Protection Act [MMPA]) that could be present during operations. In case of entrapment, procedures and measures for reporting are dependent upon the situation at hand. These requirements replace those specific to dead and injured species reporting in respective sections of Appendix A (insofar as they relate to geophysical surveys) and Appendix C of the 2020 Biological Opinion on the Bureau of Ocean Energy Management's Oil and Gas Program Activities in the Gulf of Mexico.

#### **Incidents Requiring Immediate Reporting**

Certain scenarios or incidents require immediate reporting to Federal agencies; these are described below:

Should any of the following occur at any time, **immediate reporting** of the incident is required after personnel and/or diver safety is ensured:

• Entanglement or entrapment of a protected species (i.e., an animal is entangled in a line or cannot or does not leave a moon pool of its own volition).

- Injury of a protected species (e.g., the animal appears injured or lethargic).
- Interaction, or contact with equipment by a protected species.
- Any observation of a leatherback sea turtle within a moon pool (regardless of whether
  it appears injured, or an interaction with equipment or entanglement/entrapment is
  observed).
- 1. As soon as personnel and/or diver safety is ensured, report the incident to National Marine Fisheries Service (NMFS) by contacting the appropriate expert for 24-hr response. If you do not receive an immediate response, you must keep trying until contact is made. Any failed attempts should be documented. Contact information for reporting is as follows:
  - a. Marine mammals: contact Southeast Region's Marine Mammal Stranding Hotline at 1-877-433-8299.
  - b. Sea turtles: contact Brian Stacy, Veterinary Medical Officer at 352-283-3370. If unable to reach Brian Stacy, contact Lyndsey Howell at 301-310-3061. This includes the immediate reporting of any observation of a leatherback sea turtle within a moon pool.
  - c. Other protected species (e.g., giant manta ray, oceanic whitetip shark, or Gulf sturgeon): contact the ESA Section 7 biologist at 301-427-8413 (nmfs.psoreview@noaa.gov) and report all incidents to takereport.nmfs@noaa.gov.
  - d. Minimum reporting information is described below:
    - i. Time, date, water depth, and location (latitude/longitude) of the first discovery of the animal;
    - ii. Name, type, and call sign of the vessel in which the event occurred;
    - iii. Equipment being utilized at time of observation;
    - iv. Species identification (if known) or description of the animal involved;
    - v. Approximate size of animal;
    - vi. Condition of the animal during the event and any observed injury / behavior;
    - vii. Photographs or video footage of the animal, only if able; and
    - viii. General narrative and timeline describing the events that took place.
- 2. After the appropriate contact(s) have been made for guidance/assistance as described in 1 above, you may call BSEE at 985-722-7902 (24 hours/day) for questions or additional guidance on recovery assistance needs (if still required) and continued monitoring requirements. You may also contact this number if you do not receive a timely response from the appropriate contact(s) listed in 1. above.
  - a) Minimum post-incident reporting includes all information described above (under 1.d.i-viii) in addition to the following:
    - i. NMFS liaison or stranding hotline that was contacted for assistance;
    - ii. For moon pool observations or interactions:
      - Size and location of moon pool within vessel (e.g., hull door or no hull door);

- Whether activities in the moon pool were halted or changed upon observation of the animal; and
- Whether the animal remains in the pool at the time of the report, or if not, the time/date the animal was last observed.

#### Reporting of Observations of Protected Species within an Enclosed Moon Pool

If a protected species is observed within an enclosed moon pool and does not demonstrate any signs of distress or injury or an inability to leave the moon pool of its own volition, measures described in this section must be followed (only in cases where they do not jeopardize human safety). Although this particular situation may not require immediate assistance and reporting as described under *Incidents Requiring Immediate Reporting* (see above), a protected species could potentially become disoriented with their surroundings and may not be able to leave the enclosed moon pool of their own volition. In order for operations requiring use of a moon pool to continue, the following reporting measures must be followed:

Within 24 hours of any observation, and daily after that for as long as an individual protected species remains within a moon pool (i.e., in cases where an ESA listed species has entered a moon pool but entrapment or injury has not been observed), the following information must be reported to BSEE (protectedspecies@bsee.gov) and BOEM (protectedspecies@boem.gov):

- 1. For an initial report, all information described under 1.d.i-viii above should be included.
- 2. For subsequent daily reports:
  - a. Describe the animal's status to include external body condition (e.g., note any injuries or noticeable features), behaviors (e.g., floating at surface, chasing fish, diving, lethargic, etc.), and movement (e.g., has the animal left the moon pool and returned on multiple occasions?);
  - b. Description of current moon pool activities, if the animal is in the moon pool (e.g., drilling, preparation for demobilization, etc.);
  - c. Description of planned activities in the immediate future related to vessel movement or deployment of equipment;
  - d. Any additional photographs or video footage of the animal, if possible;
  - e. Guidance received and followed from NMFS liaison or stranding hotline that was contacted for assistance:
  - f. Whether activities in the moon pool were halted or changed upon observation of the animal; and
  - g. Whether the animal remains in the pool at the time of the report, or if not, the time/date the animal was last observed.
- 9. MOON POOL MONITORING CONDITION OF APPROVAL: A moon pool has been identified during review of your plan submittal. The requirements below must be followed for any activities entailing use of the moon pool, except under circumstances when complying with these requirements would put the safety of the vessel or crew at risk. If any protected species (i.e. species protected under the Endangered Species Act [ESA] and/or Marine Mammal Protection Act [MMPA]) is detected in the moon pool, you are required to follow the

appropriate procedures described in the Reporting Requirements condition of approval (COA) in your plan approval.

Application of these measures includes, but is not limited to, dive support vessels, service vessels, pipelaying vessels, drillships, floating platforms (e.g., SPAR), mobile offshore drilling units, and other facilities with enclosed moon pools (e.g., well in the hull of a vessel, with or without a door).

#### General Requirements

- Where the moon pools have hull doors, the operator(s) should keep the doors closed as much as reasonably practicable when no activity is occurring within the moon pool, unless the safety of crew or vessel require otherwise. This will prevent protected species from entering the confined area during periods of non-activity.
- Use of a moon pool requires regular monitoring while open to the water column and if a vessel is not underway. Regular monitoring means 24-hour video monitoring with hourly recurring checks for at least five minutes of the video feed, or hourly recurring visual checks of the moon pool for at least five minutes by a dedicated crew observer with no other tasks during that short visual check.
- If water conditions are such that observers are unable to see within a meter of the surface, operations requiring the lowering or retrieval of equipment through the moon pool must be conducted at a rate that will minimize potential harm to protected species.

#### Closure of the Hull Door

- Should the moon pool have a hull door that can be closed, then prior to and following closure, the moon pool must be monitored continuously by a dedicated crew observer with no other tasks to ensure that no individual protected species is present in the moon pool area. If visibility is not clear to the hull door from above (e.g., turbidity or low light), 30 minutes of monitoring is required prior to hull door closure.
- If a protected species is observed in the moon pool prior to closure of the hull door, the hull door must not be closed, except for human safety considerations. Once the observed animal leaves the moon pool, the operator may commence closure. If the observed animal remains in the moon pool after closure, contact NMFS or BSEE prior to the closure of the hull doors according to reporting requirements (see Reporting Requirements COA under Reporting of Observations of Protected Species within an Enclosed Moon Pool).

#### Movement of the Vessel (no hull door) and Equipment Deployment/Retrieval

- Prior to movement of the vessel and/or deployment/retrieval of equipment, the moon pool must be monitored continuously for a minimum of 30 minutes, by a dedicated crew observer with no other tasks, to ensure no individual protected species is present in the moon pool area.
- If a protected species is observed in the moon pool prior to movement of the vessel, the vessel must not be moved and equipment must not be deployed or retrieved, except for human safety considerations. If the observed animal leaves the moon pool, the operator may commence activities. If the observed animal remains in the moon pool contact BSEE prior to planned movement of the vessel according to reporting requirements (see *Reporting Requirements* COA under *Reporting of Observations of Protected Species within an Enclosed Moon Pool*.

- Should a protected species be observed in a moon pool prior to activity commencement (including lowering or retrieval of equipment), recovery of the animal or other actions specific to the scenario may be required to prevent interaction with the animal. If protected species are observed during activity, only reporting is required (see *Reporting Requirements* COA). Operators must not take such action except at the direction of, and after contact with, NMFS (see *Reporting Requirements* COA).
- 10. Non-Recurring Mitigation Benthic Communities: BOEM review of geophysical activities proposed in L23-025 Mod 1 identified confirmed and potential sensitive sessile benthic resources within the proposed node area. According to NTL 2009-G40, the minimum separation distance for bottom disturbing activities is 76 m (250 ft) from any sensitive sessile benthic community (e.g., deepwater coral, chemosynthetic tube worms). Based on the methods described in the application, BOEM authorizes the applicant to deploy nodes with less than 76 m (250 ft) avoidance of high-density deepwater benthic communities contingent upon the applicant adhering to the mitigations described below:
  - 1. All seafloor disturbances, including nodes, cables, and ROV, must remain a minimum of 5 m (16 ft) from all sensitive sessile benthic communities.
  - 2. The contractor must photograph the seabed within a 10 m (33 ft) radius of any node placed within 76 m (250 ft) of a BOEM anomaly (June 2019 dataset, see link below). Photographs of each such location shall be taken: Pre-node deployment, post-node deployment, and post-node retrieval. The photos shall clearly show the geographic location of each node.
  - 3. If any sessile benthic communities are present at a proposed node location, a new site that allows compliance with the above requirements shall be selected.
  - 4. The contractor must provide an as-placed GIS shapefile of actual OBN locations to demonstrate compliance. Submit the required photographs and shapefile to the BOEM Regional Supervisor, Office of Resource Evaluation, Data Acquisition and Special Projects Unit, within 90 calendar days after you complete the G&G activity.

Refer to the following BOEM site for GIS data layers of known 3D seismic water bottom anomalies: https://www.boem.gov/Seismic-Water-Bottom-Anomalies-Map-Gallery/

The following feature classes have a high probability of supporting sensitive sessile benthic organisms and shall be avoided unless visual inspection and photographic data confirm an absence of high-density deepwater benthic communities:

- 1. Anomaly patchreefs (Shallow Water)
- 2. Anomaly confirmed patchreefs (Shallow Water)
- 3. Seep anomaly positives
- 4. Seep anomaly positives possible oil
- 5. Seep anomaly positives confirmed oil
- 6. Seep anomaly positives confirmed gas
- 7. Seep anomaly confirmed corals
- 8. Seep anomaly confirmed organisms
- 9. Seep anomaly confirmed hydrate
- 10. Seep anomaly confirmed carbonate

- 11. Anomaly Cretaceous
- 12. Anomaly Cretaceous talus
- 11. Non-Recurring Mitigation For The Protection of Potential Archaeological Resources: This review indicates that at least 31 potential archaeological targets exist within the area of proposed remotely operated vehicle (ROV), 3D seismic, and Pressure Inverted Echo Sounder (PIES) operations within the Federal waters of the Outer Continental Shelf (OCS). The target locations will require avoidance as listed in the appended avoidance table. No operations may be conducted within the avoidance boundary listed in the table. Your accuracy margin-of-error for placement locations should be added to the listed avoidance boundary, to ensure that the area is adequately avoided. If operations fall within currently proposed avoidance boundaries, these locations must either be relocated outside of the avoidance boundaries or removed from the operational design. Alternatively, if you can visually confirm that the target is not a potential archaeological site, further avoidance will not be necessary. Guidance for conducting a visual survey is provided below.

Significant portions of the project area within the OCS have received either limited or no previous archaeological survey. These areas could contain additional archaeological materials that may be impacted by the proposed operations. All ROV operations must avoid impacting archaeological resources with the tether. One option is to use an ROV Tether Management System (TMS) to minimize entanglement risk and mitigate unnecessary seafloor contact. A second option would be to manually reduce slack in the tether during dive operations. Other options can be used if they are sufficient to actively avoid impacting archaeological sites, but they will need prior review and approval with BOEM archaeology. If you choose to develop your own tether management solution, email <a href="mailto:archaeology@boem.gov">archaeology@boem.gov</a> noting your application number in the subject line of the email.

If the applicant discovers human-made debris that appears to indicate the presence of a shipwreck (e.g., a sonar image or visual confirmation of an iron, steel, or wooden hull, wooden timbers, anchors, concentrations of human-made objects, such as bottles or ceramics, piles of ballast rock, aircraft wreckage or remains) within or adjacent to the area during the proposed survey operations, the applicant will be required to immediately halt operations, take steps to ensure that the site is not disturbed in any way, and contact the BOEM Regional Supervisor of the Office of Environment within 48-hours of its discovery. The applicant must cease all operations within 1,000 feet (305 meters) of the site until the Regional Director instructs them on what steps must be taken to assess the site's potential historic significance and what steps must be taken to protect it. If an ROV impacts any submerged object, the applicant must also submit a report detailing each instance of this activity. This report should include the coordinates of the impact (to DGPS accuracy), a description of the submerged object, any damage that may have resulted from the OBN-PIES placement or retrieval operations, and any photographic and/or video imagery that is collected. The applicant must also submit a copy of any data collected as a result of these investigations.

Following the completion of fieldwork, the applicant must submit as-placed plats, at a scale of 1-inch = 1,000 ft, of all cores relative to the listed target and the avoidance boundary. If remote-sensing survey data is collected for any reason during the course of this project (i.e., side-scan sonar, sector-scan sonar, multi-beam bathymetry, or magnetometer), the applicant must submit copies of these data to BOEM.

#### Guidance for conducting an ROV investigation for target clearance

If the applicant chooses to investigate the target(s) with an ROV, the applicant should collect enough video data to determine if it is a cultural resource (e.g., a sonar image or visual confirmation of an iron, steel, or wooden hull, wooden timbers, anchors, concentrations of human-made objects, such as bottles or ceramics, piles of ballast rock, aircraft wreckage or remains). If the target appears to be a cultural resource as described above, the applicant should document as best as possible the horizontal and vertical extents of the wreck and any associated debris fields. The applicant shall not physically impact the site in any way or remove any artifacts. If the target appears to be a shipwreck or a potential shipwreck, the applicant must continue to avoid it but may reduce the avoidance radius to a minimum of 100 ft from the primary wreck site and any visible debris. If the target is conclusively not a shipwreck, no further avoidance is necessary. All ROV video collected at the target must be submitted to BOEM at the conclusion of fieldwork.

Please direct any questions or correspondence pertaining to these requirements to Mr. Scott Sorset at (504) 736-2999 or by emailing archaeology@boem.gov.

12. MILITARY WARNING AREA COORDINATION: Our review indicates that the routes to be taken by boats in support of your proposed activities are within Military Warning Area W-92 (see BOEM Internet website at <a href="http://www.boem.gov/Environmental-Stewardship/Environmental-Studies/Gulf-of-Mexico-Region/MWA\_boundaries-pdf.aspx">http://www.boem.gov/Environmental-Stewardship/Environmental-Studies/Gulf-of-Mexico-Region/MWA\_boundaries-pdf.aspx</a> for a map of the areas). You shall contact the appropriate individual military command headquarters concerning the control of electromagnetic emissions and use of boats in each of the areas before commencing your operations.

Reference: <a href="http://www.boem.gov/Environmental-Stewardship/Environmental-Studies/Gulf-of-Mexico-Region/Military-Contacts-pdf.aspx">http://www.boem.gov/Environmental-Stewardship/Environmental-Studies/Gulf-of-Mexico-Region/Military-Contacts-pdf.aspx</a> for a list of the contacts.

#### **Archaeological Avoidances**

LATITUDE (NAD 1027)	LONCITUDE (NAD 1027)	MAIN AVOID ET
LATITUDE (NAD 1927)	LONGITUDE (NAD 1927)	MIN_AVOID_FT
26.882132650	-91.563371130	300
26.368104220	-91.255147710	300
26.177652150	-91.414658630	500
26.233629740	-91.304047950	250
26.373116110	-91.342851930	300
26.850858160	-91.595121850	300
26.497785770	-90.774443780	500
26.410704910	-91.374300240	300
26.365083420	-91.370915890	300
26.373116108	-91.342851926	300
26.704562296	-91.538336093	500
26.693931642	-91.540014129	250

26.691889422	-91.538909854	250
26.688822308	-91.530145339	500
26.921850463	-91.470100682	300
26.882150717	-91.563237216	300
26.470552699	-90.850050488	1600
26.928212660	-90.869828217	500
26.895558439	-90.839762102	500
26.164164675	-91.455047737	200
26.939242576	-90.761107977	300
26.575612983	-91.250085022	1000
26.697820000	-91.348229000	1000
26.512588060	-91.124718350	1000
26.616513770	-91.108744060	1000
26.617052450	-91.109114730	1000
26.630849610	-91.102881700	150
26.764822710	-91.130701130	300
27.21901512150	-91.14414215090	1000
26.74555969240	-91.52787780760	1000
26.69883155820	-91.34822845460	1000

#### **Additional Conditions of Approval:**

- 1. Man-made structure(s) such as pipeline(s) or other potential hazard(s) may be located in the permitted work area; therefore, prior to performing operations that involve seafloor disturbance (e.g., coring), take precautions in accordance with Notice to Lessees and Operators No. 2008-G05, Section VI.B, Shallow Hazards Program (see the BOEM website at: <a href="http://www.boem.gov/Regulations/Notices-To-Lessees/2008/08-g05.aspx">http://www.boem.gov/Regulations/Notices-To-Lessees/2008/08-g05.aspx</a>).
- 2. If you conduct activities that could disturb the seafloor in an Ordnance Dumping Area (see the BOEM website at: <a href="https://www.boem.gov/Ordnance-Dumping-Areas/">https://www.boem.gov/Ordnance-Dumping-Areas/</a> for a map), exercise caution, since this area might contain old ordnance, including unexploded shells and depth charges, dumped before 1970. In addition, the U.S. Air Force has released an undeterminable amount of unexploded ordnance in Water Test Areas 1 through 5 (most of the Eastern Planning Area of the GOM).
- 3. If you discover any site, structure, or object of potential archaeological significance (i.e., cannot be definitively identified as modern debris or refuse) while conducting operations, the provisions of 30 CFR 250.194(c) and NTL 2005-G07, (Archaeological Resource Surveys and Reports) require you to immediately halt operations within 1,000 feet of the area of discovery and report this discovery to the Regional Supervisor (RS) of the Office of Environment (OE) within 48 hours. Every reasonable effort must be taken to preserve the archaeological resource from damage until the RS of OE has told you how to protect it.

- 4. Comply with the provisions of NTL 2009-G39, Biologically-Sensitive Underwater Features and Areas, effective January 27, 2010, (see the BOEM website at: <a href="https://www.boem.gov/Regulations/Notices-To-Lessees/2009/09-G39.aspx">https://www.boem.gov/Regulations/Notices-To-Lessees/2009/09-G39.aspx</a>). If you conduct activities near an identified biologically sensitive topographic features (see the specific list at <a href="https://www.boem.gov/Environmental-Stewardship/Environmental-Studies/Gulf-of-Mexico-Region/topoblocks-pdf.aspx">https://www.boem.gov/Environmental-Stewardship/Environmental-Studies/Gulf-of-Mexico-Region/topomap-pdf.aspx</a> for a map of all three features), the following measures apply:
  - a. Ensure you do not anchor or otherwise disturb the seafloor within 152 meters (500 feet) of a designated "No Activity Zone." Information on the activities that disturbed the seafloor within 305 meters (1,000 feet) of the "No Activity Zone" of a biologically sensitive topographic feature shall be submitted to BOEM (see "d" below.)
  - b. Do not anchor or otherwise disturb the seafloor within 30 meters (100 feet) of any identified pinnacles or other hard bottoms that have a vertical relief of eight feet or more. Information on the activities that disturbed the seafloor within 61 meters (200 feet) of pinnacles in the "Pinnacle Trend" Area shall be submitted to BOEM (see "d" below.)
  - c. Do not anchor or otherwise disturb the seafloor near any identified live bottom low relief features. Information on the activities that disturbed the seafloor within 30 meters (100 feet) of live bottom low relief features in the Live Bottom "Low Relief" Area shall be submitted to BOEM (see "d" below.)
  - d. Within 90 calendar days of completing activities, submit information regarding seafloor disturbances to BOEM New Orleans Office Data Acquisition and Special Project Unit (see page 5 of these "Protective Measures" for the address) a PDF map and the appropriate shape files to reproduce the map, showing the location of the seafloor disturbance relative to these features.
- 5. If you conduct activities in water depths 300 meters (984 feet) or greater, make sure that you do not anchor, use anchor chains, wire, ropes, or cables, or otherwise disturb the seafloor within 76 meters (250 feet) of any features or areas that could support deep water sessile benthic communities. Refer to NTL No. 2009-G40, Deepwater Chemosynthetic Communities, effective January 27, 2010 (see the BOEM website at: <a href="http://www.boem.gov/Regulations/Notices-To-Lessees/2009/09-G40.aspx">http://www.boem.gov/Regulations/Notices-To-Lessees/2009/09-G40.aspx</a>). Also, refer to the BOEM website for GIS data layers of known 3D seismic water bottom anomalies at <a href="https://www.boem.gov/Seismic-Water-Bottom-Anomalies-Map-Gallery/">https://www.boem.gov/Seismic-Water-Bottom-Anomalies-Map-Gallery/</a>.

The following feature classes have a high probability of supporting sensitive sessile benthic organisms and shall be avoided unless visual inspection and photographic data confirm an absence of high-density deepwater benthic communities:

- 13. Anomaly patchreefs (Shallow Water)
- 14. Anomaly confirmed patchreefs (Shallow Water)
- 15. Seep anomaly positives

- 16. Seep\_anomaly\_positives\_possible\_oil
- 17. Seep anomaly positives confirmed oil
- 18. Seep\_anomaly\_positives\_confirmed\_gas
- 19. Seep anomaly confirmed corals
- 20. Seep anomaly confirmed organisms
- 21. Seep anomaly confirmed hydrate
- 22. Seep anomaly confirmed carbonate
- 23. Anomaly Cretaceous
- 24. Anomaly\_Cretaceous\_talus

Within 90 calendar days after completing activities that disturbed the seafloor within 152 meters (500 feet) of features or areas that could support high-density chemosynthetic communities, submit to the BOEM New Orleans Office Data Acquisition and Special Project Unit (see page 5 of these "Protective Measures" for the address) a PDF map and the appropriate shape files to reproduce the map, showing the location of the seafloor disturbance relative to these features

- 6. Comply with the provisions of NTL 2009-G39, Biologically-Sensitive Underwater Features and Areas of the Gulf of Mexico, effective January 27, 2010, (see the BOEM website at: <a href="http://www.boem.gov/Regulations/Notices-To-Lessees/2009/09-G39.aspx">http://www.boem.gov/Regulations/Notices-To-Lessees/2009/09-G39.aspx</a>). If you discover any high-relief topographic feature with a relief greater than eight (8) feet while conducting activities, report the discovery to the BOEM New Orleans Office Regional Director. Make sure you do not anchor on or otherwise disturb such a feature. Within 90 calendar days after completing an activity that disturbed the seafloor within 30 meters (100 feet) of such a feature, submit to the BOEM New Orleans Office Data Acquisition and Special Project Unit (see page 5 of these "Protective Measures" for the address) a map at a scale of 1 inch = 1,000 feet with DGPS accuracy, showing the location of the seafloor disturbance relative to the feature.
- 7. Before you conduct activities that could disturb the seafloor within 254 meters (1,000 feet) of a Texas artificial reef site or artificial reef permit area, within 152 meters (500 feet) of a Louisiana artificial reef site or artificial reef permit area, or could disturb the seafloor within a General Permit Area established by the States of Texas, Alabama or Florida for the placement of artificial reef material, contact the appropriate State reef management agency. See the BOEM websites at: <a href="http://www.boem.gov/Environmental-Stewardship/Environmental-Studies/Gulf-of-Mexico-Region/artreefmap.aspx">http://www.boem.gov/Environmental-Studies/Gulf-of-Mexico-Region/artreefmap.aspx</a> for a map and <a href="http://www.boem.gov/Environmental-Studies/Gulf-of-Mexico-Region/artreefcontacts-pdf.aspx">http://www.boem.gov/Environmental-Studies/Gulf-of-Mexico-Region/artreefcontacts-pdf.aspx</a> for State contacts.
- 8. If you conduct activities within the boundaries of the Flower Gardens National Marine Sanctuary (Flower Gardens Banks and Stetson Bank), exercise caution to ensure that such activities do not endanger any other users of the Sanctuary. See the BOEM website at: <a href="http://www.boem.gov/Environmental-Stewardship/Environmental-Studies/Gulf-of-Mexico-Region/FGNMSmap-pdf.aspx">http://www.boem.gov/Environmental-Stewardship/Environmental-Studies/Gulf-of-Mexico-Region/FGNMSmap-pdf.aspx</a> for map. Additionally, activities involve moving the marker buoys at the Sanctuary, contact Mr. G. P. Schmahl, the current Sanctuary Manager,

for instructions. See the BOEM website at: <a href="http://www.boem.gov/Environmental-Stewardship/Environmental-Studies/Gulf-of-Mexico-Region/FGNMScontacts-pdf.aspx">http://www.boem.gov/Environmental-Studies/Gulf-of-Mexico-Region/FGNMScontacts-pdf.aspx</a> for the locations of the Flower Gardens' marker buoys.

- 9. If your proposed activities will involve using boats from a port located south of the Suwannee River mouth in Florida, make sure that you adhere to the following manatee protection plan:
  - a. Advise your personnel of the possibility of the presence of manatees in the inland and coastal waters of Florida in the Eastern Gulf of Mexico.
  - b. Advise your personnel that there are civil and criminal penalties for harming, harassing, or killing manatees, which are protected under the Endangered Species Act, the Marine Mammal Protection Act, and the Florida Manatee Sanctuary Act of 1978.
  - c. Advise your vessel operators to (1) use the deeper ship channels to the maximum extent possible; (2) avoid collisions with manatees and to stay within the existing channels; and (3) obey all speed restrictions and travel at "no wake/idle" speeds at all times while operating in shallow water or in channels where the draft of the vessel provides less than four (4) feet of clearance. (Areas of manatee concentrations have been identified and speed limit signs have been erected in accordance with Federal, State, and local regulations.)
  - d. While vessels are berthed in port, advise your vessel operators to use fenders between the dock and the vessel and/or between adjacent vessels berthed side-by-side. Make sure that the fenders have a minimum clearance of three feet when compressed between the dock and the vessel
  - e. Ensure that your vessel operators keep logs detailing any sighting of, collision with, damage to, or death of manatees that occur while you conduct an ancillary activity. If a mishap involving a manatee should occur, make sure that the vessel operator immediately calls the "Manatee Hotline" ((888) 404-3922), and the U.S. Fish and Wildlife Service, Jacksonville Field Office ((904) 232-2580) for north Florida or the U.S. Fish and Wildlife Service, Vero Beach Ecosystem Office ((772) 562-3909) for South Florida.
  - f. Within 60 calendar days after completing the activity, submit a report summarizing all manatee incidents and sightings to the Florida Marine Research Institute, Florida Fish and Wildlife Conservation Commission, 100 Eighth Avenue SE, St. Petersburg, FL 33701-5095; and to the U.S. Fish and Wildlife Service, 6620 Southpoint Drive South, Suite 310, Jacksonville, FL 32216-0958, for north Florida, or to the U.S. Fish and Wildlife Service, 1339 20th Street, Vero Beach, Florida 32960-3559, for south Florida.
- 10. The Magnuson-Stevens Fisheries Conservation and Management Act (see 50 CFR 600.725) prohibits the use of explosives to take reef fish in the Exclusive Economic Zone.

Therefore, if your activities involve the use of explosives, and the explosions result in stunned or killed fish, do not take such fish on board your vessels. If you do, you could be charged by the National Oceanic and Atmospheric Administration Fisheries Service (NOAA Fisheries Service) with a violation of the aforementioned Act. If you have any questions, contact NOAA Fisheries Service, Office for Law Enforcement, Southeast Division, at (727) 824-5344.

- 11. When operations extend south of approximately 26 degrees north latitude in the Western Gulf of Mexico or 24 degrees to 25 degrees north latitude in the Eastern Gulf of Mexico (the 200-nautical mile provisional maritime also called the Exclusive Economic Zone Conservation Zone Limit), notify the Department of State: Ms. Roberta Barnes, Room 2665, OES/OPA, Department of State, Director, Office of Ocean and Polar Affairs, Washington, D.C., 20520, at (202) 647-0240 or barnesrm@state.gov.
- 12. As part of the requirements of 30 CFR 551.6(a), if any operation under this Permit and Agreement is to be conducted in a leased area, the Permittee shall take all necessary precautions to avoid interference with operations on the lease and damage of existing structures and facilities. The lessee (or operator) of the leased area will be notified, in writing, before the Permittee enters the leased area, or commences operations, and a copy of the notification will be sent to the Regional Supervisor executing this Permit Agreement.
- 13. (a) Solid or liquid explosives shall not be used, except pursuant to written authorization from the Regional Supervisor. Requests of the use of such explosives must be in writing, giving the size of charges to be used, the depth at which they are to be detonated, and the specific precautionary methods proposed for the protection of fish, oysters, shrimp, and other natural resources. The use of explosives represents a may affect situation under Section 7 of the Endangered Species Act of 1973, as amended.
  - (b) The following provisions are made applicable when geophysical exploration on the Outer Continental Shelf using explosives is approved:
    - i. Each explosive charge will be permanently identified by markings so that unexploded charges may be positively traced to the Permittee and to the specific field party of the Permittee responsible for the explosive charge
    - ii. The placing of explosive charges on the seafloor is prohibited. No explosive charges shall be detonated nearer to the seafloor than five (5) feet (1.52 meters).
    - iii. No explosive shall be discharged within 1,000 feet (304.8 meters) of any boat not involved in the survey.
- 14. Any serious accident, personal injury, or loss of property shall be immediately reported to the Regional Supervisor of Resource Evaluation.
- 15. All pipes, buoys, and other markers used in connection with seismic work shall be properly flagged and lighted according to the navigation rules of the U.S. Corps of Engineers and the U.S. Coast Guard.



Date: 29 November 2023

Bureau of Ocean Energy Management, Regulation and Enforcement Gulf of Mexico, OCS Region 1021 Elmwood Park Blvd. New Orleans, LA 70123-2394

Attn: Goh Sakulpitakphon

**RE: Request for Permit Modifications** 

**BOEM Permit: L23-025** 

Survey: WR OBN Phase 1

Area of Operation: Walker Ridge

CGG requests permit modifications to BOEM Permit L23-025 for the proposed service contractor, node type, and acquisition vessels.

CGG will be using Magseis Fairfield ASA as Service Company. They are located at: TGS 10451 Clay Road Houston, TX

Contact is: Jermichael Braxton (Jermichael.braxton@tgs.com) +1 346 400 3682.

Magseis Fairfiled will be deploying MASS III Nodes. I have attached a description of the node.

The vessels being used will be: Source vessels - Sanco Sword and Fulmar Explorer. Node Handler - Olympic Artemis. Support Vessel - Marianne-G.

Muhael A Whitchead

The Olympic Artemis does have a moon pool. The moon pool is sealed shut and will not be used.

Should there be any questions concerning this operation, please contact me at +1 832 351 1603 or Alain Viau at +1 832 351 8610.

Sincerely,

CGG Services (US) Inc.

Michael Whitehead

CGG Services (US) Inc.

**Technical Operations Manager** 



# **MASS III**



# **Typical Node Specifications**

#### **Seismic Data Channels:**

4

#### **ADC** Resolution:

32 bits (31 + sign)

#### Sample Interval:

0.5, 1.0, 2.0, 4.0 ms

#### **Preamplifier Gain steps**

1, 2, 4, 8, 16, 32, 64 (0 dB to 36 dB in 6 dB steps)

#### **Anti-Alias Filter**

Digital Decimation Filter 206.5 Hz @ 2 ms, (82.6% of Nyquist) (360 dB/octave) SINC/FIR Linear Phase

#### **Low Cut Filter**

Geophone: Out Hydrophone: 2 Hz (6 dB/octave)

#### **Internal memory**

128 - 256 GB

#### **Operating Temperature Range**

- 10°C to + 60°C

#### **Operating Life**

Up to 150 days

#### **Acquisition Channel**

@ 2 ms sample interval, 25°C, 14 Hz, internal test

#### **Total Harmonic Distortion**

< - 111 dB @ 0 dB Gain

#### **Equivalent Input RMS Noise**

Geophone:

 $\pm~0.0507~\mu\text{m/s}$  @ 0 dB Gain Hydrophone:

± 0.9759 μBar @ 0 dB Gain

#### Maximum Peak Input Signal

Geophone:

 $\pm$  1.6066 \* 10<sup>5</sup>  $\mu$ m/s @ 0 dB Gain Hydrophone:

± 3.0898 \* 106 μBar @ 0 dB Gain

#### **Dynamic Range**

127 dB @ 0 dB Gain

#### Gain Accuracy

0.50 %

#### **Timing Accuracy**

 $\pm \ 1 \text{ms}$  - corrected post-acquisition

#### **Self Test Features**

Offset and noise test
Geophone connection test
Hydrophone connection test
Total Harmonic Distortion test
Internal clock check
Upload data integrity (CRC)

#### Sensors

Geophone:

3 orthogonal, omnidirectional, 14 Hz 375 Ohm, 70% damped 15.56 V/m/s

#### Hydrophone:

2 Hz - 30 kHz

- 201 dB re: 1V/μPa (8.9 V/Bar)

#### **Orientation - Tilt**

Inclinometer ± 1.5°

#### **Orientation - Azimuth**

Magnetic Field Logger  $\pm 5^{\circ}$  (at latitudes within  $\pm 50^{\circ}$  of the Equator)

#### **Node Physical**

#### Weight:

8.04 kg in air 4.28 kg in water

#### Dimensions:

Length 26.46 cm Width 18.4 cm Height 9.2 cm

Operating Depth: 3000 m



# ROV Work Instructions for Node Deployment and Recovery

**Olympic Artemis** 

This document contains proprietary information and must not be copied or otherwise used without the written permission of Oceaneering.

#### **DOCUMENT OWNER**

**Operations Manager** 

#### **REVISION HISTORY**

Revision	Prepared by	Approved by	Date Approved



REVISIO	N DETAILS		
Revision	Change Details		
1 PURPOSE			42
SCOPE			4 3
DEFINITION	IS		5 4
REFERENC	ES		5 5 SAFETY
		6 6	PROCEDURE
		76.1RO\	/ Picture Naming
		7 6.2 ROV Node	e Deployment
Instructions		8 6.3 ROV Node R	Recovery
Instructions		8	-
6.4 HS	L Loading/Unloading		9



# 1 PURPOSE

The purpose of this document is to describe the ROV-related scope of work for the successful completion of node deployment and recovery operations.

# 2 SCOPE

The scope of work shall be completed by Mill 208/211 aboard the Olympic Artemis.



# 3 **DEFINITIONS**

HSE Health Safety Environment

HSL High Speed Loader

JSEA Job Safety Environmental Analysis

LOTO Lockout/Tagout

MOC Management of Change
ROV Remotely Operated Vehicle
TMS Tether Management System

## 4 REFERENCES

Document Number Document Title

D-0739662 Dead Sub Recovery

WW-ROV-OPR-SOP-0012 Management of Change Policy



#### 5 SAFETY

Oceaneering's first measure of success for all operations is HSE performance. The health and safety of all personnel, along with proper care and consideration of equipment and the environment, is Oceaneering's number one priority during all phases of the project and shall not be compromised.

This procedure provides special WARNING and CAUTION notices about specific instructions that present risk of injury to personnel and/or damage to equipment. Where applicable, the WARNING and CAUTION notices also include instructions that may help to minimize or eliminate the risk of bodily injury or equipment damage.

The WARNING and CAUTION notices are presented and defined as follows:



**WARNING!!** 

Warnings precede the instruction(s) to which they apply and indicate a **risk of injury to personnel**.



CAUTION

Cautions precede the instruction(s) to which they apply and indicate a **risk of** damage to equipment.

The fact that no WARNINGS or CAUTIONS are given for any specific instruction does not mean that there are no safety risks involved. WORK SAFELY AT ALL TIMES.

Oceaneering's **Life Saving Rules (LSRs)** are defined as specific actions or behaviours that are required from all Oceaneering employees. These rules are to be considered prior to the beginning of each task to ensure the safety of all involved personnel.




Life Saving Rules (LSRs)



#### 6 PROCEDURE

#### 6.1

- 1. Create a Folder with the Current date using the format provided: DDMMYYYY (e.g. 05042019)
- 2. Place only one image per node category (e.g., one pre-deployment photo per node, one deployment photo per node, one retrieval photo per node).
- 3. Name the files according to the standard (pre, dep or ret) , followed by LINE and STATION (e.g., pre 90051001, dep 90051001, ret 90051002).





Name: pre\_30412961 (Line and Station)

Name: dep\_90071025



- No extra spaces on File name.
- No comma between line and Station.
- DDMMYYYY: day, month, year.
- AREA PHOTO: Pre deployment photo is to show the seafloor. The area where the node will be placed, not the water column.
- DEP and RET photos: the node ID needs to be clearly visible.

Name: ret\_12345678 (Line and Station)

# **ROV Picture Naming**

Figure 1: File naming examples

# 6.2 ROV Node Deployment Instructions



- 1. Using dome camera, obtain visual of node ID number.
  - · Fairfield will verbally confirm Node ID, and deployment ready status.
- 2. Fly to pre-plot location on survey screen, for node placement.
- On arrival, take snapshot of seafloor where Node will be placed.
  - Ensure no benthic life forms present in vicinity.

**NOTE:** For any node(s) placed within 76 m (250 ft.) of a BOEM anomaly, ensure the following images of the seabed (taken within a 10 m [33 ft.] radius of the node placement) are captured: o Pre-node deployment; o Post-node retrieval.

If in doubt, confer with Magseis Fairfield representatives.

- 4. Position node as close to center of deployment location as possible in accordance with current project specifications. Call time on bottom for survey to begin fix.
- 5. Remove confirmed node from skid with ROV sticky foot tool and place on seafloor.
  - Node may be "staged" on sticky foot upon approach, however it must be kept over the skid to
    prevent loss in the event of sticky foot failure.
  - If a slope of the seafloor is noticed, ensure you press the node in the mud prior to releasing it to prevent it from sliding away.
- 6. Take a snapshot of node on bottom with ID number visible.
- 7. Call out picture taken and wait for survey to say it is OK to move.
- 8. When coming off bottom call out time.
- 9. Repeat for next node.

#### 6.3 ROV Node Recovery Instructions

- 1. Fly to node location on survey screen.
- 2. On arrival, take overview snapshot of seafloor with node to be recovered.
  - Node ID number not necessary in photo.
- 3. Call time on bottom for survey to begin fix.
- 4. Recover node to skid using sticky foot.
- 5. Call time off bottom for survey to complete fix.



- 6. Using dome camera, obtain visual of node ID number.
  - · Fairfield will verbally confirm retrieved status.
- 7. Repeat for next Node.

#### 6.4 HSL Loading/Unloading

- 1. Lower HSL to no more than 200 meters off bottom or in accordance with current project specifications.
  - Monitor the ROV umbilicals with sonar and survey to avoid contact/entanglement.
- 2. Mil 208/Mil 211 docks into the lower cassette first when loading nodes from HSL and upper cassette first when unloading nodes to HSL.
- 3. HSL take command and loads/unloads Nodes.
- 4. HSL Recovered to surface to unload or reload nodes.
  - Monitor ROV umbilicals with sonar and survey to avoid contact/entanglement.

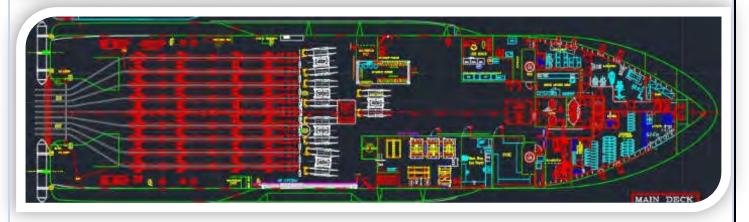


**SEISMIC SOURCE DP2 VESSEL** 

# **FULMAR EXPLORER**











#### MESSROOM AND RECREATION AREA

Messroom

28 seats eating area with high quality furniture and equipment

Large sitting area with three sofas , chairs and large TV

Recreational room 2 Sitting area with two sofas and TV















#### OFFICES AND MEETING ROOMS

Large client office

4 working desks and conference table

Small client office

2 working desk and small meeting table

Helideck briefing room 30 seats meeting room

Sick bay

Instrument room 8 working desks , large working chart Very large Client Office table and a reception area in front

Fully equipped as per flag requirements



























#### LAUNDRY ROOMS AND GYM

Female Changing room

6 lockers and toilet/bathroom

Changing room

45 lockers and

Dirty mess

tollet/bathroom

Seating/waiting area for personnel with working clothes

GYM

Very well equipped for cardio and weights lifting



General		
Name:	Fulmar Explorer	
Flag:	Cyprus	
Call Sign:	5BKQ5; IMO	
Built:	2009	
Owner:	SeaBird Exploration Vessels Ltd	
Classification:	$\square$ 1A1 SF COMF-V(3) HELDEK-S E0 DYNPOS-AUTR CLEAN DK (+)	
LOA:	80.35 metres	
Beam:	19 m / 21.2m	
Draft:	6.10 metres	
Gross Tonnage:	5061	
Net Tonnage:	1519	
Machinery & propulsion		
Main Engines / Generators:	4 x 1820 kW 1 x 410 kW harbour generator	
	1 x 100 kW emergency generator	
Propulsion:	2 X 2600 kW steerable azimuth thrusters 1 X 880 kW azimuth thruster	
Bow Thruster:	1 x 800 kW	
Fuel & fresh water		
Fuel capacity:	1200 m3 MGO	
Endurance:	Cruising: 90 days Production: 70 days	
Fresh water capacity:	600m <sup>3</sup>	
Freshwater maker:	abt 15m³/day	
Speed & consumption		
Full speed:	16 kts - 28-34 m3/24hrs	
Transit (eco speed:)	11 kts - 12-15 m3/24hrs	
Production (source):	4.5kts - 12-15m3/24 hrs	
Ni		
Navigation		
Gyro Compass	3 x Anschutz STD 22	
Radar	1 x X-Band Raytheon Anschutz 1 x S-Band Raytheon Anschutz	
Autopilot	1 x Anschutz NP 2015	
ECDIS	2 x Raytheon Pathfinder ST MK 2	
AIS	1 x SAAB R4 Navtex 1 x JRC NCR-333	

Speedlog	1 x Skipper SB-60-SA	
Echosounder	1 x Skipper GDS102 1 x Simrad/ EA600 18 kHz & 200 kHz	
DPS	1 x Kongsberg Seatex /DPS 200 1 x Kongsberg Seatex /DPS 132	
DGPS	1 x Kongsberg Seatex / DGPS 464	
ADCP	Nortek AWAC 400kHZ	
DP SYSTEM		
DP system	Kongsberg K-Pos DP2	
Position reference systems	1 x DPS 132; 1 x DPS 200; 1 x DGPS Seatex 464; 1 x Hipap 500	
Seismic Steering autopilot	Kongsberg C-joy MK2	
Communication		
Satcom	2 x Sealink Vsat C Band	
MF/HF	1 x Thrane & Thrane / CU5100	
VHF	2 x Sailor RT5020 VHF DSC 3 x Sailor C4900	
Inmarsat C	2 x Sailor 3606 (Thrane & Thrane)	
Inmarsat F77	1 x Sailor Inmarsat fleet 77	
EPIRB-AUTO	1 x Mcmurdo G5 EPIRB-TRON 1 x Tron 40S	
Helicopter VHF	2 x Jotron TR810 Heli-Beacon 1 x TS Radion Beacon TS1B 410 kHz	
SART	2 x Jotron-Tron SART 9 GHz	
GMDDS	3 x Jotron portable VFH / Tron TR20	
Helideck	D 21m / 12.8 t	
Video Monitoring system:	CCTV - Pelco	
Accomodation		
Total:	54 berths/ option for 60 persons	
Cabins:	<ul><li>3 State Cabins w seperate bedroom</li><li>23 Single Cabins</li><li>4 Double Cabins</li><li>10 1+1 man Cabins</li></ul>	
Recreational areas	2 day rooms . 1 gym	
Offices	1 x Instrument room ; 1 x Gunshack ; 1 Office	
Meeting areas	1 x Conference/training/cinema room	

Seismic	
Compressors	4 x NEAC saps 57,2000 cfm each)
Source arrays	9 sub-arrays / gunstrings
Airguns	1900 LLX-T
Nearfield hydrophones	GL 4k Hydrophone calibrated
RGPS	SeaMap / BuoyLink 4DX
Gun controller	SeaMap GunLink 2500
Navigation	Gator II. Version 1.9

#### **GNSS GPS Positioning**

Manufacturer	Fugro Starfix
Model	StarPac Multifix Dual Redundant System
Туре	Starfix G2 / Starfix XP2 GNSS with Starfix L1
Position Type	Precise Point Positioning
Observations Used	L1/L2 carrier phase GPS and GLONASS
Availability	Worldwide
Typical Latency	2 Seconds
Normal Vertical Accuracy	20cm (95%)
Normal Horizontal Accuracy	10cm (95%)
GPS Gyro	Dual StarPack GPS Gyro
QC	Fugro Multifix Realtime QC, FGPS Offline QC
Туре	PC based QC system

# **RGPS**

Manufacturer / Model	SeaMap / BuoyLink 4DX
GPS Receivers	Novatel GPS receivers in master and each remote
Range	Radio Source Pod >1Km, Tailbuoy Pod >12Km
Frequency	902 to 928MHz (Spread spectrum) @ 1 watt
RGPS Module housing	High Strength Delrin® Plastic
Operator Console	Windows XP PC, RtkNav RGPS Software



# Instruction – Deploying and Retrieving PIES Unit

# **Z** Instruments

Doc. Ref.: 08-HSE-002 Audience: Technician

Revision History					
Author	Position	Approver	Version	Date	Changes
Artur Muradian	Technician	Gary	1	21	Updated and transferred to the correct
	Chief	Black		May	Instruction form, added 2 definitions, close out
				2020	section, structure, and formatting changes.
Arley Pereira	Technician	David	2	23	Inserted a note: Necessary tools for float
	Chief	Mull		May	assembling/disassembly.
				2020	
Artur Muradian	Technician		3	10 July	Converted to TGS template.
	Chief			2023	
	•				



# **Contents page**

1	Pur	pose	3
2	Defi	initions	3
3	Pre	paratory requirements	3
4	Step	o-by-step process	3
	4.1	Prepare PIES for Deployment - assembling floatation collars and clump weights	3
	4.2	Disassembling floatation collars and clump weights after PIES recovery	5
5	Clos	sing Out the Task	5
6	Out	puts (i.e. records)	5



# 1 Purpose

The Purpose of this document is to have a guide on how to deploy and recover PIES via HSL or ROV.

#### 2 Definitions

Term	Definition
PIES	Pressure Inverted Echo Sounder
ROV	Remotely Operated Vehicle
HSL	High Speed Loader
SIMOPS	Simultaneous Operations
TRA	Task Risk Assessment

# 3 Preparatory requirements

Conduct a toolbox meeting with all involved personnel. During the toolbox meeting review all pertinent instructions and TRA's. Also, discuss all relevant issues, including but not limited to; potential hazards, SIMOPS, personnel positioning, and job objectives.

Technician Chief is responsible for testing, checking the battery status, setting up the PIES and starting the logging before the deployment, as well as collecting the data after PIES recovery.

- Ref to Instruction 05-NAV-159 Sonardyne PIES setup, data extraction and processing
- NOTE: Before starting the assembling/disassembling PIES floats, prepare all tools needed for the task: cordless power drill, deep socket 14" (9/16) or 19" (3/4), hand tools with corresponding size depending on type (1 or 2) of the float.

#### 4 Step-by-step process

#### 4.1 Prepare PIES for Deployment - assembling floatation collars and clump weights.

- Check the condition of Zink anodes, replace if necessary.
- Ensure the data port on PIES unit is sealed with provided plug, and properly tightened.
- Use dolly, pallet jack or crane where appropriate to move PIES on deck.
- Remove all 4 bolts on flotation collar and separate the two halves using the proper tools for the task
- Place PIES unit into the flotation collar and place second half on top.
- Ensure top of flotation collar is below sticker on PIES unit labelled "Align float below this line".
- Fasten all 4 bolts on collar and ensure they are tight. Use a cross tighten pattern. Please use caution when tightening bolts and do not over tighten.
- Attach clump weights to bottom of PIES unit with the provided shackle.
- Attach handling strap to eye hooks on the float collar.

Note: DO NOT USE 2 SHORT STRAPS. Preferably use a metal ring or use one long strap.

Doc. Name.: Deploying and Retrieving PIES Unit	Doc. Ref.:	08-HSE-002	Version:	3.0
--	------------	------------	----------	-----



Assist ROV personnel with loading PIES unit onto ROV or HSL. The PIES unit and float collar
assembly is a multi-person lift and will need two people to lift the pies unit and another person
to place the handling straps into the HSL or ROV cage hook. OI ROV techs will assist with securing
the PIES unit for deployment.

Photos of PIES assembled for deployment and connected to HSL hook and secured.



Doc. Name.:	Deploying and Retrieving PIES Unit	Doc. Ref.:	08-HSE-002	Version:	3.0
-------------	------------------------------------	------------	------------	----------	-----



# 4.2 Disassembling floatation collars and clump weights after PIES recovery.

- Assist ROV personnel with unloading PIES unit from ROV or HSL. The PIES unit and float collar disassembly is a multi-person lift and will need two people to lift the PIES unit.
- Remove all 4 bolts on flotation collar, separate the two halves and take off clump weights.
- Use dolly, pallet jack or crane where appropriate to move PIES on deck.
- Take the unit form the deck to the Chief's office to download data.

Refer to Instruction 05-NAV-159 Sonardyne PIES setup, data extraction and processing

# 5 Closing Out the Task

- Clean up and store all tools and equipment.
- Technician Chief is responsible for stopping the logging, downloading data, testing, and checking the battery status, after the recovery.

Refer to Instruction 05-NAV-159 Sonardyne PIES setup, data extraction and processing.

# 6 Outputs (i.e. records)

Document/record name	Responsible	Storage location	Period of retention
	for generating		
Deploying and Retrieving PIES	Technician	SharePoint Project	5 years
Unit - Saltire	Chief	Site	



#### **VESSEL INFORMATION**

#### General

Name	Olympic Artemis
Design	MT 6021
Built	Kleven Yard Norway
Year delivered	2015
IMO registration	9726217
Call sign	LAFV8
MMSI number	257040610
Bureau Veritas id. number	41380F
Inmarsat C number	No 1: 14134216 / No 2: 14134283
Flag state	Norway, NIS
Port of registration	Fosnavaag
Classifications	∯ HULL ∯ MACH
	Offshore support vessel (Supply ; Lifting -heavycargo) SP60
	Unrestricted navigation
	♣ AUT-UMS , ♣ SYS-NEQ-1 , CLEANSHIP SUPER , ♣ ALM , ♣
	DYNAPOS AM/AT R , SDS, COMF VIB 3
Owner	Olympic Artemis AS
Manager	Olympic Shipping AS
	Holmsildgata 12, Fosnavåg Brygge 2 etg, 6090 Fosnavåg, Norway
	Phone: +47 70 08 12 24 (Chartering / Operations)
	Emergency phone (for vessel/captain use only): +47 70 08 16 66
	Emergency phone (for clients/customers use): +47 70 08 12 00
Manager's contact person	Tord Vågsholm – Operations manager
	Tord.vagsholm@olympic.no cc: chartering@olympic.no

**Engines and propulsion** 

<u> </u>	
Total propulsion output	6030 kW / 9648 HP
Main engines / generators	2 x Caterpillar 3516C – 2250 kW – 1800 rpm
	2 x Caterpillar 3512C – 1785 kW – 1800 rpm
	1 x Caterpillar C32 – 994 kW – 1800 rpm (harbor generator)
	Total: 9064 kW / 12155 HP
Emergency generator	1 x Volvo Penta D13 – 375 kVA – 1800 rpm
Bow tunnel thrusters	1 x 680 kW + 1 x 790 kW Rolls Royce TT1850 FP
Bow retractable thruster	1 x 880 kW Rolls Royce UL1201 FP
Stern tunnel thruster	1 x 680 kW Rolls Royce TT2000 FP
Main azimuth thrusters	2 x 1500 kW Rolls Royce US205P20 CRP



#### Main technical data

Length overall	87.75 m
Length betw. Perpendiculars	81.1 m
Breadth	19.0 m
Depth to main deck	8.0 m
Draught	Max draught: 6.35 m
Displacement	6921 t at max draught
DP Class	DP Class 2, BV Dynpos-Autr
ERN DP2	99,99,99
Gross tonnage	4744 t
Net tonnage	
Lightship weight	3784.6 t
Main deck area	820 m <sub>2</sub>
Deck strength	Main deck from stern to #73: 10 t/m <sub>2</sub>
Deck cargo capacity	2000 t
Fuel capacity	1180 m3
Fuel consumption	• 10.5 t/day @ 10.0 kn (one engine)
	• 14 t/day @ 11.0 kn
	• 17 t/day @ 12.0 kn
	• 20.5 t/day @ Full speed
	DP average conditions: 5-7 t/day
	Harbor: 2.5 t/day
Max speed	13.4 kn
Fresh water capacity	760 m <sub>3</sub>
Water ballast	2500 m <sub>3</sub>
Main crane	Main winch: 60 t @ 14m with AHC and CT. 2000 m wire length.
	Aux winch: 10 t @ 23 m – no AHC/CT. 500 m wire length.
ROV handling	2 x Evotec 12 t LARS with AHC, from
	indoor hangars
ROV	2 x Millennium® Plus

# Main subsea crane

Manufacturer/type	TTS GPOKa 1250-60-23
Design basis	DNV, Standard for certification No.2.22, Lifting Appliances, October
	2011
SWL	60 t main winch
	10 t aux winch
	4 t tugger winches
Wire length main winch	2000 m
Wire length aux winch	500 m
Active heave compensation	Yes, on main winch only
Constant tension	Yes, on main and aux winch
Max operational wind speed	25 m/s
Max crane roll and pitch	Max 5° heel and 2° trim



# Main hook

Wire length	2000 m (11.05.2020) see updated in Unisea Tender
Wire diameter	56 mm
Wire weight	Dry weight: 14.3 kg/m Wet weight: 17.0 kg/m
Hoisting speed	SWL: 0-24 m/min
	Light load: 0-50 m/min
Maximum outreach	20.0 m
Minimum outreach	4.6 m
AHC Design performance	Yes
Constant tension	Yes
SWL	at 2000m water depth estimated to 40 t.

**Auxiliary hook** 

, turtinui y moon	
Hook travel length	500 m (11.05.2020)
Wire diameter	25 mm
Hoisting speed	SWL: 50 m/min Light load: 100 m/min
Maximum outreach	23.0 m
Minimum outreach	5.0 m
AHC performance	No
Constant tension	

**Tugger winches** 

2 x tugger winches	
SWL	4 t
Wire length	60 m (11.05.2020)
Constant tension	Yes, 0-4 t
Hoisting speed	0-60 m/min
Wire diameter	16 mm
Wire output angle	±30° adjustable from crane cabin

# MAIN DECK AND DECK EQUIPMENT

Available area	820 m <sub>2</sub>
Deck load capacity	2000 t
Deck strength	10 t/m <sub>2</sub>
	Starboard side: 15.6 m Port side: two sections: 9.4 m & 11.5 m Stern: 14.0 m
Bulwark height	1.5 m



#### **VESSEL SYSTEM INFORMATION**

**DP System** 

Manufacturer	Kongsberg Maritime
Model	Kongsberg K-POS
ERN	99,99,99
Class notation	DP Class 2, DNV DYNPOS - AUTR

	4 x VRS	4 x Seatex MRU 5
DP Sensors	3 x Gyros	3 x Alphatron
	2 x Wind Sensors	2 x Gill wind observer 2
	3 x DGPS	1 x Seatex DPS 232
		1 x Seatex DPS 132
		1 x Seapath 300
	1 x Tautwire	1 x Tautwire starboard side
	1 x Cyscan	1 x Cyscan
DP Reference systems		2 x Cyscan reflectors
	2 x HiPAP	2 x HiPAP 501
	1 X RADIUS 1000	1 x transponder onboard

# General navigation equipment

Radars	X-Band – 2 x SAM L3
	S-Band – 1 x SAM L3
AIS	1 x FA-150 Furuno
Gyro	3 x Alphatron
Autopilot	1 x Track Pilot SAM L3
DGPS / GPS	Seatex DPS 232, Seatex DPS 132, GPS Furuno GP 150
VDR	Consilium F2
Echo sounder	1 x Furuno FE -700
Charts	ECDIS, (2x) ECDIS SAM L3
Navtex	Furuno NX-700A

#### Communication

**General equipment** 

Sailor 6301
Sailor
- 2 x TT 6222 DSC
- 3 x TT 6210
- 2 x TT 6204
Inmarsat-C Sailor 6006 / Satelite phone "Fleet 77"
1 x Tron TR20
6 x Fixed
12 x Handhold Motorola DP4800
Jotron
Internal telephone
Clearcom
Furuno NX-700B
Jotron Tron 60S & Tron 40S



#### **IT & Phone Communication**

VSAT High Speed Communications GMDSS	Sealink maritime VSAT from Marlink
Equipment MF/HF	
DUAL VSAT Antenna	2x1,5 m antennas
Phone lines Vessels/Client	30 digital PRI voice lines
Internal Ethernet	Yes
WiFi System	Bazeport, new HP Aruba WIFI from 06.23
Capability to split Bandwidth	Yes

**UHF frequencies** 

UHF Channel	Frequency, MHz	PL, Hz
1	407.1625	79.7
2	407.2125	79.9
3	407.2625	79.9

#### **Anti-Heeling system**

The vessel is equipped with six anti-heeling tanks operated by reversible propeller pump.

#### **Anti-Rolling System**

The ship is equipped with one passive anti-rolling tanks.

Cargo facilities

Cargo racinines	
	Capacity
Marine diesel oil	1180 m <sub>3</sub>
Ballast water	2500 m <sub>3</sub>
Fresh water capacity	760 m <sub>3</sub>
Fresh water transfer rate	100 m <sub>3</sub> /h
Fresh water maker	30 t/24h
Heeling tanks	455 m₃

#### Lifesaving equipment

Olympic Artemis is equipped with lifesaving equipment for 68 persons, which is the maximum accommodation capacity onboard.

Safety equipment	Acc. To NMD/SOLAS
Life boat	2 x Noreq LBT650, capacity: 36 each
Life rafts	2 x. Capacity: 25 each
Rescue boat	1 x WEEDO 700, capacity: 10 persons
Survival suits	73 Pax
EEBD	12 pieces

#### **Helicopter operation**

Helideck diameter/D-value	20.88 m	
Maximum takeoff weight	12.8 t	
Certification	CAP 437, BSL D 5-1, HCA	
Certifying agency	Helideck Certification Agency (HCA)	
Class	Heldk	
Helicopter	S-92	
Helideck monitoring system	HMS Shore Connection	



#### Accommodation

Cabin accommodation	71 persons (20 marine crew)
Cabins	11 single cabins 30 double cabins (3 cabin considered single for Client Rep, OM & APM)
Gymnasium	1
Hospital	1
Dayrooms	2 (Deck 4 for Client & Deck 7 for Marine Crew)
Sky-lobby	1
Mess-room	1 (30 seats)
Conference room	1
Online room	1
Offline room	1
Heli reception	1
Offices	2



#### **WORK CLASS ROV SYSTEMS**

#### **WROV** system

Olympic Artemis is equipped with two Millennium® Plus ROV, on port and starboard side of the vessel.

The WROV system is equipped and designed to meet all requirements for subsea construction and intervention services, in addition to full survey interface and capabilities.

They are currently configured to handle Seismic Nodes.

The ROV is launched over the side through hangar doors.

#### Specifications

Vehicle Specifications		Vehicle Optional Power	r and Nata Interfaces
Weight in air	8,800 tb / 4,000 kg	remete optional rowe	Multiple RS232 and RS485
Dimensions [LxWxH]	10.8 x 5.5 x 6.3 ft/3.3 x 1.7 x 1.9 m	Data links	Ethernet
Citicipans (Extern)	10,000 ft / 3,000 m (standard)		Optical fiber
Depth rating	13,000 ft / 4,000 m (optional)	Power	24 V DC and 110 V AC
		Tether Management S	vstem (TMS)
Vehicle Power and Per	formance	Туре	Side entry cage or top-hat
Hydraulic power units	2 x 110 hp(E)		VALUE OF THE PARTY
Propulsion	4 x vectored horizontal	Propulsion	2 x horizontal (cage only)
Toputation	4X vertical	Hydraulic power unit	1 x 110 hp(E)
Thrust Forward/reverse: Lateral:	2,000 lb / 900 kg 2,000 lb / 900 kg	Electro-optical tether	2,000 ft / 600 m (cage) 4,000 ft / 1,200 m (cage) optional 1,300 ft / 400 m (top-hat)
Vertical:	2,080 tb / 950 kg	Cameras	2 x charge-coupled device (CCD)
		Lighting	2 x 250 W (quartz halogen or high- intensity LED)
Vehicle Manipulators a	nd Tooling		anatony and
Manipulators (2)	5 or 7 function: rate, SC, or hybrid control	Launch and Recovery Systems (LARS) (choice of)	
Hydraulic Tool	Multiple directional control valves with	Overboarding	
Control	proportional pressure and flow control Maximum 40 gal/min	A-frame w/ or w/o docking head	
	Maximum 40 gayriin	Heavy-weather overbo	arding system
		Cursor	
Vehicle Cameras and L	ighting	Winch	
Cameras	Standard definition (SD) High definition (HD) 3D HD (optional)	Heavy lift winch with co	orventional or OHRA level wind
Lighting	Up to 8 x 250 W (quartz halogen or high-intensity LED)		
Vehicle Control and Na	vigation		
Automatic control	Fly-by-wire station keeping system Auto heading/depth/altitude/pitch Cruise control		
Heading and altitude sensors	Survey-grade gyro Backup flux gate compass		
Depth sensor	High-resolution digiquartz Backup analog depth sensor		
Navigation sensor	Doppler velocity log		
Obstacle avoidance	Kongsberg 1071 or 1171		



# Launch & recovery system (LARS) for WROV

There are installed LARS on both sides of the vessel, located in hangar on main deck level.

# System overall

Туре	A-frame & separate winch
Manufacturer	Kongsberg
Drive system	Hydraulic
SWL	12 t
A-frame dynamic amplification	3.0
factor, ψ	
Winch type	Kongsberg
Max ROV weight	12 t (dry weight)
Speed	200 kN / 1.0 m/s first layer 119 kN / 1.0 m/s
	last layer
Max heave comp capability	Speed: 2.5 m/s
	Acceleration: 2.0 m/s <sup>2</sup>
Regulations	Designed according to DNV Rules for Certification of Lifting Appliances

#### A-frame

Туре	A-frame	
A-frame SWL	12 t	
Parking area ROV	Length: 6.8 m Width: 4.5 / 3.6 m	
Dynamic factor	3.0 (if load not hanging straight down: 2.0)	

#### A-frame and winch

Manufacturer	Kongsberg
Model	Umbilical winch
SWL	200 kN
Umbilical diameter	20-50mm

Manufacturer	Nexans
Cable outer diameter	36 mm
Weight in air	4.4 kg/m
Weight in seawater	3.4 kg/m
Minimum dynamic bending diameter	1.1 m
Armoring breaking strength	655 kN
Tension @ conductor yield	185 kN
Length port side	2400 m (21.04.2020)



# ANNEX «A» to Time CharterParty

# M/V SANCO SWORD

#### YOUR PARTNER IN MARINE SEISMIC OPERATIONS



SHIP DESIGN	ST 324, Seismic survey vessel with 3-D / 2-D & Source capability	
CLASSIFICATION	BV	
BUILDER	Kleven Myklebust Verft AS, Norway , build no. 358,	
BUILT	Year 2014	
PORT OF REGISTRY	Gibraltar	
FLAG	Gibraltar	
IMO NUMBER	9662100	
CALL SIGN	ZDNE 7	

	Sanco Holding AS		Sanco Shipping AS
OWNER:	Moljevegen 32, N-6083 Gjerdsvika, NORWAY	Technical & Seismic Manager:	Moljevegen 32, N-6083 Gjerdsvika, NORWAY

MAIN DIMENSIONS		CLASS NOTATIONS
Length O.A	96,15 m	BV: I +HULL, ICE CLASS 1B, AUT-UMS, SDS,
Length P.P	84,60 m	COMF-VIB(3)-NOICE(3), AVM-DPS, CLEANSHIP Super,
Breadth	23.0 m	SYSNEQ-1, MON-SHAFT, SPS, HELDK-SH.
Draft, loaded	7,00 m	Unrestricted navigation
Gross Tonnage	8772	BV ID Number: 34702 W

Updated: Februar 2022 All specification given without guarantee, and subject to changes

# OUTLINE SPECIFICATION M/V SANCO SWORD

	ND PROPELLER PLANTS		UEL CONSUMPTION
Main propulsion:	2 x Scana Volda, 2 x 5500 kW, Nozzle	Max. speed, approx:	17 knots – 65 m3/day
Main engines:	4 x 4000 kW, MAN 32/40 Diesel, 600 rpm	Service speed, approx:	12 knots – 30 m3/day
Main gear:	2 x Scana Volda, twin in, single out	Economic speed, approx:	10 knots - 23 m3/day
Generators:	4 x 2600 kW each	Seismic shooting, approx:	4,5 knots - 20 m3/day
Propeller:	2 x 4 bladed Scana, Ø=3900, 139 rpm	Bollard pull:	216 tons
Emergency Aux.	1 x 900 kW + 1 x 300 kW	Endurance shooting:	140 days
Bow thruster:	1 x Brunvoll Retract./Tunnel, 1000 kW	Endurance economic speed:	94 days
Stern thruster:	1 x Brunvoll, tunnel, 800 kW	Endurance economic opeca.	0. 44,5
Starting/Working air Comp:	2 x Sperre . + 1 Atlas Copco	IN LINE BUNK	ERING CAPABILITY
Starting/Working all Comp.	2 x Opene : 1 Alias Copco		
		The vessel is arranged with in line	bulkering over the bow
		0.1	A DA CITY
			APASITY
		Diesel oil, MGO:	2160 m3
		Lube oil:	112 m3
		Gun oil:	1,2 m3
ELEC	CTRIC POWER	Sewage:	16,5 m3
690 V, 440 V, 230 V all 60Hz		Grey water:	20,6 m3
		Dirty oil / Sludge oil:	95,1 m3
DECI	K MACHINERY	Fresh water generator:	2 x Alfa Laval (2 x 20m3/day)
Deck Crane:	2 x 16T / 13,5M -5T / 22M	Sewage treatment plant:	Gertsen & Olufsen BR-011100 BV0
Provision crane:	1 x 1,5T / 13M	Ballast treatment plant:	MMC Green Technology 150 m3
Hydraulick power pack:	2 x 280 bar	Waste compactor:	Delitek, Type DT- 500 MC
Seismic Cable winches:	12 x 12000 m each, + 4 spare winches	Incinerator:	Team Tec GS 500 CS
Seismic Gun winches:	8 x 1000 m each,	Black water:	JETS FD/VPC-V
Tow points:	16 pcs.		
Auxiliary winches:	18 pcs on gun & streamer deck	Helideck, Sikorsky S-92, Daylight:	D-value 21,0 meter, 14,0 tones
Auxiliary winches:	To pes on gun & streamer deck	1155 0414	NO FOUIDMENT
			NG EQUIPMENT
	TION EQUIPMENT	Safety manning level:	10 persons
Auto Pilot:	Anschutz Nautopilot 2025	Rescue / FRC / MOB:	Wedo 700, water jet
GPS:	2 x Furuno GP-150	Workboat:	Westplast 950 Seisworker
Radar 1:	1 x 3 cm Furuno FCR 2117, Arpa	Inflatable life rafts:	6 x 35 persons Viking DK 35
Radar 2:	1 x 10 cm Furuno FCR 2137 S, Arpa	Life Jackets:	64 pcs + 6 kids
Electronic Chart navigation:	2 x Furuno TECDIS AW, type Telco	Life buoy:	21 pcs
Gyro 1 & 2:	2 x Sperry Navigat Mk1	Survival suits:	64 pcs
GPS compass:	Furuno SC-50	Emergency radios:	3 x Sailor SP 3530
Survey gyro compass:	1 x TSS Meridian surveyor	Radar transponders:	2 x Jotron Tron
, , ,	Furuno FA-150 AIS	radai transponders.	Tyco Marine Services
AIS:	Kongsberg tracksteering with dedicated	Fire detection system:	Minerva Marine T2000CV  3 x Allweiler 1 x 247,4 m3/h +
C-Joy with track steering:	software	Fire pumps:	1 x 125m3/h + 1 x 50 m3/h
Echo sounder bridge:	Furuno FE 700	Co2 system:	Heien Larssen
Echo sounder, dual frequency:	Simrad EA- 600 with 12, 38 & 200 kHz	Lifesaving capacity max.:	60 persons
Voyage Data Recorder:	Furuno VR-3000 6G	Life Saving Capacity max	oo porcone
Water speed Log:	Nortek VMCP	COMM	IUNICATION
Acoustic Current Profiler:	Nortek VMCP	Fixed satellite line, Irridium:	IONICATION
Acoustic Current Profiler.	Notiek vivior	·	
		Marlink VSAT KU band:	0.11.0400
	SEISMIC	Inmarsat C:	Sailor 6100
On-line Nav. system:	ION Gator II / ORCA possible	M/F & H/F:	2 x SSB, Sailor 6300, 150W
Primary Navigation:	Fugro Starfix XP2/G4	VHF Stationary:	3 x Sailor
GPS receiver:	Fugro StarPack	Handheld VHF radios:	3 x Sailor SP 3530
Gun array tracking:	Fugro StarTrack RGNSS, 2 per subarray	UHF stationary:	5 x Motorola GM 360
Acoustic / Transducer:	1 x 350 mm bottom valve installed	UHF portable:	8 x Motorola GP 380
Nav Post Processing	FGPS SeisPos	Internal communication:	Alcatel - Lucent
g		Satellite – Inmarsat Type C:	2 x Sailor TT 6300
FNF	RGY SOURCE	Nav. Tex.:	Furuno NX-700
Type, Bolt:	1900 LLXT & 1500 LL	Satellite com. Equipment:	Sailor 500
Number of Sub. Arrays:	6 pcs sub. arrays in use, (8 arrays possible) 6 position each array (max 7	Vessel E-mail:	bridge.sword@sanco.no captain.sword@sanco.no
Configuration:	positions) and 2,5 meter between guns Single / Dual / Triple source	v 63361 L*IIIaII.	capiani.sworu@sailco.flo
<u> </u>	Tripple source, (2 arrays pr source)		
Tow width:	200 m max COS		MMODATION
Firing control:	Gunlink 4000	Instrument room:	1 x sep. aircon. with 100% redundanc
QC:	Gunlink	Gun Shack:	1 pcs with air-condition
NFH:	2 NFH on each gunplate	Work Shop:	2 pcs with air-condition
PT:	1 PT on each gunplate	Seismic store:	3 pcs
DT:	1 DT on each gunplate	Mess room:	Seating for 42 persons
Air Manifold:	Evotec high flow Air Manifold with non	Day rooms:	3 x dayrooms
	return valves. Installed in 2021	•	1 conference room, 1 internet cafe
Deflectors:	Baro C 680-4000, Midi 140 %	Gymnasium:	One, + Solarium and Sauna
Seismic compressors:	3 x Neuman & Esser, SAPS 62	Air condition:	Teknotherm Marine AS / Aeron
Compressor capacity:	3 x 2200 cfm = 6600 cfm in total Working pressure 2000 Psi	Cabins:	46 x 1 bed with bathroom 7 x 2 bed with bathroom
	Freq. drives with auto RPM control		Hospital with bathroom
Tow system:	Partner plast Flex. 18' float system	Swimming pool:	Outdoor, heated





#### LETTER OF AUTHORIZATION

CGG and its designees are hereby authorized under section 101(a)(5)(A) of the Marine Mammal Protection Act (MMPA; 16 U.S.C. 1371(a)(5)(A)) to take marine mammals incidental to geophysical survey activities in the Gulf of Mexico, subject to the provisions of the MMPA and the Regulations Governing Taking Marine Mammals Incidental to Geophysical Survey Activities in the Gulf of Mexico (50 CFR Part 217, Subpart S) (Regulations).

- 1. This Letter of Authorization (LOA) is valid through April 7, 2024.
- 2. This LOA authorizes take incidental to the specified geophysical survey activities (3D ocean bottom node survey in the Walker Ridge and Green Canyon areas) described in the LOA request.

#### 3. General Conditions

- (a) A copy of this LOA must be in the possession of the Holder of the Authorization (Holder), vessel operator, other relevant personnel, the lead protected species observer (PSO), and any other relevant designees operating under the authority of the LOA.
- (b) The species and/or stocks authorized for taking are listed in Table 1. Authorized take, by Level A and Level B harassment only, is limited to the species and numbers listed in Table 1.
- (c) The taking by serious injury or death of any of the species listed in Table 1 or any taking of any other species of marine mammal is prohibited and may result in the modification, suspension, or revocation of this IHA. Any taking exceeding the authorized amounts listed in Table 1 is prohibited and may result in the modification, suspension, or revocation of this IHA.
- (d) The Holder must instruct relevant vessel personnel with regard to the authority of the protected species monitoring team (PSO team), and must ensure that relevant vessel personnel and PSO team participate in a joint onboard briefing, led by the vessel operator and lead PSO, prior to beginning work to ensure that responsibilities, communication procedures, protected species monitoring protocols, operational procedures, and LOA requirements are clearly understood. This briefing must be repeated when relevant new personnel join the survey operations before work involving those personnel commences.
- (e) The acoustic source must be deactivated when not acquiring data or preparing to acquire data, except as necessary for testing. Unnecessary use of the acoustic source must be avoided. Notified operational capacity (i.e., total array volume) (not including redundant backup airguns) must not be exceeded during the survey,



except where unavoidable for source testing and calibration purposes. All occasions where activated source volume exceeds notified operational capacity must be communicated to the PSO(s) on duty and fully documented. The lead PSO must be granted access to relevant instrumentation documenting acoustic source power and/or operational volume.

#### (f) PSO requirements:

- i. LOA-holders must use independent, dedicated, qualified PSOs, meaning that the PSOs must be employed by a third-party observer provider, must have no tasks other than to conduct observational effort, collect data, and communicate with and instruct relevant vessel crew with regard to the presence of protected species and mitigation requirements (including brief alerts regarding maritime hazards), and must be qualified pursuant to section 5(a) of this LOA. Acoustic PSOs are required to complete specialized training for operating passive acoustic monitoring (PAM) systems and are encouraged to have familiarity with the vessel on which they will be working. PSOs may act as both acoustic and visual observers (but not simultaneously), so long as they demonstrate that their training and experience are sufficient to perform each task.
- ii. The Holder must submit PSO resumes for NMFS review and approval prior to commencement of the survey (submit to nmfs.psoreview@noaa.gov). Resumes should include dates of training and any prior NMFS approval, as well as dates and description of last experience, and must be accompanied by information documenting successful completion of an acceptable training course. NMFS is allowed one week to approve PSOs from the time that the necessary information is received by NMFS, after which PSOs meeting the minimum requirements will automatically be considered approved.
- iii. At least one visual PSO and two acoustic PSOs aboard each acoustic source vessel must have a minimum of 90 days at-sea experience working in those roles, respectively, with no more than eighteen months elapsed since the conclusion of the at-sea experience. One visual PSO with such experience must be designated as the lead for the entire PSO team. The lead must coordinate duty schedules and roles for the PSO team and serve as the primary point of contact for the vessel operator. (Note that the responsibility of coordinating duty schedules and roles may instead be assigned to a shore-based, third-party monitoring coordinator.) To the maximum extent practicable, the lead PSO must devise the duty schedule such that experienced PSOs are on duty with those PSOs with appropriate training but who have not yet gained relevant experience.

#### 4. Mitigation Requirements

- (a) Visual monitoring requirements:
  - i. During survey operations (i.e., any day on which use of the acoustic source is planned to occur, and whenever the acoustic source is in the water, whether activated or not), a minimum of two PSOs must be on duty and conducting visual observations at all times during daylight hours (i.e., from 30 minutes prior to sunrise through 30 minutes following sunset).
  - ii. Visual monitoring must begin not less than 30 minutes prior to ramp-up and must continue until one hour after use of the acoustic source ceases or until 30 minutes past sunset.
  - iii. Visual PSOs must coordinate to ensure 360° visual coverage around the vessel from the most appropriate observation posts, and must conduct visual observations using binoculars and the naked eye while free from distractions and in a consistent, systematic, and diligent manner.
  - iv. Visual PSOs must immediately communicate all observations of marine mammals to the on-duty acoustic PSO, including any determination by the PSO regarding species identification, distance, and bearing and the degree of confidence in the determination.
  - v. Any observations of marine mammals by crew members aboard any vessel associated with the survey must be relayed to the PSO team.
  - vi. During good conditions (e.g., daylight hours; Beaufort sea state (BSS) 3 or less), visual PSOs must conduct observations when the acoustic source is not operating for comparison of sighting rates and behavior with and without use of the acoustic source and between acquisition periods, to the maximum extent practicable.
  - vii. Visual PSOs may be on watch for a maximum of two consecutive hours followed by a break of at least one hour between watches and may conduct a maximum of 12 hours of observation per 24-hour period. NMFS may grant an exception for LOA applicants that demonstrate such a "two hours on/one hour off" duty cycle is not practicable, in which case visual PSOs will be subject to a maximum of four consecutive hours on watch followed by a break of at least two hours between watches. Combined observational duties (visual and acoustic but not at the same time) must not exceed 12 hours per 24-hour period for any individual PSO.

#### (b) Acoustic monitoring requirements:

i. All source vessels must use a towed PAM system at all times when operating in waters deeper than 100 m, which must be monitored by a minimum of one acoustic PSO beginning at least 30 minutes prior to

ramp-up, at all times during use of the acoustic source, and until one hour after use of the acoustic source ceases. "PAM system" refers to calibrated hydrophone arrays with full system redundancy to detect, identify, and estimate distance and bearing to vocalizing cetaceans, coupled with appropriate software to aid monitoring and listening by a PAM operator skilled in bioacoustics analysis and computer system specifications capable of running appropriate software. The PAM system must have at least one calibrated hydrophone (per each deployed hydrophone type and/or set) sufficient for determining whether background noise levels on the towed PAM system are sufficiently low to meet performance expectations. Applicants must provide a PAM plan including description of the hardware and software proposed for use prior to proceeding with any survey where PAM is required.

- ii. Acoustic PSOs must immediately communicate all detections of marine mammals to visual PSOs (when visual PSOs are on duty), including any determination by the PSO regarding species identification, distance, and bearing, and the degree of confidence in the determination.
- iii. Acoustic PSOs may be on watch for a maximum of four consecutive hours followed by a break of at least two hours between watches, and may conduct a maximum of 12 hours of observation per 24-hour period. Combined observational duties (visual and acoustic but not at the same time) must not exceed 12 hours per 24-hour period for any individual PSO.
- iv. Survey activity may continue for 30 minutes when the PAM system malfunctions or is damaged, while the PAM operator diagnoses the issue. If the diagnosis indicates that the PAM system must be repaired to solve the problem, operations may continue for an additional two hours without acoustic monitoring during daylight hours only under the following conditions:
  - (A) Sea state is less than or equal to BSS 4;
  - (B) No marine mammals (excluding delphinids) detected solely by PAM in the applicable exclusion zone in the previous two hours;
  - (C) NMFS is notified via email as soon as practicable with the time and location in which operations began occurring without an active PAM system; and
  - (D) Operations with an active acoustic source, but without an operating PAM system, do not exceed a cumulative total of four hours in any 24-hour period.

- (c) PSOs must establish and monitor applicable exclusion and buffer zones. These zones must be based upon the radial distance from the edges of the airgun array (rather than being based on the center of the array or around the vessel itself). During use of the acoustic source (i.e., anytime the acoustic source is active, including ramp-up), occurrence of marine mammals within the relevant buffer zone (but outside the exclusion zone) should be communicated to the operator to prepare for the potential shutdown of the acoustic source.
  - i. Two exclusion zones are defined, depending on the species and context. A standard exclusion zone encompassing the area at and below the sea surface out to a radius of 500 meters from the edges of the airgun array (0-500 m) is defined. For special circumstances (defined at 4(e)(v) of this LOA), the exclusion zone encompasses an extended distance of 1,500 meters (0-1,500 m).
  - During pre-start clearance monitoring (i.e., before ramp-up begins), the buffer zone acts as an extension of the exclusion zone in that observations of marine mammals within the buffer zone would also preclude airgun operations from beginning (i.e., ramp-up). For all marine mammals (except where superseded by the extended 1,500-m exclusion zone), the buffer zone encompasses the area at and below the sea surface from the edge of the 0-500 meter exclusion zone out to a radius of 1,000 meters from the edges of the airgun array (500-1,000 m). The buffer zone is not applicable when the exclusion zone is greater than 500 meters, i.e., the observational focal zone is not increased beyond 1,500 meters.
- (d) A ramp-up procedure, involving a step-wise increase in the number of airguns firing and total active array volume until all operational airguns are activated and the full volume is achieved, is required at all times as part of the activation of the acoustic source. A 30-minute pre-start clearance observation period must occur prior to the start of ramp-up. The Holder must adhere to the following pre-start clearance and ramp-up requirements:
  - i. The operator must notify a designated PSO of the planned start of ramp-up as agreed upon with the lead PSO; the notification time should not be less than 60 minutes prior to the planned ramp-up.
  - ii. Ramp-ups must be scheduled so as to minimize the time spent with source activated prior to reaching the designated run-in.
  - iii. A designated PSO must be notified again immediately prior to initiating ramp-up procedures and the operator must receive confirmation from the PSO to proceed.
  - iv. Ramp-up must not be initiated if any marine mammal is within the applicable exclusion or buffer zone. If a marine mammal is observed

within the exclusion zone or the buffer zone during the 30-minute pre-start clearance period, ramp-up must not begin until the animal(s) has been observed exiting the zones or until an additional time period has elapsed with no further sightings (15 minutes for small delphinids and 30 minutes for all other species).

- v. Ramp-up must begin by activating a single airgun of the smallest volume in the array and shall continue in stages by doubling the number of active elements at the commencement of each stage, with each stage of approximately the same duration. Total duration must not be less than 20 minutes. The operator must provide information to the PSO documenting that appropriate procedures were followed.
- vi. Ramp-up must cease and the source shut down upon observation of marine mammals within the applicable exclusion zone. Once ramp-up has begun, observations of marine mammals within the buffer zone do not require shutdown.
- vii. Ramp-up may occur at times of poor visibility, including nighttime, if appropriate acoustic monitoring has occurred with no detections of a marine mammal other than delphinids in the 30 minutes prior to beginning ramp-up. Acoustic source activation may only occur at night where operational planning cannot reasonably avoid such circumstances.
- viii. If the acoustic source is shut down for brief periods (i.e., less than 30 minutes) for reasons other than implementation of prescribed mitigation (e.g., mechanical difficulty), it may be activated again without ramp-up if PSOs have maintained constant visual and/or acoustic observation and no visual or acoustic detections of any marine mammal have occurred within the applicable exclusion zone. For any longer shutdown, pre-start clearance observation and ramp-up are required. For any shutdown at night or in periods of poor visibility (e.g., BSS 4 or greater), ramp-up is required, but if the shutdown period was brief and constant observation maintained, pre-start clearance watch is not required.
- ix. Testing of the acoustic source involving all elements requires ramp-up.

  Testing limited to individual source elements or strings does not require ramp-up but does require the pre-start clearance observation period.

#### (e) Shutdown requirements:

- i. Any PSO on duty has the authority to delay the start of survey operations or to call for shutdown of the acoustic source pursuant to these requirements.
- ii. The operator must establish and maintain clear lines of communication

directly between PSOs on duty and crew controlling the acoustic source to ensure that shutdown commands are conveyed swiftly while allowing PSOs to maintain watch.

- iii. When both visual and acoustic PSOs are on duty, all detections must be immediately communicated to the remainder of the on-duty PSO team for potential verification of visual observations by the acoustic PSO or of acoustic detections by visual PSOs.
- iv. When the airgun array is active (i.e., anytime one or more airguns is active, including during ramp-up) and (1) a marine mammal appears within or enters the applicable exclusion zone and/or (2) a marine mammal (excluding delphinids) is detected acoustically and localized within the applicable exclusion zone, the acoustic source must be shut down. When shutdown is called for by a PSO, the acoustic source must be immediately deactivated and any dispute resolved only following deactivation.
- v. The extended 1,500-m exclusion zone must be applied upon detection (visual or acoustic) of a baleen whale, sperm whale, beaked whale, or *Kogia* spp. within the zone.
- vi. Shutdown requirements are waived for dolphins of the following genera: *Tursiops*, *Stenella*, *Steno*, and *Lagenodelphis*. If a delphinid is visually detected within the exclusion zone, no shutdown is required unless the PSO confirms the individual to be of a genus other than those listed above, in which case a shutdown is required. Acoustic detection of delphinids does not require shutdown.
- vii. If there is uncertainty regarding identification or localization, PSOs may use best professional judgment in making the decision to call for a shutdown.
- viii. Upon implementation of shutdown, the source may be reactivated after the marine mammal(s) has been observed exiting the applicable exclusion zone or following a 30-minute clearance period with no further detection of the marine mammal(s).
- (f) *Entanglement avoidance*. To avoid the risk of entanglement, if conducting surveys using ocean-bottom nodes or similar gear the Holder must:
  - i. Use negatively buoyant coated wire-core tether cable;
  - ii. Retrieve all lines immediately following completion of the survey; and
  - iii. Attach acoustic pingers directly to the coated tether cable; acoustic

releases should not be used.

- (g) Vessel strike avoidance. The Holder must adhere to the following requirements:
  - i. Vessel operators and crews must maintain a vigilant watch for all marine mammals and must slow down, stop their vessel, or alter course, as appropriate and regardless of vessel size, to avoid striking any marine mammal. A visual observer aboard the vessel must monitor a vessel strike avoidance zone around the vessel, which shall be defined according to the parameters stated in this subsection. Visual observers monitoring the vessel strike avoidance zone may be third-party observers (i.e., PSOs) or crew members, but crew members responsible for these duties must be provided sufficient training to distinguish marine mammals from other phenomena and broadly to identify a marine mammal as a baleen whale, sperm whale, or other marine mammal;
  - ii. Vessel speeds must be reduced to 10 kn or less when mother/calf pairs, pods, or large assemblages of marine mammals are observed near a vessel;
  - iii. All vessels must maintain a minimum separation distance of 500 m from baleen whales;
  - iv. All vessels must maintain a minimum separation distance of 100 m from sperm whales;
  - v. All vessels must, to the maximum extent practicable, attempt to maintain a minimum separation distance of 50 m from all other marine mammals, with an exception made for those animals that approach the vessel; and
  - vi. When marine mammals are sighted while a vessel is underway, the vessel must take action as necessary to avoid violating the relevant separation distance, e.g., attempt to remain parallel to the animal's course, avoid excessive speed or abrupt changes in direction until the animal has left the area. If marine mammals are sighted within the relevant separation distance, the vessel must reduce speed and shift the engine to neutral, not engaging the engines until animals are clear of the area. This does not apply to any vessel towing gear or any vessel that is navigationally constrained.
  - vii. These requirements do not apply in any case where compliance would create an imminent and serious threat to a person or vessel or to the extent that a vessel is restricted in its ability to maneuver and, because of the restriction, cannot comply.

#### 5. Monitoring Requirements

#### (a) PSO qualifications:

- i. PSOs must successfully complete relevant, acceptable training, including completion of all required coursework and passing (80 percent or greater) a written and/or oral examination developed for the training program.
- ii. PSOs must have successfully attained a bachelor's degree from an accredited college or university with a major in one of the natural sciences, a minimum of 30 semester hours or equivalent in the biological sciences, and at least one undergraduate course in math or statistics. The educational requirements may be waived if the PSO has acquired the relevant skills through alternate experience. Requests for such a waiver must be submitted to NMFS and shall include written justification. Requests will be granted or denied (with justification) by NMFS within one week of receipt of submitted information. Alternate experience that may be considered includes, but is not limited to:
  - (A) secondary education and/or experience comparable to PSO duties;
  - (B) previous work experience conducting academic, commercial, or government-sponsored marine mammal surveys; or
  - (C) previous work experience as a PSO; the PSO should demonstrate good standing and consistently good performance of PSO duties.
- (b) *Equipment*. The Holder is required to:
  - i. Provide PSOs with bigeye binoculars (e.g., 25 x 150; 2.7 view angle; individual ocular focus; height control) of appropriate quality solely for PSO use. These must be pedestal-mounted on the deck at the most appropriate vantage point that provides for optimal sea surface observation, PSO safety, and safe operation of the vessel.
  - ii. For each vessel required to use a PAM system, provide a PAM system that has been verified and tested by an experienced acoustic PSO who will be using it during the trip for which monitoring is required;
  - iii. Work with the selected third-party observer provider to ensure PSOs have all equipment (including backup equipment) needed to adequately perform necessary tasks, including accurate determination of distance and bearing to observed marine mammals. (Equipment specified in A. through G. below may be provided by an individual PSO, the third-party observer provider, or the LOA-holder, but the LOA-holder is responsible for ensuring PSOs have the proper equipment required to perform the duties specified herein.) Such equipment, at a minimum, must include:

- (A) Reticle binoculars (e.g., 7 x 50) of appropriate quality (at least one per PSO, plus backups);
- (B) Global Positioning Unit (GPS) (plus backup);
- (C) Digital camera with a telephoto lens (the camera or lens should also have an image stabilization system) that is at least 300 mm or equivalent on a full-frame single lens reflex (SLR) (plus backup);
- (D) Compass (plus backup);
- (E) Radios for communication among vessel crew and PSOs (at least one per PSO, plus backups); and
- (F) Any other tools necessary to adequately perform necessary PSO tasks.
- (c) Data collection. PSOs must use standardized electronic data forms. PSOs must record detailed information about any implementation of mitigation requirements, including the distance of marine mammals to the acoustic source and description of specific actions that ensued, the behavior of the animal(s), any observed changes in behavior before and after implementation of mitigation, and if shutdown was implemented, the length of time before any subsequent ramp-up or activation of the acoustic source. If required mitigation was not implemented, PSOs must record a description of the circumstances. At a minimum, the following information should be recorded:
  - Vessel names (source vessel and other vessels associated with survey), vessel size and type, maximum speed capability of vessel, port of origin, and call signs;
  - ii. PSO names and affiliations;
  - iii. Dates of departures and returns to port with port name;
  - iv. Dates of and participants in PSO briefings;
  - v. Dates and times (Greenwich Mean Time) of survey effort and times corresponding with PSO effort;
  - vi. Vessel location (latitude/longitude) when survey effort began and ended and vessel location at beginning and end of visual PSO duty shifts;
  - vii. Vessel location at 30-second intervals (if software capability allows) or 5-minute intervals (if location must be manually recorded);

- viii. Vessel heading and speed at beginning and end of visual PSO duty shifts and upon any line change;
- ix. Environmental conditions while on visual survey (at beginning and end of PSO shift and whenever conditions changed significantly), including Beaufort sea state and any other relevant weather conditions including cloud cover, fog, sun glare, and overall visibility to the horizon;
- x. Vessel location when environmental conditions change significantly;
- xi. Factors that may have contributed to impaired observations during each PSO shift change or as needed as environmental conditions change (e.g., vessel traffic, equipment malfunctions);
- xii. Survey activity information, such as acoustic source power output while in operation, number and volume of airguns operating in an array, tow depth of an acoustic source, and any other notes of significance (i.e., pre-start clearance, ramp-up, shutdown, testing, shooting, ramp-up completion, end of operations, streamers, etc.); and
- xiii. Upon visual observation of a marine mammal, the following information:
  - (A) Watch status (sighting made by PSO on/off effort, opportunistic, crew, alternate vessel/platform);
  - (B) PSO who sighted the animal and PSO location (including height above water) at time of sighting;
  - (C) Time of sighting;
  - (D) Vessel coordinates at time of sighting;
  - (E) Water depth;
  - (F) Direction of vessel's travel (compass direction);
  - (G) Speed of the vessel(s) from which the observation was made;
  - (H) Direction of animal's travel relative to the vessel;
  - (I) Pace of the animal;
  - (J) Estimated distance to the animal (and method of estimating distance) and its heading relative to vessel at initial sighting;
  - (K) Identification of the animal (e.g., genus/species, lowest possible

- taxonomic level, or unidentified), PSO confidence in identification, and the composition of the group if there is a mix of species;
- (L) Estimated number of animals (high/low/best);
- (M) Estimated number of animals by cohort (adults, juveniles, group composition, etc.);
- (N) Description (as many distinguishing features as possible of each individual seen, including length, shape, color, pattern, scars or markings, shape and size of dorsal fin, shape of head, and blow characteristics);
- (O) Detailed behavior observations (e.g., number of blows/breaths, number of surfaces, breaching, spyhopping, diving, feeding, traveling; as explicit and detailed as possible; note any observed changes in behavior), including an assessment of behavioral responses to survey activity;
- (P) Animal's closest point of approach (CPA) and/or closest distance from any element of the acoustic source;
- (Q) Platform activity at time of sighting (e.g., deploying, recovering, testing, shooting, data acquisition, other); and
- (R) Description of any actions implemented in response to the sighting (e.g., delays, shutdown, ramp-up) and time and location of the action.
- xiv. Upon acoustic detection of a marine mammal using a PAM system, the following information:
  - (A) An acoustic encounter identification number, and whether the detection was linked with a visual sighting;
  - (B) Date and time when first and last heard;
  - (C) Types and nature of sounds heard (e.g., clicks, whistles, creaks, burst pulses, continuous, sporadic, strength of signal); and
  - (D) Any additional information recorded such as water depth of the hydrophone array, bearing of the animal to the vessel (if determinable), species or taxonomic group (if determinable), spectrogram screenshot, and any other notable information.

#### 6. Reporting Requirements

#### (a) Annual reporting:

- i. The Holder must submit a summary report to NMFS on all activities and monitoring results within 90 days of the completion of the survey or expiration of the LOA, whichever comes sooner, and must include all information described above under section 5(c) of this LOA. If an issued LOA is valid for greater than one year, the summary report must be submitted on an annual basis.
- ii. The report must describe activities conducted and sightings of marine mammals, must provide full documentation of methods, results, and interpretation pertaining to all monitoring, and must summarize the dates and locations of survey operations and all marine mammal sightings (dates, times, locations, activities, associated survey activities, and information regarding locations where the acoustic source was used). In addition to the report, all raw observational data must be made available to NMFS.
- iii. For operations requiring the use of PAM, the report must include a validation document concerning the use of PAM, which should include necessary noise validation diagrams and demonstrate whether background noise levels on the PAM deployment limited achievement of the planned detection goals. Copies of any vessel self-noise assessment reports must be included with the report.
- iv. The Holder must provide geo-referenced time-stamped vessel tracklines for all time periods in which airguns (full array or single) were operating. Tracklines must include points recording any change in airgun status (e.g., when the airguns began operating, when they were turned off). GIS files must be provided in ESRI shapefile format and include the UTC date and time, latitude in decimal degrees, and longitude in decimal degrees. All coordinates must be referenced to the WGS84 geographic coordinate system.
- v. The draft report must be accompanied by a certification from the lead PSO as to the accuracy of the report, and the lead PSO may submit directly to NMFS a statement concerning implementation and effectiveness of the required mitigation and monitoring.
- vi. A final report must be submitted within 30 days following resolution of any comments on the draft report.
- (b) Comprehensive reporting. The Holder must contribute to the compilation and analysis of data for inclusion in an annual synthesis report addressing all data collected and reported through annual reporting in each calendar year. The

synthesis period shall include all annual reports deemed to be final by NMFS in a given one-year reporting period. The report must be submitted to NMFS within 90 days following the end of a given one-year reporting period.

- (c) Reporting of injured or dead marine mammals:
  - i. In the event that personnel involved in the survey activities discover an injured or dead marine mammal, the Holder must report the incident to the Office of Protected Resources (OPR), NMFS and to the Southeast Regional Stranding Network as soon as feasible. The report must include the following information:
    - (A) Time, date, and location (latitude/longitude) of the first discovery (and updated location information if known and applicable);
    - (B) Species identification (if known) or description of the animal(s) involved;
    - (C) Condition of the animal(s) (including carcass condition if the animal is dead);
    - (D) Observed behaviors of the animal(s), if alive;
    - (E) If available, photographs or video footage of the animal(s); and
    - (F) General circumstances under which the animal was discovered.
  - ii. In the event of a ship strike of a marine mammal by any vessel involved in the survey activities, the LOA-holder must report the incident to OPR, NMFS and to the Southeast Regional Stranding Network as soon as feasible. The report must include the following information:
    - (A) Time, date, and location (latitude/longitude) of the incident;
    - (B) Species identification (if known) or description of the animal(s) involved:
    - (C) Vessel's speed during and leading up to the incident;
    - (D) Vessel's course/heading and what operations were being conducted (if applicable);
    - (E) Status of all sound sources in use;
    - (F) Description of avoidance measures/requirements that were in place at the time of the strike and what additional measures were taken,

- if any, to avoid strike;
- (G) Environmental conditions (e.g., wind speed and direction, Beaufort sea state, cloud cover, visibility) immediately preceding the strike;
- (H) Estimated size and length of animal that was struck;
- (I) Description of the behavior of the marine mammal immediately preceding and following the strike;
- (J) If available, description of the presence and behavior of any other marine mammals immediately preceding the strike;
- (K) Estimated fate of the animal (e.g., dead, injured but alive, injured and moving, blood or tissue observed in the water, status unknown, disappeared); and
- (L) To the extent practicable, photographs or video footage of the animal(s).

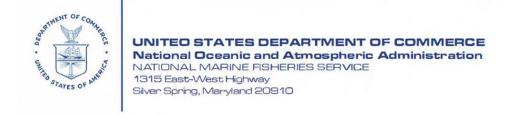
#### 7. Actions to Minimize Additional Harm to Live-Stranded (or Milling) Marine Mammals

- (a) In the event of a live stranding (or near-shore atypical milling) event within 50 km of the survey operations, where the NMFS stranding network is engaged in herding or other interventions to return animals to the water, the Director of OPR, NMFS (or designee) will advise the Holder of the need to implement shutdown procedures for all active acoustic sources operating within 50 km of the stranding. Shutdown procedures for live stranding or milling marine mammals include the following:
  - i. If at any time, the marine mammal(s) die or are euthanized, or if herding/intervention efforts are stopped, the Director of OPR, NMFS (or designee) will advise the LOA-holder that the shutdown around the animals' location is no longer needed.
  - ii. Otherwise, shutdown procedures will remain in effect until the Director of OPR, NMFS (or designee) determines and advises the LOA-holder that all live animals involved have left the area (either of their own volition or following an intervention).
  - iii. If further observations of the marine mammals indicate the potential for re-stranding, additional coordination with the LOA-holder will be required to determine what measures are necessary to minimize that likelihood (e.g., extending the shutdown or moving operations farther away) and to implement those measures as appropriate.

- (b) If NMFS determines that the circumstances of any marine mammal stranding found in the vicinity of the activity suggest investigation of the association with survey activities is warranted, and an investigation into the stranding is being pursued, NMFS will submit a written request to the LOA-holder indicating that the following initial available information must be provided as soon as possible, but no later than 7 business days after the request for information. In the event that the investigation is still inconclusive, the investigation of the association of the survey activities is still warranted, and the investigation is still being pursued, NMFS may provide additional information requests, in writing, regarding the nature and location of survey operations prior to the time period above.
  - i. Status of all sound source use in the 48 hours preceding the estimated time of stranding and within 50 km of the discovery/notification of the stranding by NMFS; and
  - ii. If available, description of the behavior of any marine mammal(s) observed preceding (i.e., within 48 hours and 50 km) and immediately after the discovery of the stranding.
- 8. This Authorization may be modified, suspended or revoked if the Holder fails to abide by the conditions prescribed herein (including, but not limited to, failure to comply with monitoring or reporting requirements), or if NMFS determines: (1) the authorized taking is likely to have or is having more than a negligible impact on the species or stocks of affected marine mammals, or (2) the prescribed measures are likely not or are not effecting the least practicable adverse impact on the affected species or stocks and their habitat.

For Kimberly Damon-Randall
Director,
Office of Protected Resources,
National Marine Fisheries Service.

Common name	Scientific name	Level A	Level B
		harassment	harassment
Sperm whale	Physeter macrocephalus	0	659
Pygmy/Dwarf sperm whale	Kogia spp.	20	278
Beaked whales	Ziphius cavirostris/ Mesoplodon spp.	0	4,080
Rough-toothed dolphin	Steno bredanensis	0	734
Bottlenose dolphin	Tursiops truncatus	0	1,430
Clymene dolphin	Stenella clymene	0	1,990
Atlantic spotted dolphin	Stenella frontalis	0	567
Pantropical spotted dolphin	Stenella attenuata	0	15,211
Spinner dolphin	Stenella longirostris	0	1,292
Striped dolphin	Stenella coeruleoalba	0	925
Fraser's dolphin	Lagenodelphis hosei	0	282
Risso's dolphin	Grampus griseus	0	432
Melon-headed whale	Peponocephala electra	0	1,293
Pygmy killer whale	Feresa attenuata	0	490
False killer whale	Pseudorca crassidens	0	614
Killer whale	Orcinus orca	0	7
Short-finned pilot whale	Globicephala macrorhynchus	0	219



#### LETTER OF AUTHORIZATION

CGG and its designees are hereby authorized under section 101(a)(5)(A) of the Marine Mammal Protection Act (MMPA; 16 U.S.C. 1371(a)(5)(A)) to take marine mammals incidental to geophysical survey activities in the Gulf of Mexico, subject to the provisions of the MMPA and the Regulations Governing Taking Marine Mammals Incidental to Geophysical Survey Activities in the Gulf of Mexico (50 CFR Part 217, Subpart S) (Regulations).

- 1. This Letter of Authorization (LOA) is valid through October 17, 2024.
- 2. This LOA authorizes take incidental to the specified geophysical survey activities (3D ocean bottom node survey in the Walker Ridge and Green Canyon areas) described in the LOA request.

#### 3. General Conditions

- (a) A copy of this LOA must be in the possession of the Holder of the Authorization (Holder), vessel operator, other relevant personnel, the lead protected species observer (PSO), and any other relevant designees operating under the authority of the LOA.
- (b) The species and/or stocks authorized for taking are listed in Table 1. Authorized take, by Level A and Level B harassment only, is limited to the species and numbers listed in Table 1.
- (c) The taking by serious injury or death of any of the species listed in Table 1 or any taking of any other species of marine mammal is prohibited and may result in the modification, suspension, or revocation of this IHA. Any taking exceeding the authorized amounts listed in Table 1 is prohibited and may result in the modification, suspension, or revocation of this IHA.
- (d) The Holder must instruct relevant vessel personnel with regard to the authority of the protected species monitoring team (PSO team), and must ensure that relevant vessel personnel and PSO team participate in a joint onboard briefing, led by the vessel operator and lead PSO, prior to beginning work to ensure that responsibilities, communication procedures, protected species monitoring protocols, operational procedures, and LOA requirements are clearly understood. This briefing must be repeated when relevant new personnel join the survey operations before work involving those personnel commences.
- (e) The acoustic source must be deactivated when not acquiring data or preparing to acquire data, except as necessary for testing. Unnecessary use of the acoustic source must be avoided. Notified operational capacity (i.e., total array volume) (not including redundant backup airguns) must not be exceeded during the survey,



except where unavoidable for source testing and calibration purposes. All occasions where activated source volume exceeds notified operational capacity must be communicated to the PSO(s) on duty and fully documented. The lead PSO must be granted access to relevant instrumentation documenting acoustic source power and/or operational volume.

#### (f) PSO requirements:

- i. LOA-holders must use independent, dedicated, qualified PSOs, meaning that the PSOs must be employed by a third-party observer provider, must have no tasks other than to conduct observational effort, collect data, and communicate with and instruct relevant vessel crew with regard to the presence of protected species and mitigation requirements (including brief alerts regarding maritime hazards), and must be qualified pursuant to section 5(a) of this LOA. Acoustic PSOs are required to complete specialized training for operating passive acoustic monitoring (PAM) systems and are encouraged to have familiarity with the vessel on which they will be working. PSOs may act as both acoustic and visual observers (but not simultaneously), so long as they demonstrate that their training and experience are sufficient to perform each task.
- ii. The Holder must submit PSO resumes for NMFS review and approval prior to commencement of the survey (submit to nmfs.psoreview@noaa.gov). Resumes should include dates of training and any prior NMFS approval, as well as dates and description of last experience, and must be accompanied by information documenting successful completion of an acceptable training course. NMFS is allowed one week to approve PSOs from the time that the necessary information is received by NMFS, after which PSOs meeting the minimum requirements will automatically be considered approved.
- iii. At least one visual PSO and two acoustic PSOs aboard each acoustic source vessel must have a minimum of 90 days at-sea experience working in those roles, respectively, with no more than eighteen months elapsed since the conclusion of the at-sea experience. One visual PSO with such experience must be designated as the lead for the entire PSO team. The lead must coordinate duty schedules and roles for the PSO team and serve as the primary point of contact for the vessel operator. (Note that the responsibility of coordinating duty schedules and roles may instead be assigned to a shore-based, third-party monitoring coordinator.) To the maximum extent practicable, the lead PSO must devise the duty schedule such that experienced PSOs are on duty with those PSOs with appropriate training but who have not yet gained relevant experience.

#### 4. Mitigation Requirements

- (a) Visual monitoring requirements:
  - i. During survey operations (i.e., any day on which use of the acoustic source is planned to occur, and whenever the acoustic source is in the water, whether activated or not), a minimum of two PSOs must be on duty and conducting visual observations at all times during daylight hours (i.e., from 30 minutes prior to sunrise through 30 minutes following sunset).
  - ii. Visual monitoring must begin not less than 30 minutes prior to ramp-up and must continue until one hour after use of the acoustic source ceases or until 30 minutes past sunset.
  - iii. Visual PSOs must coordinate to ensure 360° visual coverage around the vessel from the most appropriate observation posts, and must conduct visual observations using binoculars and the naked eye while free from distractions and in a consistent, systematic, and diligent manner.
  - iv. Visual PSOs must immediately communicate all observations of marine mammals to the on-duty acoustic PSO, including any determination by the PSO regarding species identification, distance, and bearing and the degree of confidence in the determination.
  - v. Any observations of marine mammals by crew members aboard any vessel associated with the survey must be relayed to the PSO team.
  - vi. During good conditions (e.g., daylight hours; Beaufort sea state (BSS) 3 or less), visual PSOs must conduct observations when the acoustic source is not operating for comparison of sighting rates and behavior with and without use of the acoustic source and between acquisition periods, to the maximum extent practicable.
  - vii. Visual PSOs may be on watch for a maximum of two consecutive hours followed by a break of at least one hour between watches and may conduct a maximum of 12 hours of observation per 24-hour period. NMFS may grant an exception for LOA applicants that demonstrate such a "two hours on/one hour off" duty cycle is not practicable, in which case visual PSOs will be subject to a maximum of four consecutive hours on watch followed by a break of at least two hours between watches. Combined observational duties (visual and acoustic but not at the same time) must not exceed 12 hours per 24-hour period for any individual PSO.

#### (b) Acoustic monitoring requirements:

i. All source vessels must use a towed PAM system at all times when operating in waters deeper than 100 m, which must be monitored by a minimum of one acoustic PSO beginning at least 30 minutes prior to

ramp-up, at all times during use of the acoustic source, and until one hour after use of the acoustic source ceases. "PAM system" refers to calibrated hydrophone arrays with full system redundancy to detect, identify, and estimate distance and bearing to vocalizing cetaceans, coupled with appropriate software to aid monitoring and listening by a PAM operator skilled in bioacoustics analysis and computer system specifications capable of running appropriate software. The PAM system must have at least one calibrated hydrophone (per each deployed hydrophone type and/or set) sufficient for determining whether background noise levels on the towed PAM system are sufficiently low to meet performance expectations. Applicants must provide a PAM plan including description of the hardware and software proposed for use prior to proceeding with any survey where PAM is required.

- ii. Acoustic PSOs must immediately communicate all detections of marine mammals to visual PSOs (when visual PSOs are on duty), including any determination by the PSO regarding species identification, distance, and bearing, and the degree of confidence in the determination.
- iii. Acoustic PSOs may be on watch for a maximum of four consecutive hours followed by a break of at least two hours between watches, and may conduct a maximum of 12 hours of observation per 24-hour period. Combined observational duties (visual and acoustic but not at the same time) must not exceed 12 hours per 24-hour period for any individual PSO.
- iv. Survey activity may continue for 30 minutes when the PAM system malfunctions or is damaged, while the PAM operator diagnoses the issue. If the diagnosis indicates that the PAM system must be repaired to solve the problem, operations may continue for an additional two hours without acoustic monitoring during daylight hours only under the following conditions:
  - (A) Sea state is less than or equal to BSS 4;
  - (B) No marine mammals (excluding delphinids) detected solely by PAM in the applicable exclusion zone in the previous two hours;
  - (C) NMFS is notified via email as soon as practicable with the time and location in which operations began occurring without an active PAM system; and
  - (D) Operations with an active acoustic source, but without an operating PAM system, do not exceed a cumulative total of four hours in any 24-hour period.

- (c) PSOs must establish and monitor applicable exclusion and buffer zones. These zones must be based upon the radial distance from the edges of the airgun array (rather than being based on the center of the array or around the vessel itself). During use of the acoustic source (i.e., anytime the acoustic source is active, including ramp-up), occurrence of marine mammals within the relevant buffer zone (but outside the exclusion zone) should be communicated to the operator to prepare for the potential shutdown of the acoustic source.
  - i. Two exclusion zones are defined, depending on the species and context. A standard exclusion zone encompassing the area at and below the sea surface out to a radius of 500 meters from the edges of the airgun array (0-500 m) is defined. For special circumstances (defined at 4(e)(v) of this LOA), the exclusion zone encompasses an extended distance of 1,500 meters (0-1,500 m).
  - ii. During pre-start clearance monitoring (i.e., before ramp-up begins), the buffer zone acts as an extension of the exclusion zone in that observations of marine mammals within the buffer zone would also preclude airgun operations from beginning (i.e., ramp-up). For all marine mammals (except where superseded by the extended 1,500-m exclusion zone), the buffer zone encompasses the area at and below the sea surface from the edge of the 0-500 meter exclusion zone out to a radius of 1,000 meters from the edges of the airgun array (500-1,000 m). The buffer zone is not applicable when the exclusion zone is greater than 500 meters, i.e., the observational focal zone is not increased beyond 1,500 meters.
- (d) A ramp-up procedure, involving a step-wise increase in the number of airguns firing and total active array volume until all operational airguns are activated and the full volume is achieved, is required at all times as part of the activation of the acoustic source. A 30-minute pre-start clearance observation period must occur prior to the start of ramp-up. The Holder must adhere to the following pre-start clearance and ramp-up requirements:
  - i. The operator must notify a designated PSO of the planned start of ramp-up as agreed upon with the lead PSO; the notification time should not be less than 60 minutes prior to the planned ramp-up.
  - ii. Ramp-ups must be scheduled so as to minimize the time spent with source activated prior to reaching the designated run-in.
  - iii. A designated PSO must be notified again immediately prior to initiating ramp-up procedures and the operator must receive confirmation from the PSO to proceed.
  - iv. Ramp-up must not be initiated if any marine mammal is within the applicable exclusion or buffer zone. If a marine mammal is observed

within the exclusion zone or the buffer zone during the 30-minute pre-start clearance period, ramp-up must not begin until the animal(s) has been observed exiting the zones or until an additional time period has elapsed with no further sightings (15 minutes for small delphinids and 30 minutes for all other species).

- v. Ramp-up must begin by activating a single airgun of the smallest volume in the array and shall continue in stages by doubling the number of active elements at the commencement of each stage, with each stage of approximately the same duration. Total duration must not be less than 20 minutes. The operator must provide information to the PSO documenting that appropriate procedures were followed.
- vi. Ramp-up must cease and the source shut down upon observation of marine mammals within the applicable exclusion zone. Once ramp-up has begun, observations of marine mammals within the buffer zone do not require shutdown.
- vii. Ramp-up may occur at times of poor visibility, including nighttime, if appropriate acoustic monitoring has occurred with no detections of a marine mammal other than delphinids in the 30 minutes prior to beginning ramp-up. Acoustic source activation may only occur at night where operational planning cannot reasonably avoid such circumstances.
- viii. If the acoustic source is shut down for brief periods (i.e., less than 30 minutes) for reasons other than implementation of prescribed mitigation (e.g., mechanical difficulty), it may be activated again without ramp-up if PSOs have maintained constant visual and/or acoustic observation and no visual or acoustic detections of any marine mammal have occurred within the applicable exclusion zone. For any longer shutdown, pre-start clearance observation and ramp-up are required. For any shutdown at night or in periods of poor visibility (e.g., BSS 4 or greater), ramp-up is required, but if the shutdown period was brief and constant observation maintained, pre-start clearance watch is not required.
- ix. Testing of the acoustic source involving all elements requires ramp-up.

  Testing limited to individual source elements or strings does not require ramp-up but does require the pre-start clearance observation period.

#### (e) Shutdown requirements:

- i. Any PSO on duty has the authority to delay the start of survey operations or to call for shutdown of the acoustic source pursuant to these requirements.
- ii. The operator must establish and maintain clear lines of communication

directly between PSOs on duty and crew controlling the acoustic source to ensure that shutdown commands are conveyed swiftly while allowing PSOs to maintain watch.

- iii. When both visual and acoustic PSOs are on duty, all detections must be immediately communicated to the remainder of the on-duty PSO team for potential verification of visual observations by the acoustic PSO or of acoustic detections by visual PSOs.
- iv. When the airgun array is active (i.e., anytime one or more airguns is active, including during ramp-up) and (1) a marine mammal appears within or enters the applicable exclusion zone and/or (2) a marine mammal (excluding delphinids) is detected acoustically and localized within the applicable exclusion zone, the acoustic source must be shut down. When shutdown is called for by a PSO, the acoustic source must be immediately deactivated and any dispute resolved only following deactivation.
- v. The extended 1,500-m exclusion zone must be applied upon detection (visual or acoustic) of a baleen whale, sperm whale, beaked whale, or *Kogia* spp. within the zone.
- vi. Shutdown requirements are waived for dolphins of the following genera: *Tursiops*, *Stenella*, *Steno*, and *Lagenodelphis*. If a delphinid is visually detected within the exclusion zone, no shutdown is required unless the PSO confirms the individual to be of a genus other than those listed above, in which case a shutdown is required. Acoustic detection of delphinids does not require shutdown.
- vii. If there is uncertainty regarding identification or localization, PSOs may use best professional judgment in making the decision to call for a shutdown.
- viii. Upon implementation of shutdown, the source may be reactivated after the marine mammal(s) has been observed exiting the applicable exclusion zone or following a 30-minute clearance period with no further detection of the marine mammal(s).
- (f) *Entanglement avoidance*. To avoid the risk of entanglement, if conducting surveys using ocean-bottom nodes or similar gear the Holder must:
  - i. Use negatively buoyant coated wire-core tether cable;
  - ii. Retrieve all lines immediately following completion of the survey; and
  - iii. Attach acoustic pingers directly to the coated tether cable; acoustic

releases should not be used.

- (g) Vessel strike avoidance. The Holder must adhere to the following requirements:
  - i. Vessel operators and crews must maintain a vigilant watch for all marine mammals and must slow down, stop their vessel, or alter course, as appropriate and regardless of vessel size, to avoid striking any marine mammal. A visual observer aboard the vessel must monitor a vessel strike avoidance zone around the vessel, which shall be defined according to the parameters stated in this subsection. Visual observers monitoring the vessel strike avoidance zone may be third-party observers (i.e., PSOs) or crew members, but crew members responsible for these duties must be provided sufficient training to distinguish marine mammals from other phenomena and broadly to identify a marine mammal as a baleen whale, sperm whale, or other marine mammal;
  - ii. Vessel speeds must be reduced to 10 kn or less when mother/calf pairs, pods, or large assemblages of marine mammals are observed near a vessel;
  - iii. All vessels must maintain a minimum separation distance of 500 m from baleen whales;
  - iv. All vessels must maintain a minimum separation distance of 100 m from sperm whales;
  - v. All vessels must, to the maximum extent practicable, attempt to maintain a minimum separation distance of 50 m from all other marine mammals, with an exception made for those animals that approach the vessel; and
  - vi. When marine mammals are sighted while a vessel is underway, the vessel must take action as necessary to avoid violating the relevant separation distance, e.g., attempt to remain parallel to the animal's course, avoid excessive speed or abrupt changes in direction until the animal has left the area. If marine mammals are sighted within the relevant separation distance, the vessel must reduce speed and shift the engine to neutral, not engaging the engines until animals are clear of the area. This does not apply to any vessel towing gear or any vessel that is navigationally constrained.
  - vii. These requirements do not apply in any case where compliance would create an imminent and serious threat to a person or vessel or to the extent that a vessel is restricted in its ability to maneuver and, because of the restriction, cannot comply.

#### 5. Monitoring Requirements

#### (a) PSO qualifications:

- i. PSOs must successfully complete relevant, acceptable training, including completion of all required coursework and passing (80 percent or greater) a written and/or oral examination developed for the training program.
- ii. PSOs must have successfully attained a bachelor's degree from an accredited college or university with a major in one of the natural sciences, a minimum of 30 semester hours or equivalent in the biological sciences, and at least one undergraduate course in math or statistics. The educational requirements may be waived if the PSO has acquired the relevant skills through alternate experience. Requests for such a waiver must be submitted to NMFS and shall include written justification. Requests will be granted or denied (with justification) by NMFS within one week of receipt of submitted information. Alternate experience that may be considered includes, but is not limited to:
  - (A) secondary education and/or experience comparable to PSO duties;
  - (B) previous work experience conducting academic, commercial, or government-sponsored marine mammal surveys; or
  - (C) previous work experience as a PSO; the PSO should demonstrate good standing and consistently good performance of PSO duties.
- (b) *Equipment*. The Holder is required to:
  - i. Provide PSOs with bigeye binoculars (e.g., 25 x 150; 2.7 view angle; individual ocular focus; height control) of appropriate quality solely for PSO use. These must be pedestal-mounted on the deck at the most appropriate vantage point that provides for optimal sea surface observation, PSO safety, and safe operation of the vessel.
  - ii. For each vessel required to use a PAM system, provide a PAM system that has been verified and tested by an experienced acoustic PSO who will be using it during the trip for which monitoring is required;
  - iii. Work with the selected third-party observer provider to ensure PSOs have all equipment (including backup equipment) needed to adequately perform necessary tasks, including accurate determination of distance and bearing to observed marine mammals. (Equipment specified in A. through G. below may be provided by an individual PSO, the third-party observer provider, or the LOA-holder, but the LOA-holder is responsible for ensuring PSOs have the proper equipment required to perform the duties specified herein.) Such equipment, at a minimum, must include:

- (A) Reticle binoculars (e.g., 7 x 50) of appropriate quality (at least one per PSO, plus backups);
- (B) Global Positioning Unit (GPS) (plus backup);
- (C) Digital camera with a telephoto lens (the camera or lens should also have an image stabilization system) that is at least 300 mm or equivalent on a full-frame single lens reflex (SLR) (plus backup);
- (D) Compass (plus backup);
- (E) Radios for communication among vessel crew and PSOs (at least one per PSO, plus backups); and
- (F) Any other tools necessary to adequately perform necessary PSO tasks.
- (c) Data collection. PSOs must use standardized electronic data forms. PSOs must record detailed information about any implementation of mitigation requirements, including the distance of marine mammals to the acoustic source and description of specific actions that ensued, the behavior of the animal(s), any observed changes in behavior before and after implementation of mitigation, and if shutdown was implemented, the length of time before any subsequent ramp-up or activation of the acoustic source. If required mitigation was not implemented, PSOs must record a description of the circumstances. At a minimum, the following information should be recorded:
  - Vessel names (source vessel and other vessels associated with survey), vessel size and type, maximum speed capability of vessel, port of origin, and call signs;
  - ii. PSO names and affiliations;
  - iii. Dates of departures and returns to port with port name;
  - iv. Dates of and participants in PSO briefings;
  - v. Dates and times (Greenwich Mean Time) of survey effort and times corresponding with PSO effort;
  - vi. Vessel location (latitude/longitude) when survey effort began and ended and vessel location at beginning and end of visual PSO duty shifts;
  - vii. Vessel location at 30-second intervals (if software capability allows) or 5-minute intervals (if location must be manually recorded);

- viii. Vessel heading and speed at beginning and end of visual PSO duty shifts and upon any line change;
- ix. Environmental conditions while on visual survey (at beginning and end of PSO shift and whenever conditions changed significantly), including Beaufort sea state and any other relevant weather conditions including cloud cover, fog, sun glare, and overall visibility to the horizon;
- x. Vessel location when environmental conditions change significantly;
- xi. Factors that may have contributed to impaired observations during each PSO shift change or as needed as environmental conditions change (e.g., vessel traffic, equipment malfunctions);
- xii. Survey activity information, such as acoustic source power output while in operation, number and volume of airguns operating in an array, tow depth of an acoustic source, and any other notes of significance (i.e., pre-start clearance, ramp-up, shutdown, testing, shooting, ramp-up completion, end of operations, streamers, etc.); and
- xiii. Upon visual observation of a marine mammal, the following information:
  - (A) Watch status (sighting made by PSO on/off effort, opportunistic, crew, alternate vessel/platform);
  - (B) PSO who sighted the animal and PSO location (including height above water) at time of sighting;
  - (C) Time of sighting;
  - (D) Vessel coordinates at time of sighting;
  - (E) Water depth;
  - (F) Direction of vessel's travel (compass direction);
  - (G) Speed of the vessel(s) from which the observation was made;
  - (H) Direction of animal's travel relative to the vessel;
  - (I) Pace of the animal;
  - (J) Estimated distance to the animal (and method of estimating distance) and its heading relative to vessel at initial sighting;
  - (K) Identification of the animal (e.g., genus/species, lowest possible

- taxonomic level, or unidentified), PSO confidence in identification, and the composition of the group if there is a mix of species;
- (L) Estimated number of animals (high/low/best);
- (M) Estimated number of animals by cohort (adults, juveniles, group composition, etc.);
- (N) Description (as many distinguishing features as possible of each individual seen, including length, shape, color, pattern, scars or markings, shape and size of dorsal fin, shape of head, and blow characteristics);
- (O) Detailed behavior observations (e.g., number of blows/breaths, number of surfaces, breaching, spyhopping, diving, feeding, traveling; as explicit and detailed as possible; note any observed changes in behavior), including an assessment of behavioral responses to survey activity;
- (P) Animal's closest point of approach (CPA) and/or closest distance from any element of the acoustic source;
- (Q) Platform activity at time of sighting (e.g., deploying, recovering, testing, shooting, data acquisition, other); and
- (R) Description of any actions implemented in response to the sighting (e.g., delays, shutdown, ramp-up) and time and location of the action.
- xiv. Upon acoustic detection of a marine mammal using a PAM system, the following information:
  - (A) An acoustic encounter identification number, and whether the detection was linked with a visual sighting;
  - (B) Date and time when first and last heard;
  - (C) Types and nature of sounds heard (e.g., clicks, whistles, creaks, burst pulses, continuous, sporadic, strength of signal); and
  - (D) Any additional information recorded such as water depth of the hydrophone array, bearing of the animal to the vessel (if determinable), species or taxonomic group (if determinable), spectrogram screenshot, and any other notable information.

#### 6. Reporting Requirements

#### (a) Annual reporting:

- i. The Holder must submit a summary report to NMFS on all activities and monitoring results within 90 days of the completion of the survey or expiration of the LOA, whichever comes sooner, and must include all information described above under section 5(c) of this LOA. If an issued LOA is valid for greater than one year, the summary report must be submitted on an annual basis.
- ii. The report must describe activities conducted and sightings of marine mammals, must provide full documentation of methods, results, and interpretation pertaining to all monitoring, and must summarize the dates and locations of survey operations and all marine mammal sightings (dates, times, locations, activities, associated survey activities, and information regarding locations where the acoustic source was used). In addition to the report, all raw observational data must be made available to NMFS.
- iii. For operations requiring the use of PAM, the report must include a validation document concerning the use of PAM, which should include necessary noise validation diagrams and demonstrate whether background noise levels on the PAM deployment limited achievement of the planned detection goals. Copies of any vessel self-noise assessment reports must be included with the report.
- iv. The Holder must provide geo-referenced time-stamped vessel tracklines for all time periods in which airguns (full array or single) were operating. Tracklines must include points recording any change in airgun status (e.g., when the airguns began operating, when they were turned off). GIS files must be provided in ESRI shapefile format and include the UTC date and time, latitude in decimal degrees, and longitude in decimal degrees. All coordinates must be referenced to the WGS84 geographic coordinate system.
- v. The draft report must be accompanied by a certification from the lead PSO as to the accuracy of the report, and the lead PSO may submit directly to NMFS a statement concerning implementation and effectiveness of the required mitigation and monitoring.
- vi. A final report must be submitted within 30 days following resolution of any comments on the draft report.
- (b) Comprehensive reporting. The Holder must contribute to the compilation and analysis of data for inclusion in an annual synthesis report addressing all data collected and reported through annual reporting in each calendar year. The

synthesis period shall include all annual reports deemed to be final by NMFS in a given one-year reporting period. The report must be submitted to NMFS within 90 days following the end of a given one-year reporting period.

- (c) Reporting of injured or dead marine mammals:
  - i. In the event that personnel involved in the survey activities discover an injured or dead marine mammal, the Holder must report the incident to the Office of Protected Resources (OPR), NMFS and to the Southeast Regional Stranding Network as soon as feasible. The report must include the following information:
    - (A) Time, date, and location (latitude/longitude) of the first discovery (and updated location information if known and applicable);
    - (B) Species identification (if known) or description of the animal(s) involved;
    - (C) Condition of the animal(s) (including carcass condition if the animal is dead);
    - (D) Observed behaviors of the animal(s), if alive;
    - (E) If available, photographs or video footage of the animal(s); and
    - (F) General circumstances under which the animal was discovered.
  - ii. In the event of a ship strike of a marine mammal by any vessel involved in the survey activities, the LOA-holder must report the incident to OPR, NMFS and to the Southeast Regional Stranding Network as soon as feasible. The report must include the following information:
    - (A) Time, date, and location (latitude/longitude) of the incident;
    - (B) Species identification (if known) or description of the animal(s) involved:
    - (C) Vessel's speed during and leading up to the incident;
    - (D) Vessel's course/heading and what operations were being conducted (if applicable);
    - (E) Status of all sound sources in use;
    - (F) Description of avoidance measures/requirements that were in place at the time of the strike and what additional measures were taken.

- if any, to avoid strike;
- (G) Environmental conditions (e.g., wind speed and direction, Beaufort sea state, cloud cover, visibility) immediately preceding the strike;
- (H) Estimated size and length of animal that was struck;
- (I) Description of the behavior of the marine mammal immediately preceding and following the strike;
- (J) If available, description of the presence and behavior of any other marine mammals immediately preceding the strike;
- (K) Estimated fate of the animal (e.g., dead, injured but alive, injured and moving, blood or tissue observed in the water, status unknown, disappeared); and
- (L) To the extent practicable, photographs or video footage of the animal(s).

#### 7. Actions to Minimize Additional Harm to Live-Stranded (or Milling) Marine Mammals

- (a) In the event of a live stranding (or near-shore atypical milling) event within 50 km of the survey operations, where the NMFS stranding network is engaged in herding or other interventions to return animals to the water, the Director of OPR, NMFS (or designee) will advise the Holder of the need to implement shutdown procedures for all active acoustic sources operating within 50 km of the stranding. Shutdown procedures for live stranding or milling marine mammals include the following:
  - i. If at any time, the marine mammal(s) die or are euthanized, or if herding/intervention efforts are stopped, the Director of OPR, NMFS (or designee) will advise the LOA-holder that the shutdown around the animals' location is no longer needed.
  - ii. Otherwise, shutdown procedures will remain in effect until the Director of OPR, NMFS (or designee) determines and advises the LOA-holder that all live animals involved have left the area (either of their own volition or following an intervention).
  - iii. If further observations of the marine mammals indicate the potential for re-stranding, additional coordination with the LOA-holder will be required to determine what measures are necessary to minimize that likelihood (e.g., extending the shutdown or moving operations farther away) and to implement those measures as appropriate.

- (b) If NMFS determines that the circumstances of any marine mammal stranding found in the vicinity of the activity suggest investigation of the association with survey activities is warranted, and an investigation into the stranding is being pursued, NMFS will submit a written request to the LOA-holder indicating that the following initial available information must be provided as soon as possible, but no later than 7 business days after the request for information. In the event that the investigation is still inconclusive, the investigation of the association of the survey activities is still warranted, and the investigation is still being pursued, NMFS may provide additional information requests, in writing, regarding the nature and location of survey operations prior to the time period above.
  - i. Status of all sound source use in the 48 hours preceding the estimated time of stranding and within 50 km of the discovery/notification of the stranding by NMFS; and
  - ii. If available, description of the behavior of any marine mammal(s) observed preceding (i.e., within 48 hours and 50 km) and immediately after the discovery of the stranding.
- 8. This Authorization may be modified, suspended or revoked if the Holder fails to abide by the conditions prescribed herein (including, but not limited to, failure to comply with monitoring or reporting requirements), or if NMFS determines: (1) the authorized taking is likely to have or is having more than a negligible impact on the species or stocks of affected marine mammals, or (2) the prescribed measures are likely not or are not effecting the least practicable adverse impact on the affected species or stocks and their habitat.

Kimberly Damon-Randall
Director,
Office of Protected Resources,
National Marine Fisheries Service.

Common name	Scientific name	Level A	Level B
		harassment	harassment
Sperm whale	Physeter macrocephalus	0	659
Pygmy/Dwarf sperm whale	Kogia spp.	20	278
Beaked whales	Ziphius cavirostris/ Mesoplodon spp.	0	4,080
Rough-toothed dolphin	Steno bredanensis	0	734
Bottlenose dolphin	Tursiops truncatus	0	1,430
Clymene dolphin	Stenella clymene	0	1,990
Atlantic spotted dolphin	Stenella frontalis	0	567
Pantropical spotted dolphin	Stenella attenuata	0	15,211
Spinner dolphin	Stenella longirostris	0	1,292
Striped dolphin	Stenella coeruleoalba	0	925
Fraser's dolphin	Lagenodelphis hosei	0	282
Risso's dolphin	Grampus griseus	0	432
Melon-headed whale	Peponocephala electra	0	1,293
Pygmy killer whale	Feresa attenuata	0	490
False killer whale	Pseudorca crassidens	0	614
Killer whale	Orcinus orca	0	7
Short-finned pilot whale	Globicephala macrorhynchus	0	219

# Appendix A: Seismic Survey Mitigation and Protected Species Observer Protocols

This Appendix has been revised as of April 26, 2021, and replaces the original Appendix C (dated March 13, 2020). These protocols will be implemented by the Bureau of Ocean Energy Management (BOEM), the Bureau of Safety and Environmental Enforcement (BSEE), and provide guidelines to operators in complying with the Endangered Species Act (ESA; 16 U.S.C. §§ 1531-1544) and Marine Mammal Protection Act (MMPA; 16 U.S.C. §§1361-1423h). The measures contained herein apply to all seismic surveys approved by BOEM and associated with the federally regulated oil and gas program in the Gulf of Mexico.

#### Background

Geophysical surveys, including the use of airguns and airgun arrays may have an impact on marine wildlife. Many marine species are protected under the Endangered Species Act (ESA) and all marine mammals (including manatees) are protected under the Marine Mammal Protection Act (MMPA). The following Gulf of Mexico species are listed under the ESA:

ESA-listed Species common to the Gulf of Mexico		
Gulf of Mexico Bryde's Whale (Balaenoptera edeni)		
Sperm Whale ( <i>Physeter macrocephalus</i> )		
Green Turtle (Chelonia mydas) - North Atlantic DPS and South Atlantic DPS		
Hawksbill Turtle (Eretmochelys imbricata)		
Kemp's Ridley Turtle (Lepidochelys kempii)		
Leatherback Turtle ( <i>Dermochelys coriacea</i> ) - Northwest Atlantic DPS		
Loggerhead Turtle (Caretta caretta) – Northwest Atlantic Ocean DPS		
Gulf Sturgeon (Acipenser oxyrinchus desotoi)		
Oceanic Whitetip Shark (Carcharhinus longimanus)		
Giant Manta Ray ( <i>Manta birostris</i> )		
West Indian Manatee ( <i>Trichechus manatus</i> )*		
*M I L. d UC Fl I W:LIL: C		

\*Managed by the US Fish and Wildlife Service

Note that this list can change as other species are listed/delisted, and this protocol shall be applied to any ESA-listed protected species (and all marine mammals) that occur in the Gulf of Mexico, including rare and extralimital species.

BSEE and BOEM consult jointly with the National Marine Fisheries Service (NMFS) and the U.S. Fish and Wildlife Service (FWS) under Section 7 of the ESA to ensure that BOEM- or BSEE-authorized activities do not jeopardize the continued existence of ESA-listed species nor result in destruction or adverse modification of designated critical habitat. Incidental take of ESA-listed species is prohibited except as authorized pursuant to an Incidental Take Statement in the attached Biological Opinion. Incidental take of ESA-listed marine mammals cannot be exempted under the ESA unless also authorized under the MMPA. In this case, NMFS is

developing an incidental take regulation (ITR) to facilitate subsequent issuance of MMPA authorization (as applicable) to operators to authorize take incidental to seismic surveys. The proposed regulations would establish a framework for authorization of incidental take by Level A and Level B harassment through MMPA authorization (as applicable). Once an ITR and subsequent LOA is complete, the Biological Opinion and associated Incidental Take Statement may be amended to exempt take for Gulf of Mexico Bryde's whale and sperm whale, which are listed under the ESA. Following development of the ITRs, implementation could occur via issuance of MMPA authorization (as applicable and as Letters of Authorization [LOAs]) upon request from individual industry applicants planning specific seismic survey activities.

These protocols are the result of coordination between BOEM, BSEE, and NMFS and are based on: past and present mitigation measures; terms and conditions and reasonable and prudent measures identified in the attached Biological Opinion issued to the Bureaus; conditions, mitigation, monitoring, and reporting requirements identified in the MMPA ITR (50 CFR part 217 Subpart S); and NMFS' technical memorandum on standards for a protected species observer and data management program (Baker et al. 2013). BSEE is tasked as the lead agency for compiling lessee or operator reporting data required under current Biological Opinions applicable to both Bureaus. Therefore, while BOEM is issuing these protocols, all observer reports described herein must be submitted to BSEE as well as to NMFS where specified.

In order to protect ESA-listed species and marine mammals during seismic operations, seismic operators will be required to use protected species observers (PSOs) and follow specific seismic survey protocols when operating. These measures contained herein apply to all onlease ancillary activity surveys conducted under 30 CFR Part 550 and all off-lease surveys conducted under 30 CFR Part 551, regardless of water depth. Operators must demonstrate your compliance with these requirements by submitting to BSEE and NMFS reports as detailed below.

#### **Definitions**

Terms used in these protocols have the following meanings:

- Protected species means any species listed under the ESA and/or protected by the MMPA. The requirements discussed herein focus on marine mammals and sea turtles since these species are the most likely to be observed during seismic surveys. However, other ESA-listed species (e.g., giant manta rays) are also protected and observations of them should be reported as detailed below.
- 2. Airgun means a device that releases compressed air into the water column, creating an acoustical energy pulse with the purpose of penetrating the seafloor.
- 3. Deep penetration surveys are defined as surveys using airgun arrays with total volume greater than 1,500 in<sup>3</sup>. These surveys may in some cases collect return signals using sensors incorporated into ocean-bottom cables (OBC) or autonomous

- ocean-bottom nodes (OBN) placed on the seafloor. These surveys are also referred to as high energy surveys.
- 4. Shallow penetration surveys are defined as surveys using airgun arrays with total volume equal to or less than 1,500 in<sup>3</sup>, single airguns, boomers, or equivalent sources. These surveys are also referred to as low energy surveys.
- 5. Ramp-up (sometimes referred to as "soft start") means the gradual and systematic increase of emitted sound levels from an airgun array. Ramp-up begins by first activating a single airgun of the smallest volume, followed by doubling the number of active elements in stages until the full complement of an array's airguns are active. Each stage should be approximately the same duration, and the total duration should not be less than approximately 20 minutes for deep penetration surveys.
- 6. Shutdown of an airgun array means the immediate de-activation of all individual airgun elements of the array.
- 7. Exclusion zone means the area to be monitored for possible shutdown in order to reduce or eliminate the potential for injury of protected species. Two exclusion zonesare defined, depending on the species and context.
- 8. Buffer zone means an area beyond the exclusion zone to be monitored for the presence of protected species that may enter the exclusion zone. During pre-clearance monitoring (i.e., before ramp-up begins), the buffer zone also acts as an extension of the exclusion zone in that observations of marine mammals and sea turtles within the buffer zone would also prevent airgun operations from beginning (i.e. ramp-up). The buffer zone is not applicable for contexts that require an exclusion zone beyond 500 meters. The buffer zone encompasses the area at and below the sea surface from the edge of the 0–500 meter exclusion zone, out to a radius of 1000 meters from the edges of the airgun array (500–1,000 meters) The buffer zone is not applicable when the exclusion zone is greater than 500 meters, *i.e.*, the observational focal zone is not increased beyond 1,500 meters.
- 9. Visual monitoring means the use of trained protected species observers (herein referred to as visual PSOs) to scan the ocean surface visually for the presence of protected species. These observers must have successfully completed a visual observer training program as described below. The area to be scanned visually includes primarily the exclusion zone, but also the buffer zone. Visual monitoring of the exclusion zones and adjacent waters is intended to establish and, when visual conditions allow, maintain zones around the sound source that are clear of marine mammals and sea turtles, thereby reducing or eliminating the potential for injury. Visual monitoring of the buffer zone is intended to (1) provide additional protection to marine mammals and sea turtles and awareness and potential protection of other visual protected species that may be in the area during pre-clearance, and (2) during airgun use, aid in establishing and maintaining the exclusion zone by alerting the visual observer and crew of marine mammals and sea turtles that are outside of, but may approach and enter, the exclusion zone.
- 10. Acoustic monitoring means the use of trained personnel (sometimes referred to as

passive acoustic monitoring (PAM) operators, herein referred to as acoustic PSOs) to operate PAM equipment to acoustically detect the presence of marine mammals. These observers must have successfully completed a passive acoustic observer training program as described below. Acoustic monitoring is intended to further support visual monitoring in maintaining an exclusion zone around the sound source that is clear of marine mammals, in part for the purpose of reducing or eliminating the potential for injury. In cases where visual monitoring is not effective (e.g., due to weather, nighttime), acoustic monitoring may be used to allow certain activities to occur, as further detailed below.

#### General Requirements

- 1. A copy of a MMPA incidental take authorization (as applicable) and BOEM-approved Permit/Plan must be in the possession of the vessel operator, other relevant personnel, the lead PSO (see description below), and any other relevant designees operating under the authority of the MMPA authorization (as applicable) and BOEM Permit/Plan.
- 2. The MMPA authorization holder (as applicable) and BOEM-approved Permit/Plan holder shall instruct relevant vessel personnel with regard to the authority of the protected species monitoring team (PSO team), and shall ensure that relevant vessel personnel and the PSO team participate in a joint onboard briefing (hereafter PSO briefing) led by the vessel operator and lead PSO to ensure that responsibilities, communication procedures, protected species monitoring protocols, operational procedures, and MMPA authorization (as applicable) and BOEM Permit/Plan requirements are clearly understood. This PSO briefing must be repeated when relevant new personnel join the survey operations before work commences.
- 3. The acoustic source must be deactivated when not acquiring data or preparing to acquire data, except as necessary for testing. Unnecessary use of the acoustic source must be avoided. For surveys using airgun arrays as the acoustic source notified operational capacity (not including redundant backup airguns) must not be exceeded during the survey, except where unavoidable for source testing and calibration purposes. All occasions where activated source volume exceeds notified operational capacity must be communicated to the PSO(s) on duty and fully documented. The lead PSO must be granted access to relevant instrumentation documenting acoustic source power and/or operational volume.

# Protected Species Observers (PSOs, Visual and Acoustic) Qualifications

1. The MMPA authorization (as applicable) and BOEM-approved Permit/Plan holder must use independent, dedicated, trained visual and acoustic PSOs, meaning that the PSOs must be employed by a third-party observer provider, may have no tasks other than to conduct observational effort (visual or acoustic), collect data, and communicate

with and instruct relevant vessel crew with regard to the presence of protected species and mitigation requirements (including brief alerts regarding maritime hazards), and must have successfully completed an approved PSO training course appropriate for their designated task (visual or acoustic). Acoustic PSOs are required to complete specialized training for operating PAM systems and are encouraged to have familiarity with the vessel with which they will be working. PSOs can act as acoustic or visual observers (but not at the same time) as long as they demonstrate to NMFS (nmfs.psoreview@noaa.gov) that their training and experience are sufficient to perform necessary tasks. NMFS must review and approve PSO resumes accompanied by a relevant training course information packet that includes the name and qualifications (i.e., experience, training completed, or educational background) of the instructor(s), the course outline or syllabus, and course reference material as well as a document stating successful completion of the course. NMFS shall have one week to approve PSOs from the time that the necessary information is submitted by the BOEM-approved Permit/Plan holder, after which PSOs meeting the minimum requirements shall automatically be considered approved.

- 2. At least one visual and two acoustic PSOs (when required) aboard the vessel must have a minimum of 90 days at-sea experience working in those roles, respectively, with no more than 18 months elapsed since the conclusion of the at-sea experience. One visual PSO with such experience shall be designated as the lead for the entire protected species observation team. The lead shall coordinate duty schedules and roles for the PSO team and serve as primary point of contact for the vessel operator (the responsibility of coordinating duty schedules and roles may instead be assigned to a shore-based, third-party monitoring coordinator). To the maximum extent practicable, the lead PSO shall devise the duty schedule such that experienced PSOs are on duty with those PSOs with appropriate training but who have not yet gained relevant experience.
  - a. PSOs must successfully complete relevant training, including completion of all required coursework and passing (80 percent or greater) a written and/or oral examination developed for the training program. PSOs must have successfully attained a bachelor's degree from an accredited college or university with a major in one of the natural sciences, a minimum of 30 semester hours or

equivalent in the biological sciences, and at least one undergraduate course in math or statistics. The educational requirements may be waived if the PSO has acquired the relevant skills through alternate experience. Requests for such a waiver shall be submitted by the BOEM-approved Permit/Plan holder to NMFS (nmfs.psoreview@noaa.gov) and must include written justification. Requests shall be granted or denied (with justification) by NMFS within one week of receipt of submitted information. Alternate experience that may be considered includes, but is not limited to: (1) secondary education and/or experience comparable to PSO duties; (2) previous work experience conducting academic, commercial, or government-sponsored protected species surveys; or (3) previous work experience as a PSO; the PSO should demonstrate good standing and consistently good performance of PSO duties.

#### Equipment

The MMPA incidental take authorization (as applicable) and BOEM-approved Permit/Plan holder is required to:

- 1. Provide PSOs with bigeye binoculars (e.g., 25 x 150; 2.7 view angle; individual ocular focus; height control) of appropriate quality solely for PSO use. These shall be pedestal-mounted on the deck at the most appropriate vantage point that provides for optimal sea surface observation, PSO safety, and safe operation of the vessel.
- 2. Work with the selected third-party observer provider to ensure PSOs have all equipment (including backup equipment) needed to adequately perform necessary tasks, including accurate determination of distance and bearing to observed protected species. Such equipment, at a minimum, shall include:
  - a. Each vessel requiring PAM will include a passive acoustic monitoring system that has been verified and tested by an experienced acoustic PSO that will be using it during the trip for which monitoring is required.
  - b. Reticle binoculars (e.g., 7 x 50) of appropriate quality (at least one per PSO, plus backups)
  - c. Global Positioning Units (GPS) (plus backup)
  - d. Digital camera with a telephoto lens (the camera or lens should also have an image stabilization system) that is at least 300 mm or equivalent on a full-frame single lens reflex (SLR) (plus backup)
  - e. Radios for communication among vessel crewand PSOs (at least one per PSO, plus backups)
  - f. Any other tools necessary to adequately perform necessary PSO tasks.

Equipment specified in (a) through (g) above may be provided by an individual PSO, the third-party observer provider, or the MMPA authorization (as applicable) and BOEM-approved Permit/Plan holder but the latter is responsible for ensuring PSOs have the proper equipment required to perform the duties specified within these protocols.

#### Data Collection

PSOs must use standardized data collection forms. PSOsshall record detailed information about any implementation of mitigation requirements, including the distance of animals to the acoustic source and description of specific actions that ensued, the behavior of the animal(s), any observed changes in behavior before and after implementation of mitigation, and if shutdown was implemented, the length of time before any subsequent ramp-up of the acoustic source. If required mitigation was not implemented, PSOs should record a description of the circumstances. At a minimum, the following information must be recorded:

- 1. BOEM Permit/Plan number;
- 2. Vessel names (source vessel and other vessels associated with survey), vessel size and type, maximum speed capability of vessel, port of origin, and call signs;
- 3. PSO names and affiliations;
- 4. Dates of departures and returns to port with port name;
- 5. Date and participants of PSO briefings (as discussed in General Requirements. 2);
- 6. Dates and times (Greenwich Mean Time) of survey effort and times corresponding with PSO effort;
- 7. Vessel location (latitude/longitude) when survey effort began and ended and vessel location at beginning and end of visual PSO duty shifts;
- 8. Vessel heading and speed at beginning and end of visual PSO duty shifts and upon any line change;
- 9. Environmental conditions while on visual survey (at beginning and end of PSO shift and whenever conditions changed significantly), including BSS and any other relevant weather conditions including cloud cover, fog, sun glare, and overall visibility to the horizon;
- 10. Factors that may have contributed to impaired observations during each PSO shift change or as needed as environmental conditions changed (e.g., vessel traffic, equipment malfunctions);
- 11. Survey activity information, such as acoustic source power output while in operation, number and volume of airguns operating in the array, tow depth of the array, and any other notes of significance (i.e., pre-clearance, ramp-up, shutdown, testing, shooting, ramp-up completion, end of operations, streamers, etc.); and
- 12. Upon visual observation of any protected species, the following information:
  - a. Watch status (sighting made by PSO on/off effort, opportunistic, crew, alternate vessel/platform);
  - b. PSO who sighted the animal;
  - c. Time of sighting;
  - d. Vessel location (coordinates) at time of sighting;
  - e. Water depth;
  - f. Direction of vessel's travel (compass direction);
  - g. Direction of animal's travel relative to the vessel;
  - h. Pace of the animal;

- i. Estimated distance to the animal and its heading relative to vessel at initial sighting;
- j. Identification of the animal (e.g., genus/species, lowest possible taxonomic level, or unidentified), PSO confidence in identification, and the composition of the group if there is a mix ofspecies;
- k. Estimated number of animals (high/low/best);
- 1. Estimated number of animals by cohort (adults, juveniles, group composition, etc.);
- m. Description (as many distinguishing features as possible of each individual seen, including length, shape, color, pattern, scars or markings, shape and size of dorsal fin, shape of head, and blow characteristics);
- n. Detailed behavior observations (e.g., number of blows/breaths, number of surfaces, breaching, spyhopping, diving, feeding, traveling; as explicit and detailed as possible; note any observed changes in behavior), including an assessment of behavioral responses to survey activity;
- o. Animal's closest point of approach (CPA) and/or closest distance from any element of the acoustic source;
- p. Platform activity at time of sighting (e.g., deploying, recovering, testing, shooting, data acquisition, other); and
- q. Description of any actions implemented in response to the sighting (e.g., delays, shutdown, ramp-up) and time and location of the action.
- 13. If a marine mammal is detected while using the PAM system, the following information should be recorded:
  - a. An acoustic encounter identification number, and whether the detection was linked with a visual sighting;
  - b. Date and time when first and last heard;
  - c. Types and nature of sounds heard (e.g., clicks, whistles, creaks, burst pulses, continuous, sporadic, strength of signal);
  - d. Any additional information recorded such as water depth of the hydrophone array, bearing of the animal to the vessel (if determinable), species or taxonomic group (if determinable), spectrogram screenshot, and any other notable information.

# Deep Penetration Seismic Survey Protocols

#### Visual Monitoring

- 1. During survey operations (e.g., any day on which use of the acoustic source is planned to occur, and whenever the acoustic source is in the water, whether activated or not), a minimum of two visual PSOs must be on duty and conducting visual observations at all times during daylight hours (i.e., from 30 minutes prior to sunrise through 30 minutes following sunset).
- 2. Visual monitoring must begin no less than 30 minutes prior to ramp-up and must

- continue until one hour after use of the acousticsource ceases or until 30 minutes past sunset.
- 3. Visual PSOs shall coordinate to ensure 360° visual coverage around the vessel from the most appropriate observation posts, and shall conduct visual observations using binoculars and the naked eye while free from distractions and in a consistent, systematic, and diligent manner.
- 4. PSOs shall establish and monitor applicable exclusion and buffer zones. These zones shall be based upon the radial distance from the edges of the airgun array (rather than being based on the center of the array or around the vessel itself). During use of the acoustic source (i.e., anytime the acoustic source is active, including ramp-up), occurrences of protected species within the buffer zone (but outside the exclusion zone) should be communicated to the operator to prepare for the potential shutdown for marine mammals (or voluntary pause for other non-marine mammal protected species [e.g., sea turtles] if being employed) of the acoustic source.
- 5. Visual PSOs shall immediately communicate all observations to the on duty acoustic PSO(s), including any determination by the PSO regarding species identification, distance, and bearing and the degree of confidence in the determination.
- 6. Any observations of protected species by crew members aboard any vessel associated with the survey shall be relayed to the PSO team.
- 7. During good conditions (e.g., daylight hours; Beaufort sea state (BSS) 3 or less), visual PSOs shall conduct observations when the acoustic source is not operating for comparison of sighting rates and behavior with and without use of the acoustic source and between acquisition periods, to the maximum extent practicable.
- 8. Visual PSOs may be on watch for a maximum of two consecutive hours followed by a break of at least one hour between watches and may conduct a maximum of 12 hours of observation per 24-hour period. Combined observational duties (visual and acoustic but not at same time) may not exceed 12 hours per 24-hour period for any individual PSO. NMFS may grant an exception for LOA applications that demonstrate such a "two hours on/one hour off" duty cycle is not practicable, in which case visual PSOs will be subject to a maximum of four consecutive hours on watch followed by a break of at least two hours between watches. Combined observational duties (visual and acousticbut not at the same time) must not exceed 12 hours per 24-hour period for any individual PSO

#### **Acoustic Monitoring**

1. Applicants must provide a PAM plan to NMFS according to the MMPA authorization including description of the hardware and software proposed for use prior to proceeding with any survey where PAM is required. The source vessel must use a towed PAM system at all times when operating in waters deeper than 100 m, which

must be monitored by at a minimum one on duty acoustic PSO beginning at least 30 minutes prior to ramp-up, at all times during use of the acoustic source, and until one hour after use of the acoustic source ceases. "PAM system" refers to calibrated hydrophone arrays with full system redundancy to detect, identify, and estimate distance and bearing to vocalizing cetaceans, coupled with appropriate software to aid monitoring and listening by a PAM operator skilled in bioacoustics analysis and computer system specifications capable of running appropriate software. The PAM system must have at least one calibrated hydrophone (per each deployed hydrophone type and/or set) sufficient for determining whether background noise levels on the towed PAM system are sufficiently low to meet performance expectations).

- 2. Acoustic PSOs shall immediately communicate all detections to visual PSOs, when visual PSOs are on duty, including any determination by the PSO regarding species identification, distance, and bearing and the degree of confidence in the determination.
- 3. Acoustic PSOs may be on watch for a maximum of four consecutive hours followed by a break of at least two hours between watches and may conduct a maximum of 12 hours of observation per 24-hour period. Combined observational duties (acoustic and visual but not at same time) may not exceed 12 hours per 24-hour period for any individual PSO.
- 4. Survey activity may continue for 30 minutes when the PAM system malfunctions or is damaged, while the PAM operator diagnoses the issue. If the diagnosis indicates that the PAM system must be repaired to solve the problem, operations may continue for an additional two hours without acoustic monitoring during daylight hours only under the following conditions:
  - a. Sea state is less than or equal to BSS 4;
  - b. No marine mammals (excluding delphinids) detected solely by PAM in the applicable exclusion zone in the previous two hours;
  - c. NMFS and BSEE are notified via email (<a href="mailto:nmfs.psoreview@noaa.gov">nmfs.psoreview@noaa.gov</a> and <a href="mailto:protectedspecies@bsee.gov">protectedspecies@bsee.gov</a>, respectively) as soon as practicable with the time and location in which operations began occurring without an active PAM system; and
  - d. Operations with an active acoustic source, but without an operating PAM system, do not exceed a cumulative total of four hours in any 24-hour period.

#### Pre-clearance and Ramp-up

The intent of pre-clearance observation (30 minutes) is to ensure no protected species are observed within the exclusion zones, and buffer zone if applicable (i.e., only when the exclusion zone is equal to 500 meters, see Definitions section for details on when the buffer

10

zone is not applicable), prior to the beginning of ramp-up. During pre-clearance is the only time observations of protected species in the buffer zone would prevent operations (i.e., the beginning of ramp-up). The intent of ramp-up is to warn protected species of pending seismic operations and to allow sufficient time for those animals to leave the immediate vicinity. A ramp-up procedure, involving a step-wise increase in the number of airguns firing and total array volume until all operational airguns are activated and the full volume is achieved, is required at all times as part of the activation of the acoustic source. All operators must adhere to the following pre-clearance and ramp-up requirements, which are applicable to both marine mammals and sea turtles:

- 1. The operator must notify a designated PSO of the planned start of ramp-up as agreed upon with the lead PSO; the notification time should not be less than 60 minutes prior to the planned ramp-up.
- 2. Ramp-ups shall be scheduled so as to minimize the time spent with the source activated prior to reaching the designated run-in.
- 3. A designated PSO must be notified againimmediately prior to initiating rampup procedures and the operator must receive confirmation from the PSO to proceed.
- 4. Ramp-up may not be initiated if any marine mammal or sea turtle is within the applicable exclusion or buffer zone. If a marine mammal or sea turtle is observed within the applicable exclusion zone or the buffer zone during the 30 minute preclearance period, ramp-up may not begin until the animal(s) has been observed exiting the zones or until an additional time period has elapsed with no further sightings (15 minutes for small odontocetes and 30 minutes for all other species including sea turtles).
- 5. Ramp-up shall begin by activating a single airgun of the smallest volume in the array and shall continue in stages by doubling the number of active elements at the commencement of each stage, with each stage of approximately the same duration. Duration shall not be less than 20 minutes. The operator must provide information to the PSO documenting that appropriate procedures were followed.
- 6. PSOs must monitor the exclusion and buffer zones during ramp-up, and ramp-up must cease and the source must be shut down upon observation of a marine mammal or sea turtle within the applicable exclusion zone. Once ramp-up has begun, observations of marine mammals and sea turtles within the buffer zone do not require shutdown, or voluntarily pause for other non-marine mammal protected species (e.g., sea turtles) if being employed, but such observation shall be communicated to the operator to prepare for the potential shutdown, or voluntarily pause if being employed.
- 7. Ramp-up may occur at times of poor visibility, including nighttime, if appropriate acoustic monitoring has occurred with no detections in the 30 minutes prior to beginning ramp-up. Acoustic source activation may only occur at times of poor

- visibility where operational planning cannot reasonably avoid such circumstances.
- 8. If the acoustic source is shut down for brief periods (i.e., less than 30 minutes) for reasons other than implementation of prescribed mitigation (*e.g.*, mechanical difficulty), it may be activated again without ramp-up if PSOs have maintained constant visual and/or acoustic observation and no visual detections of marine mammals or sea turtleshave occurred within the applicable exclusion zone and no acoustic detections of marine mammals have occurred. For any longer shutdown, preclearance observation and ramp-up are required. For any shutdown at night or in periods of poor visibility (e.g., BSS 4 or greater), ramp-up is required, but if the shutdown period was brief and constant observation was maintained, pre-clearance watch of 30 min is not required.
- 9. Testing of the acoustic source involving all elements requires ramp-up. Testing limited to individual source elements or strings does not require ramp-up but does require preclearance observation period.

#### Shutdown

For non-marine mammal protected species (e.g., sea turtles), shutdowns are not required. However, the BOEM Permit or authorized Plan and MMPA authorization (as applicable) holder may employ a voluntary pause during which the visual PSO would request that the operator voluntarily pause the airgun array for six shots if a non-marine mammal protected species is observed within the exclusion zone (within 500 meters) during active airgun use, to let the animal float past the array while it is inactive. For marine mammals, all operators must adhere to the following shutdown requirements:

- 1. Any PSO on duty has the authority to delay the start of survey operations or to call for shutdown of the acoustic source if a marine mammal is detected within the applicable exclusion zone.
- 2. The operator must establish and maintain clear lines of communication directly between PSOs on duty and crew controlling the acoustic source to ensure that shutdown, and voluntary pause commands (optional for other protected species) are conveyed swiftly while allowing PSOs to maintain watch.
- 3. When both visual and acoustic PSOs are on duty, all detections must be immediately communicated to the remainder of the on-duty PSO team for potential verification of visual observations by the acoustic PSO or of acoustic detections by visual PSOs.
- 4. Two exclusion zones are defined, depending on the species and context. A standard exclusion zone encompassing the area at and below the sea surface out to a radius of 500 meters from the edges of the airgun array (0-500 m) is defined. An extended 1,500-m exclusion zone must be applied upon detection (visual or acoustic) of a baleen whale, sperm whale, beaked whale or *Kogia* spp. within the zone.
- 5. When the airgun array is active (i.e., any time one or more airguns is active, including during ramp-up) and (1) a marine mammal appears within or enters the applicable exclusion zone and/or (2) a marine mammal (excluding delphinids) is detected acoustically and localized within the applicable exclusion zone, the acoustic source must be shut down. When shutdown is called for by a PSO, the acoustic source must be

- immediately deactivated and any dispute resolved only following deactivation.
- 6. The shutdown requirement is waived for dolphins of the following genera: *Steno*, *Tursiops*, *Stenella*, and *Lagenodelphis*.
  - a. If a small delphinid (individual of the Family Delphinidae, which includes the aforementioned dolphin genera), is acoustically detected and localized within the exclusion zone, no shutdown is required unless the acoustic PSO or a visual PSO confirms the individual to be of a genera other than those listed above, in which case a shutdown is required.
- 7. If there is uncertainty regarding identification (i.e., whether the observed marine mammal(s) belongs to one of the delphinid genera for which shutdown is waived or one of the species with a larger exclusion zone), visual PSOs may use best professional judgment in making the decision to call for a shutdown.
- 8. Upon implementation of shutdown, the source may be reactivated after the marine mammal(s) has been observed exiting the applicable exclusion zone (i.e., animal is not required to fully exit the buffer zone where applicable) or following a 30-minute clearance period with no further observation of the marine mammal(s).

#### Time-area closure

From January 1 through May 31, no use of airguns may occur shoreward of the 20-m isobaths and between 90-84° W

## Shallow penetration protocols

- 1. The requirements defined for deep penetration surveys shall be followed, with the following exceptions:
  - a. PAM is not required for shallow penetration surveys.
  - b. Ramp-up for small airgun arrays must follow the procedure described above for large airgun arrays, but may occur over an abbreviated period of time. Ramp-up is not required for surveys using only a single airgun. For subbottom profilers, power should be increased as feasible to effect a ramp-up.
  - c. Two exclusion zones are defined, depending on the species and context. A standard exclusion zone encompassing the area at and below the sea surface out to a radius of 100 meters from the edges of the airgun array (if used) or from the acoustic source (0-100 m) is defined. An extended 500-m exclusion zone must be applied upon detection (visual or acoustic) of a baleen whale, sperm whale, beaked whale or *Kogia* spp. within the zone.
  - d. The buffer zone encompasses the area at and below the sea surface from the edge of the 0-100 meter exclusion zone out to a radius of 200 meters from the edges of the airgun array (if used) or from the acoustic source (100-200 meters). The buffer zone is not applicable when the exclusion zone is greater than 100 meters.

### Non-Airgun High-Resolution Geophysical (HRG) Protocol

Non-airgun HRG surveys are conducted in leases and along pipeline routes to evaluate the potential for geohazards, archaeological resources, and certain types of benthic communities. Non-airgun HRG sources include but are not limited to side-scan sonars, boomers, sparkers (in limited situations) and compressed high-intensity radiated pulse (CHIRP) sub bottom profilers (in limited situations), and single-beam or multibeam depth sounders.

Non-Airgun HRG Surveys with Frequencies ≥180 kHz

Acoustic sources do not require detailed analyses because the frequency is outside the general hearing range of marine mammals.

Non-Airgun HRG Surveys with Frequencies <180 kHz

For all non-airgun HRG surveys in which one or more active acoustic sound sources are operating at <180 kHz, the requirements defined for shallow penetration surveys shall be followed, with the following exceptions:

- 1. Pre-clearance watch is required for a period of 30 minutes and over a 200-m radius from the acoustic source.
- 2. When operating in waters deeper than 100-m, during survey operations (*e.g.*, any day on which use of the acoustic source is planned to occur, and whenever the acoustic source is in the water, whether activated or not), a minimum of one trained and experienced independent PSO must be on duty and conducting visual observations at all times during daylight hours (*i.e.*, from 30 minutes prior to sunrise through 30 minutes following sunset).
- 3. When operating in waters shallower than 100-m, a minimum of one trained visual PSO, which may be a crew member, must be employed. PSOs employed during shallow-water HRG surveys are only required during the pre-clearance period.
- 4. PSOs are not required during survey operations in which the active acousticsource(s) are deployed on an autonomous underwater vehicle.
- 5. PAM is not required for HRG surveys. Shutdowns are not required for HRG surveys.

## Entanglement and Entrainment Risk Reduction

**Nodal Survey Requirements** 

To avoid the risk of entanglement, lessees and operators conducting surveys using ocean-bottom nodes or similar gear must:

- 1. Use negatively buoyant coated wire-core tether cable;
- 2. Ensure any cables/lines are designed to be rigid;

- 3. Retrieve all lines immediately following completion of the survey; and
- 4. Attach acoustic pingers directly to the coated tether cable; acoustic releases should not be used.

#### Reporting

- 1. The BOEM Permit/Plan holder shall submit interim reports (see Data Collection section for details) on the 1<sup>st</sup> of each month to BSEE (protected species@bsee.gov) detailing all protected species observations with closest approach distance. The MMPA authorization (as applicable) and BOEM Permit/Plan holder shall submit a draft comprehensive report to BOEM/BSEE (protectedspecies@boem.gov and protectedspecies@bsee.gov) and NMFS (nmfs.psoreview@noaa.gov) on all activities and monitoring results within 90 days of the completion of the survey or expiration of the MMPA authorization (as applicable) or BOEM Permit/Plan, whichever comes sooner, or if an issued MMPA authorization is valid for greater than one year, the summary report must be submitted on an annual basis. The report must describe all activities conducted and sightings of protected species near the activities, must provide full documentation of methods, results, and interpretation pertaining to all monitoring, and must summarize the dates and locations of survey operations and all protected species sightings (dates, times, locations, activities, associated survey activities, and information regarding locations where the acoustic source was used). For operations requiring the use of PAM, the report must include a validation document concerning the use of PAM, which should include necessary noise validation diagrams and demonstrate whether background noise levels on the PAM deployment limited achievement. The draft report shall also include geo-referenced time-stamped vessel track lines for all time periods during which airguns were operating. Track lines should include points recording any change in airgun status (e.g., when the airguns began operating, when they were turned off, or when they changed from full array to single gun or vice versa). GIS files shall be provided in ESRI shapefile format and include the UTC date and time, latitude in decimal degrees, and longitude in decimal degrees. All coordinates shall be referenced to the WGS84 geographic coordinate system. In addition to the report, all raw observational data shall be made available to BOEM/BSEE and NMFS. The report must summarize the information submitted in interim monthly reports as well as additional data collected as described above in Data Collection and the MMPA authorization (as applicable). The draft report must be accompanied by a certification from the lead PSO as to the accuracy of the report, and the lead PSO may submit directly to BOEM/BSEE and NMFS a statement concerning implementation and effectiveness of the required mitigation and monitoring. A final report must be submitted within 30 days following resolution of any comments on the draft report.
- 2. Reporting injured or dead protected species:
  The MMPA authorization (as applicable) and BOEM Permit/Plan holder must report

sightings of any injured or dead aquatic protected species immediately, regardless of the cause of injury or death. For reporting dead or injured marine mammals, refer to the reporting requirements specified in the MMPA authorization (as applicable), associated with the activity being conducted, and Appendix C

#### References

Baker, K., D. Epperson, G. Gitschlag, H. Goldstein, J. Lewandowski, K. Skrupky, B. Smith, and T. Turk. 2013. National standards for a protected species observer and data management program: A model using geological and geophysical surveys. Technical Memorandum NMFS-OPR-49, Office of Protected Resources, National Marine Fisheries Service, National Oceanic and Atmospheric Administration; Bureau of Ocean Energy Management, U.S. Department of the Interior; Bureau of Safety and Environmental Enforcement, U.S. Department of the Interior, Silver Spring, Maryland.

# Appendix C. Vessel Strike Avoidance and Injured/Dead Aquatic Protected Species Reporting Protocols

This Appendix has been revised as of April 26, 2021 and replaces the original Appendix C (dated March 13, 2020). These protocols will be implemented by the Bureau of Ocean Energy Management (BOEM) and the Bureau of Safety and Environmental Enforcement (BSEE) through non-discretionary conditions of approval (COA) applied programmatically to BOEM/BSEE permitted activities (see Attachment 1 to the amended Incidental Take Statement), and provide guidelines to operators in complying with the Endangered Species Act (ESA; 16 U.S.C. §§ 1531-1544) and Marine Mammal Protection Act (MMPA; 16 U.S.C. §§1361- 1423h). The measures contained herein apply to all seismic surveys approved by BOEM and associated with the federally regulated oil and gas program in the Gulf of Mexico.

### Aquatic Protected Species Identification

Crew and supply vessel personnel should use a Gulf of Mexico reference guide that includes identifying information on marine mammals, sea turtles, and other marine protected species (i.e., Endangered Species Act listed species such as Gulf sturgeon, giant manta ray, or oceanic whitetip shark; hereafter collectively termed "other aquatic protected species") that may be encountered in the Gulf of Mexico Outer Continental Shelf (OCS). Vessel operators must comply with the below measures except under extraordinary circumstances when the safety of the vessel or crew is in doubt or the safety of life at sea is in question.

#### Vessel Strike Avoidance

- 1. Vessel operators and crews must maintain a vigilant watch for all aquatic protected species and slow down, stop their vessel, or alter course, as appropriate and regardless of vessel size, to avoid striking any protected species. A single aquatic protected species at the surface may indicate the presence of submerged animals in the vicinity of the vessel; therefore, precautionary measures should always be exercised. A visual observer aboard the vessel must monitor a vessel strike avoidance zone (species-specific distances detailed below) around the vessel according to the parameters stated below, to ensure the potential for strike is minimized. Visual observers monitoring the vessel strike avoidance zone can be either third-party observers or crew members (e.g., captain), but crew members responsible for these duties must be provided sufficient training to distinguish aquatic protected species to broad taxonomic groups, as well as those specific species detailed further below.
- 2. Vessel speeds must also be reduced to 10 knots or less when mother/calf pairs, pods, or large assemblages (greater than three) of any marine mammal are observed near a vessel.

- 3. All vessels must maintain a minimum separation distance of 100 meters (m) from sperm whales, and 500 m from any baleen whale to specifically protect the Gulf of Mexico Bryde's whale.
- 4. All vessels must, to the maximum extent practicable, attempt to maintain a minimum separation distance of 50 meters from all "other aquatic protected species" including sea turtles, with an exception made for those animals that approach the vessel.
- 5. When aquatic protected species are sighted while a vessel is underway, the vessel should take action as necessary to avoid violating the relevant separation distance (e.g., attempt to remain parallel to the animal's course, avoid excessive speed or abrupt changes in direction until the animal has left the area). If aquatic protected species are sighted within the relevant separation distance, the vessel should reduce speed and shift the engine to neutral, not engaging the engines until animals are clear of the area. This does not apply to any vessel towing gear (e.g., source towed array and site clearance trawling).
- 6. Any BOEM/BSEE-authorized or -permitted activity occurring within the Eastern Planning Area will be subject to a step-down review with NMFS under the attached 2020 biological opinion on BOEM Oil and Gas Program Activities in the Gulf of Mexico.

The above requirements do not apply in any case where compliance would create an imminent and serious threat to a person or vessel or to the extent that a vessel is restricted in its ability to maneuver and, because of that restriction, is unable to comply.

## Injured/Dead Protected Species Reporting

The measures below have been revised from the original measures (contained in the Appendices to the biological opinion dated March 13, 2020) in accordance with the revised proposed action (see Attachments 1 and 2 to the amended ITS).

At all times, vessel operators must report sightings of any injured or dead aquatic protected species immediately, regardless of whether the injury or death was caused by the operator's vessel. If the injury or death was caused by a collision with the operator's vessel, the operator must immediately report the incident to NMFS by email at <a href="mailto:nmmediately">nmmfs.psoreview@noaa.gov</a> and must also immediately report the incident to the appropriate NMFS contact below for 24 hour response. The operator must further notify BOEM and BSEE within 24 hours of the strike by email to protectedspecies@boem.gov and protectedspecies@bsee.gov. The report must include the following information:

- 1. Time, date, and location (latitude/longitude) of the incident;
- 2. Species identification (if known) or description of the animal(s) involved;
- 3. Vessel's speed during and leading up to the incident;
- 4. Vessel's course/heading and what operations were being conducted (if applicable);
- 5. Status of all sound sources in use;

- 6. Description of avoidance measures/requirements that were in place at the time of the strike and what additional measures were taken, if any, to avoid strike;
- 7. Environmental conditions (e.g., wind speed and direction, Beaufort sea state, cloud cover, visibility) immediately preceding the strike;
- 8. Estimated size and length of animal that was struck;
- 9. Description of the behavior of the marine mammal immediately preceding and following the strike;
- 10. If available, description of the presence and behavior of any other marine mammals immediately preceding the strike;
- 11. Estimated fate of the animal (*e.g.*, dead, injured but alive, injured and moving, bloodor tissue observed in the water, status unknown, disappeared); and
- 12. To the extent practicable, photographs or video footage of the animal(s).

In the event that any of the following occur at any time, immediate reporting of the incident is required, after personnel and/or diver safety is ensured:

- Entanglement or entrapment of a protected species (i.e., an animal is entangled in a line or cannot or does not leave a moon pool of its own volition).
- Injury of a protected species (e.g., the animal appears injured or lethargic).
- Interaction or contact with equipment by a protected species.
- Any observation of a leatherback sea turtle within a moon pool (regardless of whether it appears injured, or an interaction with equipment or entanglement/entrapment is observed).

As soon as personnel and/or diver safety is ensured, any of the incidents listed above must be reported to NMFS by contacting the appropriate expert for 24-hr response. If an immediate response is not received, the operator must keep trying until contact is made. Any failed attempts should be documented. Contact information for reporting is as follows:

- Marine mammals: contact Southeast Region's Marine Mammal Stranding Hotline at 1-877-433-8299.
- Sea turtles: contact NMFS Veterinary Medical Officer at 352-283-3370. If no answer, contact (301) 301-3061. This includes the immediate reporting of any observation of a leatherback sea turtle within a moon pool.
- Other protected species (e.g., giant manta ray, oceanic whitetip shark, or Gulf sturgeon): contact the ESA Section 7 biologist at 301-427-8413.

The report must include the following information:

- 1. Time, date, water depth and location (latitude/longitude) of the first discovery (and updated location information if known and applicable);
- 2. Name, type, and call sign of the vessel in which the event occurred;
- 3. Equipment being utilized at time of observation;
- 4. Species identification (if known) or description of the animal(s) involved;
- 5. Approximate size of animal;
- 6. Condition of the animal(s) during the event and any observed injury / behavior;
- 7. photographs or video footage of the animal(s), if able; and
- 8. General narrative and timeline describing events that took place.

After the appropriate contact(s) have been made for guidance/assistance as described above, the operator may call BSEE at 985-722-7902 (24 hours/day) for questions or additional guidance on recovery assistance needs (if still required) and continued monitoring requirements. The operator may also contact this number if a timely response from the appropriate contact(s) listed above were not received.

# **Appendix B**: Environmental Management Plan

rpsgroup.com Page 38



# TGS CGG - 3D OBN SURVEY - PERMIT L23-025

**Environmental Management Plan: Marine Mammal and Sea Turtle Monitoring, Mitigation, and Reporting** 



# TGS CGG - 3D OBN SURVEY - PERMIT L23-025

# **Environmental Management Plan: Marine Mammal and Sea Turtle Monitoring, Mitigation, and Reporting**

With reference to the Biological Opinion (BO) issued by the National Marine Fisheries Service on 13 March 13 & the BOEM Permit L23-025.

Revision					
Date	Version	Revision made			
05 January 2024	1	Updated LOA dates in Section 1.1, updated equipment in Table 1, added emails in Section 9.1.1			
	2				
	3				
	4				
	5				

Approval for issue		
Name Jason Dean	Signature Jason Dean	
	C89DBC7CC9FA40A	

# **Contents**

LIST	OF AC	RONYMS	IV
1	INTR	ODUCTION	1
	1.1	Applicable Regulatory Documents and Permits	1
2	MARI	NE PROTECTED SPECIES	1
3	PROT	ECTED SPECIES OBSERVERS AND PASSIVE ACOUSTIC MONITORING	
•		RATORS	1
	3.1	Staffing Plan	
	3.2	Roles and Responsibilities	
	3.3	PSO and PAM Operator Requirements	2
4	MON	TORING EQUIPMENT	
	4.1	Visual Monitoring Equipment	
	4.2	Acoustic Monitoring Equipment	
		4.2.1 Passive Acoustic Monitoring (PAM) System	
		<ul><li>4.2.2 PAM JSA and PAM Deployment and Retrieval Procedure</li><li>4.2.3 Distance Estimation of Acoustic Detections</li></ul>	
5		AL AND ACOUSTIC MONITORING PROCEDURES	
	5.1 5.2	Visual Monitoring Watches.	
	5.2	Passive Acoustic Monitoring Watches	
_		•	
6	PRO	IECT BRIEFING	5
7		ATION PROCEDURES: STRIKE AVOIDANCE	
	7.1	Strike Avoidance Monitoring and Vessel Maneuvering	
	7.2	Vessel Speed Restrictions	
	7.3 7.4	Separation Distances	
8		SATION PROCEDURES: SOUND SOURCES	
	8.1	Survey Equipment Subject to Monitoring and Mitigation Procedures	
	8.2 8.3	Visual and Acoustic Pre-clearance Search Periods	
	0.5	8.3.1 Delays to Initiation of the Seismic Source	
	8.4	Ramp-up Procedure and Testing of Sound Source	
	8.5	Protected Species Shutdown Procedures	
		8.5.1 Shutdown During Ramp-up	8
		8.5.2 Shutdown During Full-Volume Operations	9
	8.6	Short Breaks in Source Operations	
		8.6.1 Daylight	
	0.7	8.6.2 Nighttime and Daytime Poor Visibility	
	8.7	Non-acquisition and Non-Testing Source Activity	
9		ORTING	
	9.1	Incident Reporting	
		9.1.1 Potential Non-Compliance Incidents	
		<ul><li>9.1.2 Reporting A Non-functioning PAM System During Seismic Operations</li><li>9.1.3 Injured or Dead Protected Species Reporting</li></ul>	
	9.2	Daily Progress, Interim and Final Reporting	
	0.2	9.2.1 Daily Progress Reports	
		9.2.2 Interim Reports	
		9.2.3 Final Reports	

# **Tables**

Table 1: E	quipment used for this survey	7
Figures	S	
Figure 1: F	Rice's Whale Area as described in the BOEM permit	6
Append	dices	
Appendix /	A : Passive Acoustic Monitoring (PAM) Equipment	13
A.1	PAM Equipment	14
A.2	6-Hydrophone Array	15
	Frequency Response Curves	

# **List of Acronyms**

BOEM - Bureau of Ocean Energy Management

BO - Biological Opinion

BSEE - Bureau of Safety and Environmental Enforcement

BSS - Beaufort Sea State

CV - Curriculum Vitae

EMP - Environmental Management Plan

EZ - Exclusion zone

ESA - Endangered Species Act

GIS – Geographic Information System

GOM - Gulf of Mexico

Hz - Hertz

HUET - Helicopter Underwater Egress Training

JSA - Job Safety Analysis

kHz- Kilohertz

km - Kilometer

LOA - Letter of Authorization

MMPA - Marine Mammal Protection Act

m - Meter

NMFS - National Marine Fisheries Service

OBN - Ocean Bottom Node

PAM - Passive Acoustic Monitoring

PC - Personal Computer

PIES - Pressure Inverted Echo-Sounder

PPE - Personal Protective Equipment

PSO - Protected Species Observer

RPS - RPS Group Company Name

TMA - Target Motion Analysis

USBL - Ultra-short Baseline

VSA - Vessel Strike Avoidance

#### 1 INTRODUCTION

CGG Services (US), Inc. (CGG) has contracted Magseis Fairfield (TGS) to conduct a 3D Ocean Bottom Node (OBN) seismic survey within the Gulf of Mexico (GOM). The details of the survey activities are provided in the survey plan application.

In an effort to minimize the potential impacts of seismic operations on protected species of the GOM, including marine mammals and sea turtles, the Bureau of Ocean Energy Management (BOEM), the National Marine Fisheries Service (NMFS), and the Bureau of Safety and Environmental Enforcement (BSEE), have outlined monitoring, mitigation, and reporting procedures that survey operators and permit holders are expected to implement during their seismic survey operations.

# 1.1 Applicable Regulatory Documents and Permits

Protected species monitoring, mitigation and reporting procedures that are applicable to the 3D OBN Survey are contained in the following regulatory documents:

- 1. The Biological Opinion (BO) issued by the NMFS on 13 March 2020, where Protected Species Observer (PSO) procedures are outlined in detail in Appendix A
- The survey permit issued to CGG Services (US), Inc. by BOEM, permit L23-025, on 29 November 2023.
- 3. The Letter of Authorization (LOA) issued by NMFS on 07 November 2023, effective from 07 November 2023 to 17 October 2024.

This document, the Environmental Management Plan (EMP), prepared by RPS on behalf of TGS, describes how monitoring, mitigation and reporting measures for protected species will be executed during the 3D OBN Survey program to maintain compliance with the regulatory requirements in the 2020 Gulf of Mexico Biological Opinion and its appendices, the BOEM survey permit L23-025 and the NMFS LOA.

#### 2 MARINE PROTECTED SPECIES

Marine protected species or protected species refers to any marine species for which dedicated monitoring and mitigation procedures will be implemented, including:

- All marine mammals
- All sea turtles
- Gulf sturgeon\*
- Oceanic whitetip shark\*
- Giant manta ray\*

\*Note that strike avoidance procedures apply to these ESA-listed species, but monitoring and sound source mitigation procedures do not need to be implemented.

# 3 PROTECTED SPECIES OBSERVERS AND PASSIVE ACOUSTIC MONITORING OPERATORS

# 3.1 Staffing Plan

A team of three Protected Species Observers (PSOs), supplied by RPS, will be onboard the source vessel to undertake day-time visual watches, implement mitigations, conduct data collection and reporting in accordance with the BO and the survey permit.

A team of four Passive Acoustic Monitoring (PAM) Operators, supplied by RPS, will be onboard the source vessel to conduct 24-hour PAM monitoring, implement mitigations, and conduct data collection and reporting in accordance with the BO and the survey permit.

# 3.2 Roles and Responsibilities

#### **Lead PAM Operator**

- Maintain copies of the regulatory documents including the LOA and the BOEM survey permit as well as the most up-to-date version of the EMP
- Install and operate PAM as required, including permit to work and task-based risk assessment
- Communicate with seismic operator to delay or shutdown operations
- Acoustically detect and identify protected species in accordance with regulatory requirements
- Organize and maintain appropriate monitoring schedules
- Monitor seismic operations for compliance to the regulatory requirements
- Prepare required reports (with lead PSO)
- Support visual watches when possible
- Participate in daily operation meetings and drills with crew when appropriate

#### Lead PSO

- Coordinate and oversee PAM and PSO Operations and ensure compliance with monitoring requirements
- Visually monitor, detect, and identify protected species, as well as determine distance from source
- Record and report protected species sightings, survey activities, and environmental conditions, per regulations
- Monitor and advise on sound source and vessel operations for compliance with the environmental requirements for the survey
- Communicate with the crew to implement mitigation actions as required by environmental protocols
- Participate in daily operation meetings with crew when appropriate

#### **PSO**

- Visually monitor, detect, and identify protected species
- Record and report according to survey plan
- Monitor and advise on sound source and vessel operations for compliance with the environmental requirements for the survey plan
- Communicate with the crew to implement mitigation actions as required by environmental protocols
- Participate in daily operation meetings with crew when appropriate

#### **PAM Operators**

- Acoustically monitor, detect, and identify marine mammals and determine distance to source
- Record and report marine mammal sightings, survey activities and environmental conditions, per regulations
- Monitor and advise on sound source and vessel operations for compliance with the environmental requirements for the survey
- Assist in maintaining and troubleshooting the PAM system hardware and software
- Communicate with the crew to implement mitigation actions as required by environmental protocols, including delays to initiation of survey equipment
- Participate in daily operation meetings and drills with crew when appropriate

# 3.3 **PSO and PAM Operator Requirements**

- All PSOs and PAM Operators will have completed a protected species observer training program as described in the BO.
- PAM Operators will have completed a PAM training course as described in the BO.
- PSOs' and PAM Operators' Curriculum Vitae (CV) will be submitted to NMFS for approval prior to deployment on the survey.
- PSOs will have completed Helicopter Underwater Egress Training (HUET) / Sea Survival training.
- PSOs and PAM Operators will be equipped with Personal Protective Equipment (PPE), including hard hat, steel-toe boots, fire-retardant coveralls, work gloves, and safety glasses.

## 4 MONITORING EQUIPMENT

# 4.1 Visual Monitoring Equipment

The PSOs on duty will monitor for marine protected species using the naked eye, hand-held reticle binoculars, and big-eye binoculars as described in BO.

Digital single-lens reflex camera equipment, including zoom lens, will be used to record sightings and verify species identification.

# 4.2 Acoustic Monitoring Equipment

## 4.2.1 Passive Acoustic Monitoring (PAM) System

The PAM system is designed to provide a flexible approach to the monitoring for marine mammals using a towed hydrophone system. The system uses PAMGuard software modules such that the optimum system can be configured for the application, vessel, and deployment method. PAM software modules will be configured for the application, vessel, and deployment method.

The source vessel will have two acoustic monitoring systems installed, a primary system and a secondary system available as back-up should any issues be encountered with the main system.

The PAM system has been designed to monitor for most cetacean species found in the Gulf of Mexico, covering a broad range of frequencies up to 200 kilohertz (kHz). The predominant vessel noise (propellers) will automatically be filtered out because the hydrophone will only begin to pick up frequencies at 2 kHz. Some propeller and engine noise will still dominate the lower frequencies, but the species of concern should all be detectable above the noise as their dominant frequencies are around the 8 to 20 kHz ranges.

Mid and high frequency marine mammal vocalizations are processed by the laptop internal sound card. Mid frequency vocalizations include sperm whale click trains and codas and delphinid whistles in the frequency range of approximately 2 kHz to 24 kHz. Kogia species, beaked whales, and delphinid echolocation clicks that are emitted at very high frequencies in excess of 80 kHz are processed by a specialized sound card in the buffer unit, an external National Instruments sound card, capable of sampling audio at 500 kHz. PAM equipment specifications are provided in Appendix A.

# 4.2.2 PAM JSA and PAM Deployment and Retrieval Procedure

A Job Safety Analysis (JSA) will be completed prior to hydrophone deployment. The Lead PSO/PAM Operator will develop, in cooperation with the vessel crew, a vessel-specific deployment and retrieval procedure that considers both the minimization of entanglement risks with other towed equipment while maximizing the acoustic range of the system.

#### 4.2.3 Distance Estimation of Acoustic Detections

There are a variety of methods that can be used to estimate the distance to vocalizing marine mammals using the acoustic detection software, PAMGuard. When the distance to a vocalizing animal cannot be determined by PAMGuard, the experienced PAM Operator can make a distance estimation assisted by the noise or detection score system developed by Gannier et al. (2002). Gannier et al. monitored sperm whales in the Mediterranean both visually and acoustically. A scale was developed based upon the strength or intensity of the sperm whale clicks at various distances that were then measured when the sperm whales surfaced and were visually observed. Although the scale is subjective and sounds produced in marine environments will vary according to local conditions, the scale provides a measure for approximating distances when using a single, linear hydrophone array.

#### 5 VISUAL AND ACOUSTIC MONITORING PROCEDURES

#### 5.1 Visual Monitoring Watches

There will be at least two PSOs on visual watch during:

- All seismic source activity in daylight hours, including testing
- During search periods prior to activating the seismic source
- For the duration of any day when there is planned acoustic source activity, regardless of whether the source is deployed

While the Biological Opinion allows for one person watches, only under the listed conditions below, no one person watches can occur without this project's RPS PM approval by email.

- Acoustic source is not operating and no plans of operating during the day
- Monitoring condition is "poor" (poor conditions are defined in the BO as Beaufort Sea State (BSS) of 4 or more)

#### Visual monitoring will begin 30 minutes before sunrise and continue until 30 minutes after sunset.

The following guidelines will apply to these watch periods:

- No additional duties may be assigned to the PSO during his/her visual observation watch
- No PSO will be allowed more than <u>two consecutive hours on watch</u> before being allocated a one-hour break from visual monitoring
- No PSO will be assigned a combined watch schedule of more than 12 hours in a 24-hour period

The PSOs will stand watch in a suitable, outdoor location that will not interfere with the navigation or operation of the vessel and affords an optimal view of the sea surface. PSOs will maintain 360° coverage surrounding the vessel and the seismic source.

If a protected species is observed, the PSO should first take care of any necessary mitigation actions, or if no mitigation actions are required, they will note and monitor the position (including latitude/longitude of the vessel and relative bearing and estimated range to the animal) until the animal dives or moves out of visual range of the observer.

Visual monitoring must be consistent, diligent, and free of distractions for the duration of the watch.

# **5.2 Passive Acoustic Monitoring Watches**

Passive acoustic monitoring will be conducted, day and night, during all uses of the seismic sources, the search periods prior to activation of the seismic sources, AND for an additional 1 hour after source operations ceases.

During acoustic monitoring watches, the following guidelines shall be followed:

- No additional duties may be assigned to the PAM Operator during their acoustic monitoring watch
- No PAM Operator will be allowed more <u>than four consecutive hours of acoustic monitoring</u> before they will be allocated a break of two hours
- No person on watch as a PSO or PAM Operator will be assigned a combined watch schedule of more than 12 hours in a 24-hour period

Acoustic monitoring must be consistent, diligent, and free of distractions for the duration of the watch.

#### 5.2.1 Procedures for PAM System Malfunction

In the event that a PAM system is not functional for the purposes of mitigation monitoring, whether because of malfunction with the cables, electronics, monitoring software or another issue, the PAM Operator is permitted **30 minutes to diagnose** the issue without the need to shutdown the source array.

During daylight when PSOs are also on watch, an additional two (2) hours is permitted to conduct repairs, where seismic operations can continue during that time **if all the following conditions are met:** 

1. The sea state at the time of the malfunction is BSS 4 or less.

AND

2. There were no acoustic-ONLY detections of marine mammals other than delphinids inside the applicable EZ in the 2 hours preceding the malfunction.

Operations conducted without ongoing acoustic monitoring <u>may not exceed a total of 4 hours in a 24-hour period.</u>

NMFS and BSEE must be notified as soon as is practicable of any PAM system malfunctions exceeding 30 minutes in duration that occur while acoustic source operations are ongoing. Reporting procedures are outlined in the Reporting section of this EMP.

#### 6 PROJECT BRIEFING

The vessel crew and PSO team should participate in a project briefing that includes communication procedures, monitoring requirements and operating protocols.

The briefing should be repeated every time relevant new personnel join the vessel before operations begins.

#### 7 MITIGATION PROCEDURES: STRIKE AVOIDANCE

# 7.1 Strike Avoidance Monitoring and Vessel Maneuvering

Vessel operators must maintain a vigilant watch for all marine protected species.

Vessels must slow down, stop their vessel, or alter course, as appropriate and regardless of vessel size, to avoid striking any protected species:

- All marine mammals
- All sea turtles
- Gulf sturgeon
- Oceanic whitetip shark
- Giant manta ray

These procedures apply to physical interactions involving vessels and the towed equipment.

# 7.2 Vessel Speed Restrictions

Vessel speeds must be reduced to 10 knots or less when <u>mother/calf pairs</u>, <u>pods</u>, <u>or large assemblages</u> (greater than three) of any marine mammal are observed near a vessel.

# 7.3 Separation Distances

When protected species are sighted while a vessel is underway, the vessel should take action as necessary to avoid violating the relevant separation distance (e.g., attempt to remain parallel to the animal's course, avoid excessive speed or abrupt changes in direction until the animal has left the area).

If marine protected species are sighted within the relevant separation distance, the vessel should reduce speed and shift the engine to neutral, not engaging the engines until animals are clear of the area. While Appendix C of the BO states that this does not apply to any vessel that is towing gear, an effort should still be made by the vessel, as is operationally feasible to maintain a separation distance. PSOs should always

provide the suggestion for Vessel Strike Avoidance (VSA) and allow the vessel crew to make determination on whether that procedure can be executed without risk to the safety of the vessel and crew.

NOTE: Vessels are not required to shift into neutral for animals that approach the vessel voluntarily.

- **500 meters (m)**: All baleen whales including the Rice's whale (formerly known as the Bryde's whale)
- 100 m: Sperm whales
- **50 m**: All other marine mammals (including manatees), and sea turtles, and the ESA-listed fish species referenced in Section 7.1.

NOTE: Any large whale for which species can't be identified should be mitigated for as a baleen whale.

#### 7.4 Rice's Whale Area

In accordance with the new language in the BOEM permit, operators or their recognized representatives must notify BOEM or BSEE as appropriate of their intention to transit through the Rice's Whale Area (from 100- to 400- m isobaths from 87.5° W to 27.5° N as described in the species' status review plus an additional 10 kilometers (km) around that area) Figure 1 below.

For this survey the Rice's Whale Area should not be a consideration as the survey area and transit path in and out of the survey area does not approach the Rice's Whale Area.

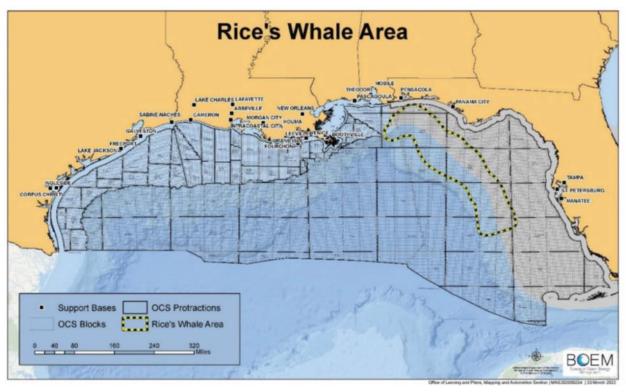


Figure 1: Rice's Whale Area as described in the BOEM permit.

#### 8 MITIGATION PROCEDURES: SOUND SOURCES

# 8.1 Survey Equipment Subject to Monitoring and Mitigation Procedures

All of the survey equipment (Table 1) that produces sound below 200 kHz are subject to the following monitoring and mitigation protocols with the exception of equipment that has been determined by NMFS to be "diminutive" and therefore not subject to monitoring and mitigation requirements (for example the use of ultra-short baselines (USBLs)).

Table 1: Equipment used for this survey.

Equipment	Array or Airgun Size (cu. In.)	Frequency	Subject to Monitoring and Mitigation Requirements
G-GUN II Airguns	5100	0-200 Hertz (Hz)	Yes
Pressure Inverted Echo-Sounder (PIES)		14-19 kHz	No
Ocean Bottom Nodes			No

#### 8.2 Sound Source Exclusion Zones and Buffer Zones

Two types of zones will be established around the seismic sources, both radii that extend from the outer edge of the source array.

<u>Buffer Zones (BZ):</u> Applicable during the pre-clearance search periods conducted prior to initiating the sound source from silence, where detections of a protected species inside it's applicable BZ during the search will result in a delay to activating the source.

- **1500 m:** All true whale species (Rice's whale, sperm whales, Kogia species and all beaked whales)
- 1000 m: All other marine mammals (dolphins) and sea turtles

**Exclusion Zones (EZ):** Applicable once the source has been activated, where detections of a protected species inside it's applicable EZ will result in a shutdown of the sound source.

- 1500 m: All true whale species (sperm whales, Kogia species and all beaked whales)
- 500 m: All other marine mammals (dolphins) and sea turtles

#### 8.3 Visual and Acoustic Pre-clearance Search Periods

To activate the sound source, a minimum of a 30-minute search period must be conducted.

During the daytime, the search will be conducted visually by the PSOs and acoustically by the PAM Operator.

During nighttime, the search will be conducted acoustically by the PAM Operator.

PSO and PAM on watch should be notified of the intent to turn on the source from silence, either to conduct a ramp-up or for testing, at least 60 minutes prior to the planned start.

#### 8.3.1 Delays to Initiation of the Seismic Source

If any marine mammal or sea turtle was detected inside its respective BZ during the 30-minute search period, initiation of the seismic source must be delayed until:

- When all marine protected species that were observed inside the relevant BZ have been confirmed by the visual observer to have exited the relevant BZ
- 15 minutes from last detection for small odontocetes if not observed exiting the BZ

- 30 minutes from last detection for all other protected species, including sea turtles, if not observed exiting the BZ
- 30 minutes from last detection for acoustic-only detections

NOTE: Both the 30-minute pre-clearance search period and the mandatory delay for animals not seen exiting the buffer zone must be completed before source initiation, but the pre-clearance search and delays can be implemented concurrently (they overlap). For a delay period that ends <u>BEFORE</u> the clearance search period is completed, the BZ will be cleared when the clearance search is completed. For a delay period that ends <u>AFTER</u> the standard clearance search period is completed, the source can be turned on when the delay period is completed.

# 8.4 Ramp-up Procedure and Testing of Sound Source

The intent of ramp-up is to warn marine mammals and sea turtles of pending seismic operations and to allow sufficient time for those animals to leave the immediate vicinity.

For all acoustic source activity, including source testing involving more than one airgun element, ramp-up procedures must be conducted to allow marine mammals and sea turtles to depart the exclusion zone before surveying begins.

- The vessel can test a single gun or cluster without ramp-up regardless of volume, if going beyond a single cluster- ramp-up is required from smallest volume to gun size needed for testing.
- Ramp-up should be planned in an effort to minimize time that the source is active on the run in to the start of the survey line.
- Acoustic source activation may only occur at times of poor visibility (including night) where
  operational planning cannot reasonably avoid such circumstances.

#### Ramp-up procedures are as follows:

- Visually and acoustically (day) or acoustically (night) monitor the BZ and adjacent waters for the absence of marine mammals and sea turtles for at least 30 minutes before initiating ramp-up procedures.
- If no protected species are visually or acoustically detected inside their respective BZs, ramp-up
  procedures may begin. If animals are detected, refer to Procedures to clear the BZs prior to start of
  source operations.
- Seismic personnel confirm with PSOs on watch (day) and/or PAM Operator (day and night) that the BZs are clear of protected species.
- Ramp-up begins by activating a single airgun of the smallest volume in the array.
- Continue ramp-up in stages by doubling the number of active elements at the commencement of each stage, with each stage of approximately the same duration.
  - The Appendix A of the BO requires ramp up to occur in stages by doubling the sound of active elements at the commencement of each stage, with each stage of approximately the same duration. The procedure described above is compliant with and more conservative than this requirement.
- Total duration of the ramp-up should not be less than 20 minutes.

NOTE: Please review Section **8.5.1** below for shutdown requirements for p rotected species detected inside the EZ during a ramp-up.

# 8.5 Protected Species Shutdown Procedures

# 8.5.1 Shutdown During Ramp-up

If <u>any marine mammal or sea turtle</u> is visually or acoustically detected within its EZ, an immediate shutdown of the seismic source in ramp-up is required. This shutdown also applies for the four "non-shutdown" species listed in Section 8.5.2 below.

1. No shutdown of the ramp-up is required for marine mammals or sea turtles detected inside the BZ during ramp-up, however, notification should be made that a shutdown could be called for if those animals move into the EZ.

2. No shutdown of the ramp-up is required for acoustic only detections (day or night) unless those acoustic only detections can be localized inside the appropriate EZ. Notification should still be made that a shutdown could be called for if animals are able to be localized.

If there is uncertainty regarding localization, PSO or PAM operator should use best professional judgment in making the decision to call for a shutdown.

#### 8.5.2 Shutdown During Full-Volume Operations

If <u>any marine mammal</u> is detected visually or acoustically within its EZ, an immediate shutdown of the seismic source is required.

The shutdown requirement is waived under the following circumstances:

- 1. Shutdown is not required for dolphins of the following genera: *Steno, Tursiops, Stenella, and Lagenodelphis* (this does not apply during ramp-up).
- 2. Shutdown is not required for acoustic detections of delphinids inside the EZ unless the PSO or PAM Operator can confirm that the dolphin(s) present are from a different genus than those listed above.

If there is uncertainty regarding identification (i.e., whether the observed marine mammal(s) belongs to one of the delphinid genera for which shutdown is waived or one of the species with a larger EZ) or localization, PSO or PAM Operator should use best professional judgment in making the decision to call for a shutdown.

The vessel operator must comply immediately with any shutdown request made by a PSO or PAM Operator. Any discussion can occur only after the shutdown has been implemented.

Subsequent restart of seismic source may only occur following clearance of the EZ of all marine protected species under the following conditions:

 When all other marine mammals have been confirmed by the visual observer to have been seen exiting the relevant EZ (not BZ)

OR

 When a marine mammal was not observed exiting the EZ, an additional 30 minutes has elapsed following the last detection inside the EZ.

NOTE: All resumptions of source activity following a protected species shutdown must begin with a ramp-up.

#### 8.5.3 Voluntary Turtle Pause

A six-shot turtle pause shall be implemented for any turtles within 500 m of the active source, this is to allow that animal to float past the array while the source is inactive.

# 8.6 Short Breaks in Source Operations

#### 8.6.1 Daylight

In recognition of occasional short periods of silence for a variety of reasons other than for mitigation, during daylight operations, the seismic source may be silenced for periods of time not exceeding **30 minutes in duration** and may be restarted at the same volume for operations without a ramp-up if:

1. Visual and acoustic monitoring (daytime) is continued diligently through the silent period.

**AND** 

2. No marine protected species are visually observed in their respective EZ during the silent period, and no acoustic detections made at any distance.

NOTE: Procedures for returning to full volume without ramp-up after silent periods also apply to returning to full volume from reduced volume.

#### 8.6.2 Nighttime and Daytime Poor Visibility

In recognition of occasional short periods of silence for a variety of reasons other than for mitigation, the seismic source may be silenced for periods of time not exceeding 10 minutes in duration and may be restarted at the same volume for operations without a ramp-up if:

1. Acoustic monitoring (nighttime and daytime periods of poor visibility (i.e., rain, fog, BSS 4 or greater)) is continued diligently through the silent period

AND

2. No acoustic detections have been made at any distance

NOTE: Procedures for returning to full volume without ramp-up after silent periods also apply to returning to full volume from reduced volume.

For example, if two of three strings were silenced from full volume for the purpose of testing single strings, and testing was completed in less than 10 minutes, the array could return to full volume without a ramp-up provided that the conditions described above were met.

However, if the source were operating at that reduced volume for more than 10 minutes, **a ramp-up would be required to return to full volume.** 

## 8.7 Non-acquisition and Non-Testing Source Activity

The acoustic source should be deactivated when not acquiring data or preparing to acquire data, except as necessary for testing. Unnecessary use of the acoustic source shall be avoided.

#### 9 REPORTING

## 9.1 Incident Reporting

#### 9.1.1 Potential Non-Compliance Incidents

The Lead PSO or Lead PAM Operator verbally informs Party Manager and on-board TGS Representative of any potential compliance related issues immediately. The Lead PSO/PAM Operator also informs the RPS Project Manager immediately of all potential non-compliance events.

If the issue can be resolved between the Lead PSO/PAM Operator, TGS Representative and Party Manager, the lead PSO/PAM Operator will document in writing the compliance issue and the agreed-upon practices for minimizing future non-compliance incidents of the same nature. The party manager and QC Representative review and approve, and the statement is submitted to the following distribution list:

Name: JerMichael Braxton Email: jermichael.braxton@TGS.com

Name: Fabricio Mora Email: fabricio.mora@tgs.com

The representatives listed above will distribute any pertinent information resulting from the incident to their respective crews as deemed necessary and appropriate.

If the issue cannot be resolved at the vessel level, TGS and RPS will discuss and determine the appropriate future actions to be taken. When a common position is reached, notification of the agreed procedures will be distributed by TGS to vessel crew and by RPS to the PSOs and PAM Operators.

If an agreement cannot be reached at the office level, a TGS representative will contact BOEM/NMFS/BSEE for clarification. Results from the clarification will be distributed by TGS.

## 9.1.2 Reporting A Non-functioning PAM System During Seismic Operations

The PAM Operator on duty will notify the RPS Project Manager as soon as possible. The RPS Project Manager (PM) will email NMFS (nmfs.psoreview@noaa.gov) and BSEE (protectedspecies@bsee.gov) as soon as is practicable of any PAM system malfunctions exceeding 30 minutes in duration that occur while acoustic source operations are ongoing.

The notification will include the vessel name, the time and location (geographic information system (GIS) position) in which the PAM system ceased function where seismic operations continued. The template for this email will be provided by the RPS PM.

The PAM Operator will also notify by email:

- · The vessel Party Chief
- The TGS Representative
- The RPS PM should also be copied on this

#### 9.1.3 Injured or Dead Protected Species Reporting

- 1. The PSO on watch will report the sightings of a dead and/or injured marine species to the Lead PSO, the RPS project manager, on board TGS representative and vessel Party Chief as soon as possible after the sighting.
- 2. The RPS PM will report the sighting to the NMFS stranding hotline. This will occur as soon as practicably possible but no more than 24 hours of the detection.
- 3. A written report will be prepared including any photos taken of the animal and sent to RPS as soon as possible.
- 4. The RPS office will submit the written report to the following distribution list within 12 hours of the detection for review:

#### On-board:

- Onboard Party Chief
- TGS Representative

#### On-shore:

TGS Project Manager

RPS will provide the written report, once the draft has been reviewed and approved per above, to BSEE, NMFS and BOEM with TGS included in copy.

NOTE: Unless otherwise directed by BSEE, NMFS or BOEM, the dead or injured marine mammal or sea turtle SHOULD NOT be touched! Dead and injured marine mammals and sea turtles are still protected by the ESA and the MMPA and touching the animals in any manner is considered harassment and is punishable by law.

# 9.2 Daily Progress, Interim and Final Reporting

#### 9.2.1 Daily Progress Reports

A daily report will be completed and submitted to the Party chief, onboard TGS representative and RPS project manager.

The template will be provided by RPS and TGS will be provided opportunity to review and provide comments.

#### 9.2.2 Interim Reports

RPS will submit interim reports in the format of an excel spreadsheet for each vessel containing the required information listed in the BO.

RPS will submit interim reports (a dataset in a format approved by NMFS and BSEE) on the 1st of each month to BSEE (protectedspecies@bsee.gov).

# 9.2.3 Final Reports

RPS will develop a final report summarizing the survey activities and all PAM / PSO observations. The report will contain all the data required to meet the requirements of the BO.

The RPS Project Manager will provide the draft final report to the TGS Project Manager within 45 days of project completion and then the final submission of the report will be submitted to BOEM, BSEE and NMFS within 90 days of project completion.

# Appendix A: Passive Acoustic Monitoring (PAM) Equipment

# A.1 PAM Equipment

The PAM equipment comprises the following items:

- 250 m Hydrophone Array Cable containing 2 Low Frequency hydrophones (10 Hz to 24 kHz), 2 Ultra Broadband hydrophones (200 Hz to 200 kHz), and 2 Broadband hydrophones (2 kHz to 200 kHz)
- 100 m deck cable
- Electronic data capture and processing unit including:
  - Headphones RF transmitter
  - Fireface audio interface
  - Rackmount Personal Computer (PC)
  - Buffer interface unit
- Integral screen and keyboard
- Backup System



# A.2 6-Hydrophone Array

The array includes six hydrophones arranged in three pairs of identical specification with appropriate physical separation to provide direction-finding (bearings) to marine mammals and localization using Target Motion Analysis (TMA).

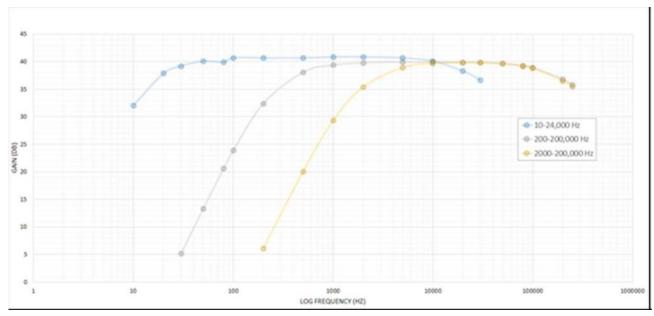
- The front pair (H1 and H2, 8 m separation) consists of two "Low Frequency" hydrophones with a response of 10 Hz to 24 KHz.
- The middle pair (H3 and H4, 2 m separation) consists of two "Broadband" hydrophones with a response of 200 Hz to 200 kHz.
- The rear pair (H5 and H6, 0.25 m separation) consists of two "Standard" hydrophones with a response of 2 kHz to 200 kHz.

The "Low Frequency" hydrophones are configured to detect very low frequency vocalizations while the "Broadband" and "Standard" hydrophones are configured to detect low-mid frequency and mid-high vocalizations respectively. These three pairs of hydrophones provide the capability to detect the full range of marine mammal vocalizations anticipated to be encountered.

Simulation exercises have been completed using the PAMGuard software to verify that they within-pari separation provides consistently accurate bearings to a range of marine mammal vocalizations. Test signals used in these exercises simulated right whale up-calls, broadband sperm whale clicks, delphinid whistles, and narrow band high frequency harbor porpoise clicks. Anecdotal reports from surveys utilizing Seiche PAM systems with simultaneous visual and acoustic monitoring indicate that the acoustic range estimates have been sufficiently accurate for decision-making on whether vocal animals are within or beyond a 500 m mitigation zone.

# A.3 Frequency Response Curves

Frequency response curves provide a standard for demonstrating hydrophone sensitivity over a range of frequencies. A flat response between the frequencies of interest is desirable, indicating consistent sensitivity across the band of interest. The frequency response curves provided were generated from 10 Hz to 24 kHz, 200 Hz to 200 kHz, and 2 kHz to 200 kHz hydrophone elements (including pre-amps) of a Seiche towed array and are representative of the response curves for the 6 Hydrophone Array. The frequency response curves for each element within the arrays (main system and spare) used on the survey will be generated as part of the calibration process prior to their dispatch.



# **Appendix C: Map of Survey Area**




Fig. 2.9 CGG Inception - Survey Overview Map displaying Node pre-plots (with seabed elevation) and Source Sail Lines

Figure 1. Map of survey area

# **Appendix D**: Survey Vessel Photos

BOEM OCS PERMIT L23-025 CGG INCEPTION 4D OBN SURVEY PROTECTED SPECIES OBSERVER REPORT | Final V2 | 15 August 2024



Figure 1. Source vessel – R/V Fulmar Explorer



Figure 2. Source vessel – R/V Oceanic Champion



Figure 3. Node vessel – Olympic Artemis



Figure 4. Support vessel – Marianne-G

# **Appendix E**: PSOs and PAM Operators

BOEM OCS PERMIT L23-025 CGG INCEPTION 4D OBN SURVEY PROTECTED SPECIES OBSERVER REPORT | Final V2 | 15 August 2024

RPS PSOs and PAM Operators -
R/V Fulmar Explorer
Tiffany Ramdoo
Bryan Rutherford
Valeria Peña Mendoza
Lilia Perez Oyosa
Erendira Penfield Espinosa
Valeria Pena
Karen Villegas Manriquez
Myka Steinbeisser
Gregory Zmirak
Chelsea Twohy
Shelby Tobin
Christian Moeller
Steven Nguyen
Leticia Lili
Ellisa Tienhaara
ReAnna Khan
Maritza Martinez
Andrea Aguilar Andrade
Aaron Perez
Laura Galvan

RPS PSOs and PAM Operators -
R/V Oceanic Champion
Nikkolai Dubisson
Laura Galvan
Felipe Rodriguez
Shelby Tobin
Miguel Lopez
Ellisa Tienhaara
Sean O´Sullivan
Ana Rosa Lira Tirado
Lyndon Lai Tan
Mario Spinelli
Cesar Leonardo Coronel Silva
Sofia Citlalli Juarez Sanchez
Brittian Francisco
Daniel Airola

# **Appendix F**: Reticle Binocular Calibration Tables

Week #	Date	Observer Name	Reticle Binocular Estimated Distance (m)	True Distance from Radar (m)	Sea State (Beaufort)	Wind Force (knots)	Swell (m)	Comments
1	09 February 2024	Valeria Peña	800	814	4	19	<2	Champion Contest tanker
1	09 February 2024	Myka Steinbeisser	1850	1852	4	18	<2	Tanker vessel
1	11 February 2024	Bryan Rutherford	n/a	n/a	5	16	<2	No targets seen in range
2	12 February 2024	Bryan Rutherford	4592	4902	5	30	<2	Maria Energy tanker vessel
2	13 February 2024	Valeria Peña	1590	1666	3	13	<2	Cool Spirit cargo vessel
2	14 February 2024	Myka Steinbeisser	1890	1850	3	13	<2	Tanker vessel
3	20 February 2024	Bryan Rutherford	1983	2290	2	3	<2	Tanker vessel
3	22 February 2024	Steven Nguyen	2377	2646	4	18	<2	Supply vessel
3	23 February 2024	Christian Moeller	3000	2894	4	18	<2	Supply vessel
4	26 February 2024	Christian Moeller	3150	3533	4	14	<2	Supply Vessel from bridge
4	26 February 2024	Steven Nguyen	3144	3533	4	14	<2	From the Bridge to Supply Vessel
4	26 February 2024	Bryan Rutherford	3500	3533	4	14	<2	Supply Vessel from bridge
5	08 March 2024	Christian Moeller	2950	2702	2	8	<2	Distance to Champion
5	08 March 2024	Steven Nguyen	2377	2699	2	8	<2	From the Bridge to a tanker vessel
5	08 March 2024	Bryan Rutherford	2797	2756	2	7	<2	Distance to tanker
6	13 March 2024	Christian Moeller	2500	2778	2	10	<2	Distance to Marianne G
6	13 March 2024	Steven Nguyen	2377	2960	2	10	<2	Distance to Marianne G
6	13 March 2024	Bryan Rutherford	2093	2220	2	10	<2	Distance to Marianne G
7	18 March 2024	Steven Nguyen	3650	3024	2	10	<2	Distance to Marianne G
7	19 March 2024	Bryan Rutherford	2797	2960	5	17	<2	Distance to Tanker
7	19 March 2024	Christian Moeller	2500	2511	4	15	<2	Distance to Tanker
8	28 April 2024	Ellisa Tienhaara	11055	7038	5	23	2 to 4	Cargo ship
8	29 April 2024	Leticia Lili	4500	5300	5	18	2 to 4	Cruise ship
8	29 April 2024	Reanna Khan	n/a	n/a	6	32	2 to 4	No vessels around to do calibrations

Week #	Date	Observer Name	Reticle Binocular Estimated Distance (m)	True Distance from Radar (m)	Sea State (Beaufort)	Wind Force (knots)	Swell (m)	Comments
1	19 January 2024	Ellisa Tienhaara	3600	3541	7	47	>2	NYK Line vessel
1	19 January 2024	Miguel Lopez	1005	900	4	21	>2	Cape tempest vessel
1	19 January 2024	Sean O'Sullivan	988	900	4	21	>2	Cape tempest vessel
2	27 January 2024	Ellisa Tienhaara	1100	926	2	3	<2	Support vessel Marianne G
2	27 January 2024	Miguel Lopez	1045	926	2	4	<2	Support vessel Marianne G
2	27 January 2024	Sean O'Sullivan	1038	926	2	4	<2	Support vessel Marianne G
3	06 February 2024	Ellisa Tienhaara	3200	3219	4	22	>2	Oldendorff vessel
3	06 February 2024	Sean O'Sullivan	2500	2400	4	22	>2	NY Tader III vessel
3	09 February 2024	Miguel Lopez	4700	5000	3	15	>2	Carnival Breeze vessel
4	13 February 2024	Brittian Francisco	514	804	3	19	<2	Support vessel Marianne G
4	13 February 2024	Daniel Ariola	1340	1126	3	19	<2	Support vessel Marianne G
4	13 February 2024	Sofia Juarez	1667	1126	3	21	<2	Support vessel Marianne G
5	19 February 2024	Brittian Francisco	1670	1372	2	5	<2	Support vessel Marianne G
5	19 February 2024	Sofia Juarez	1667	1372	2	5	<2	Support vessel Marianne G
5	19 February 2024	Daniel Ariola	957	1100	2	5	<2	Support vessel Marianne G
6	29 February 2024	Brittian Francisco	1113	1296	3	11	<2	Support vessel Marianne G
6	29 February 2024	Daniel Ariola	1116	1296	3	11	<2	Support vessel Marianne G
6	29 February 2024	Sofia Juarez	1111	1296	3	11	<2	Support vessel Marianne G
7	08 March 2024	Daniel Ariola	2233	1852	5	24	<2	Cargo vessel
7	08 March 2024	Sofia Juarez	2222	1852	5	24	<2	Cargo vessel
7	08 March 2024	Brittian Francisco	2226	1852	5	24	<2	Cargo vessel
8	12 March 2024	Brittian Francisco	1670	1926	2	10	<2	Support vessel Marianne G
8	12 March 2024	Sofia Juarez	1667	1926	2	10	<2	Support vessel Marianne G
8	12 March 2024	Daniel Ariola	1675	1926	2	10	<2	Support vessel Marianne G
9	19 March 2024	Brittian Francisco	2226	2778	3	12	<2	Cargo vessel
9	19 March 2024	Sofia Juarez	2222	2778	3	12	<2	Cargo vessel
9	19 March 2024	Daniel Airola	2233	2778	3	12	<2	Cargo vessel

# **Appendix G: PAM Calibration Certificates**



# **SM.6536 System Frequency Response**

This PAM system has been calibrated so that realistic sound level and signal amplitudes values may be displayed in PAM software. The system frequency response of the system when using this hydrophone array is shown below, and calibration settings are provided for use in Pamguard.

Table 2 provides -3 dB and -6 dB points of the system response curves for hydrophones in each group. These points delimit the 'flat' portion of the response curve. Groups H1-H2 and H3-H4 are acquired by the Fireface 800/802 sound card. Group H5-H6 is acquired by the NI USB-6251 DAQ. The frequency response curves are shown in Fig. 14.

Table 2 Frequency points for -3 dB and -6 dB sensitivity, for representative hydrophones of each group.

Hydrophone	Fireface 800, -3 dB	Fireface 800, -6 dB	USB-6251, -3 dB	USB-6251, -6 dB
H1	16-25,000 Hz	10-40,000 Hz	-	-
НЗ	400-80,000 Hz	250-80,000 Hz	-	-
H5	-	-	2,500-160,000 Hz	1,600-250,000 Hz

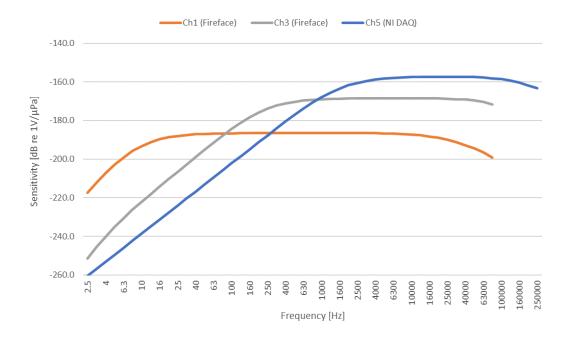


Fig. 14 System frequency response curves showing channel sensitivity for representative hydrophones of the H1-H2, H3-H4 and H5-H6 groups.



#### **Calibration Values for PAM Software**

#### **Pamguard Array Manager**

H1 (Ch0, 0.01-24 kHz) Sensitivity = -196.3 dB re: 1 V/uPa, Preamplifier Gain = +21.1 dB H2 (Ch1, 0.01-24 kHz) Sensitivity = -196.6 dB re: 1 V/uPa, Preamplifier Gain = +21.2 dB H3 (Ch2, 0.2-200 kHz) Sensitivity = -197.1 dB re: 1 V/uPa, Preamplifier Gain = +39.9 dB H4 (Ch3, 0.2-200 kHz) Sensitivity = -193.5 dB re: 1 V/uPa, Preamplifier Gain = +39.9 dB Sensitivity = -197.2 dB re: 1 V/uPa, Preamplifier Gain = +39.9 dB H6 (Ch5, 2-200 kHz) Sensitivity = -196.9 dB re: 1 V/uPa, Preamplifier Gain = +39.8 dB

#### **Pamguard Sound Acquisition**

#### NI USB-6251

#### **RME Fireface 800**



# **Depth Sensor**

The array section is terminated with a piezoresistive pressure sensor.

Pressure Sensor Rating	10 bar
Working Depth Range	0-100 m (overpressure limit = 200 m)
ADC	Measurement Computing USB-1208 LS
Range	to +2.5 V
Hardware Channel	0
Pamguard Calibration	Depth (m) = 64.8 * Voltage + 67.3 offset



## **SM.7498 System Frequency Response**

This PAM system has been calibrated so that realistic sound level and signal amplitudes values may be displayed in PAM software. The system frequency response of the system when using this hydrophone array is shown below, and calibration settings are provided for use in Pamguard.

Table 2 provides -3 dB and -6 dB points of the system response curves for hydrophones in each group. These points delimit the 'flat' portion of the response curve. Groups H1-H2 and H3-H4 are acquired by the Fireface 800/802 sound card. Group H5-H6 is acquired by the NI USB-6251 DAQ. The frequency response curves are shown in Fig. 14.

Table 2 Frequency points for -3 dB and -6 dB sensitivity, for representative hydrophones of each group.

Lydronhono	Fireface 800,	Fireface 800,	USB-6251,	USB-6251,
Hydrophone	-3 dB	-6 dB	-3 dB	-6 dB
H1	16-25,000 Hz	10-40,000 Hz	-	-
H3	400-80,000 Hz	250-80,000 Hz	-	-
H5	-	-	2,500-160,000 Hz	1,600-250,000 Hz

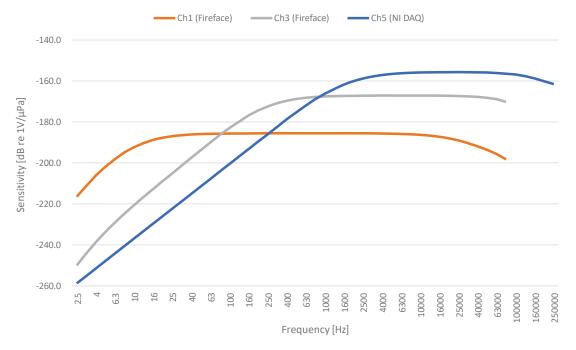


Fig. 14 System frequency response curves showing channel sensitivity for representative hydrophones of the H1-H2, H3-H4 and H5-H6 groups.



#### **Calibration Values for PAM Software**

#### **Pamguard Array Manager**

H1 (Ch0, 0.01-24 kHz)	Sensitivity = -195.2 dB re: 1 V/uPa, Preamplifier Gain = +21.0 dB
H2 (Ch1, 0.01-24 kHz)	Sensitivity = -195.4 dB re: 1 V/uPa, Preamplifier Gain = +21.1 dB
H3 (Ch2, 0.2-200 kHz)	Sensitivity = -195.6 dB re: 1 V/uPa, Preamplifier Gain = +39.8 dB
H4 (Ch3, 0.2-200 kHz)	Sensitivity = -195.4 dB re: 1 V/uPa, Preamplifier Gain = +39.8 dB
H5 (Ch4, 2-200 kHz)	Sensitivity = -195.3 dB re: 1 V/uPa, Preamplifier Gain = +39.6 dB
H6 (Ch5, 2-200 kHz)	Sensitivity = -195.5 dB re: 1 V/uPa, Preamplifier Gain = +39.7 dB

#### **Pamguard Sound Acquisition**

#### NI USB-6251

#### **RME Fireface 800**



# **Depth Sensor**

The array section is terminated with a piezoresistive pressure sensor.

Pressure Sensor Rating10 bar
Working Depth Range
ADCMeasurement Computing USB-1208 LS
Range to +2.5 V
Hardware Channel0
Pamguard CalibrationDepth (m) = 64.8 * Voltage + 67.3 offset



#### **SM.7942 System Frequency Response**

This PAM system has been calibrated so that realistic sound level and signal amplitudes values may be displayed in PAM software. The system frequency response of the system when using this hydrophone array is shown below, and calibration settings are provided for use in Pamguard.

Table 2 provides -3 dB and -6 dB points of the system response curves for hydrophones in each group. These points delimit the 'flat' portion of the response curve. Groups H1-H2 and H3-H4 are acquired by the Fireface 800/802 sound card. Group H5-H6 is acquired by the NI USB-6251 DAQ. The frequency response curves are shown in Fig. 14.

Table 2 Frequency points for -3 dB and -6 dB sensitivity, for representative hydrophones of each group.

Hydrophone	Fireface 800,	Fireface 800,	USB-6251,	USB-6251,
пушорноне	-3 dB	-6 dB	-3 dB	-6 dB
H1	16-25,000 Hz	10-40,000 Hz	-	-
H3	400-80,000 Hz	250-80,000 Hz	-	-
H5	-	-	2,500-160,000 Hz	1,600-250,000 Hz

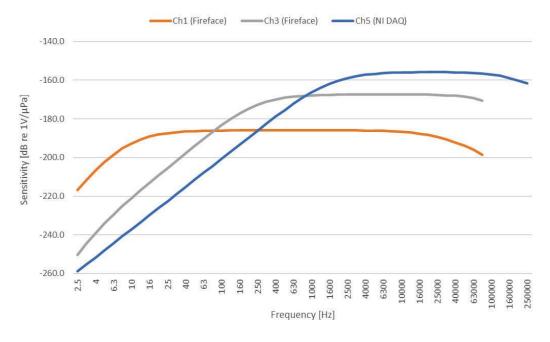


Fig. 14 System frequency response curves showing channel sensitivity for representative hydrophones of the H1-H2, H3-H4 and H5-H6 groups.



#### **Calibration Values for PAM Software**

#### **Pamguard Array Manager**

H1 (Ch0, 0.01-24 kHz)	Sensitivity = -195.7 dB re: 1 V/uPa, Preamplifier Gain = +21.0 dB
H2 (Ch1, 0.01-24 kHz)	Sensitivity = -195.3 dB re: 1 V/uPa, Preamplifier Gain = +21.0 dB
H3 (Ch2, 0.2-200 kHz)	Sensitivity = -195.5 dB re: 1 V/uPa, Preamplifier Gain = +39.9 dB
H4 (Ch3, 0.2-200 kHz)	Sensitivity = -195.5 dB re: 1 V/uPa, Preamplifier Gain = +39.9 dB
H5 (Ch4, 2-200 kHz)	Sensitivity = -195.8 dB re: 1 V/uPa, Preamplifier Gain = +39.7 dB
H6 (Ch5, 2-200 kHz)	Sensitivity = -195.8 dB re: 1 V/uPa, Preamplifier Gain = +39.7 dB

#### **Pamguard Sound Acquisition**

#### NI USB-6251

#### **RME Fireface 800**



# **Depth Sensor**

The array section is terminated with a piezoresistive pressure sensor.

Pressure Sensor Rating10 bar
Working Depth Range
ADCMeasurement Computing USB-1208 LS
Range to +2.5 V
Hardware Channel0
Pamguard CalibrationDepth (m) = 64.8 * Voltage + 67.3 offset



### **SM.8197 System Frequency Response**

This PAM system has been calibrated so that realistic sound level and signal amplitudes values may be displayed in PAM software. The system frequency response of the system when using this hydrophone array is shown below, and calibration settings are provided for use in Pamguard.

Table 2 provides -3 dB and -6 dB points of the system response curves for hydrophones in each group. These points delimit the 'flat' portion of the response curve. Groups H1-H2 and H3-H4 are acquired by the Fireface 800/802 sound card. Group H5-H6 is acquired by the NI USB-6251 DAQ. The frequency response curves are shown in Fig. 14.

Table 2 Frequency points for -3 dB and -6 dB sensitivity, for representative hydrophones of each group.

Hydrophone	Fireface 800,	Fireface 800,	USB-6251,	USB-6251,
	-3 dB	-6 dB	-3 dB	-6 dB
H1	16-25,000 Hz	10-40,000 Hz	-	-
НЗ	400-80,000 Hz	250-80,000 Hz	-	-
H5	-	-	2,500-160,000 Hz	1,600-250,000 Hz

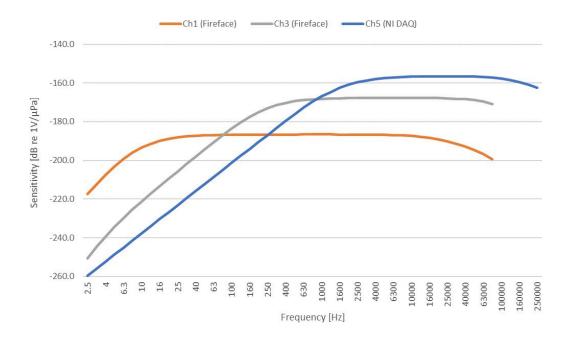


Fig. 14 System frequency response curves showing channel sensitivity for representative hydrophones of the H1-H2, H3-H4 and H5-H6 groups.



#### **Calibration Values for PAM Software**

#### **Pamguard Array Manager**

H1 (Ch0, 0.01-24 kHz) Sensitivity = -196.3 dB re: 1 V/uPa, Preamplifier Gain = +21.0 dB H2 (Ch1, 0.01-24 kHz) Sensitivity = -196.0 dB re: 1 V/uPa, Preamplifier Gain = +21.0 dB H3 (Ch2, 0.2-200 kHz) Sensitivity = -196.2 dB re: 1 V/uPa, Preamplifier Gain = +39.8 dB H4 (Ch3, 0.2-200 kHz) Sensitivity = -196.0 dB re: 1 V/uPa, Preamplifier Gain = +39.8 dB Sensitivity = -196.2 dB re: 1 V/uPa, Preamplifier Gain = +39.8 dB H5 (Ch4, 2-200 kHz) Sensitivity = -195.9 dB re: 1 V/uPa, Preamplifier Gain = +39.7 dB

#### **Pamguard Sound Acquisition**

#### NI USB-6251

#### **RME Fireface 800**



# **Depth Sensor**

The array section is terminated with a piezoresistive pressure sensor.

Pressure Sensor Rating 1	0 bar
Working Depth Range0-	-100 m (overpressure limit = 200 m)
ADC	Measurement Computing USB-1208 LS
Range	to +2.5 V
Hardware Channel 0	
Pamguard Calibration D	Pepth (m) = 64.8 * Voltage + 67.3 offset

# **Appendix H**: Vessel Specific PAM Deployment Procedures

#### PAM Hydrophone Deployment Procedures – R/V Fulmar Explorer

The deployment required two PAM operators and one gun mechanic to operate the winch.

#### Overview

The PAM equipment comprised the following items:

- 230m tow cable
- 25m hydrophone array cable containing 6 hydrophones and a depth gauge.
- 100m deck cable
- Electronic data capture and processing unit including:
  - Headphones RF transmitter
  - Fireface audio interface
  - Rackmount PC
  - Buffer interface unit
  - Integral screen and keyboard
- Backup System

The array included six hydrophones arranged in three pairs of identical specification with appropriate physical separation to provide direction-finding (bearings) to marine mammals and localization using Target Motion Analysis (TMA).

- The front pair (H1 and H2, 8m separation) consisted of two "Low Frequency" hydrophones with a response of 10Hz to 24kHz.
- The middle pair (H3 and H4, 2.0m separation) consisted of two "Broadband\_" hydrophones with a response of 200Hz to 200kHz;
- The rear pair (H5 and H6, 0.25m separation) consisted of two "Standard" hydrophones with a response of 2kHz to 200kHz.

The "Low Frequency" hydrophones were configured to detect very low frequency vocalizations while the "Broadband" and "Standard" hydrophones were configured to detect low-mid frequency and mid-high vocalizations respectively. These three pairs of hydrophones provided the capability to detect the full range of marine mammal vocalizations anticipated to be encountered.

Simulation exercises have been completed using the PAMGuard software to verify that the within-pair separation provides consistently accurate bearings to a range of marine mammal vocalizations. Test signals used in these exercises simulated right whale up-calls, broadband sperm whale clicks, delphinid whistles, and narrow band high frequency harbour porpoise clicks. Anecdotal reports from surveys utilizing Seiche PAM systems with simultaneous visual and acoustic monitoring indicate that the acoustic range estimates have been sufficiently accurate for decision-making on whether vocal animals are within or beyond a 500m mitigation zone.

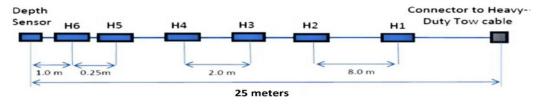


Figure 1: Schematic diagram of the hydrophone array cable indicating the position and separation of individual hydrophone elements and hydrophone pairs.

A 230-meter conventional tow cable, a 25-meter hydrophone array containing six hydrophone elements, and a 100-meter deck cable were supplied for the CGG Inception 4D OBN Survey. The 100-meter deck

cable was connected to the data processing unit (DPU) located in the instrument room and was connected via a SD-16 connector to the hydrophone tow cable. The 230-meter tow cable was spooled onto a centred gun deck winch, from where it was guided through the gun deck all the way into the water (**Figure 2**).



Figure 2. Tow cable mounted on winch and connected to the deck cable (bottom right side).

During deployment the operator ensured that the deck cable was disconnected from the tow cable at the winch and the electronics in the instrument room were powered off. The hydraulic/electric winch had to be connected prior deployment for power supply next to the gun shack. The end of the PAM cable was placed through the centre of the gun deck stern. A gun mechanic then paid out the winch toward the desired towing length while a PAM operator helped to manually push/pull the PAM cable along the deck (Figure 3).



Figure 3. PAM operators manually feeding tow cable into the gun deck. Left: PAM operator directing the cable. Middle: PAM operator placing the cable on deck. Right: PAM operator manually deploying the first 3-5 meters of the hydrophone cable.

Once the PAM cable reached the towing point of 80 meters, the gun mechanic stopped paying out the winch and the tow cable was then secured with a Chinese finger to the back deck gate. (Figure 4). The winch was then turned off and disconnected; the deck cable was connected to the tow cable on the winch before returning to the instrument room (Figure 5).



Figure 4. Gun mechanic handling the winch and PAM operators handling the PAM cable.



Figure 5. Left: Connection between tow cable and deck cable (located on winch). Right: PAM operator disconnecting the winch.






Figure 6. Chinese finger at 80-meter mark attached to gate

Figure 7: Cable deployed between arrays.

Once the PAM cable was fully deployed 80 meters astern of the vessel, the hydrophones were approximately 30 meters from the centre of the source arrays, towing at a depth 10 to 17 meters depending on sea current and vessel's speed.

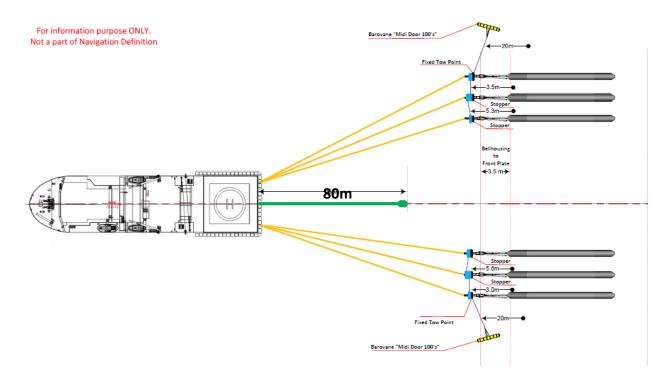


Figure 8: General Offset of PAM cable deployed with the Source deployed on board the *R/V Fulmar Explorer* for the CGG Inception 4D OBN Survey.




Figure 7: Passive acoustic monitoring station in instrument room.

#### **Pre-Deployment and Retrieval Tasks**

- Ensure the system is tested and calibrated
- Chief mechanic / SL mechanic / PAMs assess environmental conditions (consulting MOPO).

#### **Deployment**

- Ensure that the PAM electronics unit is powered down.
- Toolbox meeting alerting instrument room of pending hydrophone deployment.
- Ensure the deck cable is disconnected from the hydrophone tow cable (tape both connectors to prevent corrosion).
- Connect the power supply for the hydraulics/electric winch.
- Manually deploy the first 3 to 5 meters under the back deck gate.
- Pay out the hydrophone cable until a total length of 80m has been deployed.
- Secure the PAM cable with the Chinese finger to the back deck gate.
- Turn off and disconnect the winch.
- Connect the deck cable to the hydrophone cable.
- Power up electronics on PAM station.

#### Retrieval

- Power down electronics in instrument room.
- Toolbox meeting alerting instrument room of pending hydrophone retrieval.
- Ensure the deck cable is disconnected from the hydrophone cable (tape both connectors to prevent corrosion).
- Connect the power supply for the hydraulics/electric winch.
- Release the tow cable from the back deck gate.
- Retrieve the entire tow cable onto the winch.
- Turn off and disconnect the winch.
- Manually coil the hydrophone array cable and place it on top of the lever control of the winch.

Always ensure the deck cable is disconnected from the tow cable before operating the winch.

#### **HSE**

Normal working deck PPE was required (hard hat, boots, gloves, eye protection, and coveralls). The operation carried a relatively low risk. Hazards include working close to the side of the vessel, trip hazards, and pinch points at the winch.

A Job Safety Analysis (JSA) had been completed for this task. A JSA required for review upon any additional modifications.

### PAM Hydrophone Deployment Procedures – R/V Oceanic Champion

The hydrophone deployment procedure is a draft document and may be altered at any time to reflect changes in the deployment over time. The deployment requires the PAM operator and one additional person to complete.

#### Overview

Passive acoustic monitoring systems, designed to detect most species of marine mammals, was installed on the vessels. The systems were developed by Seiche Measurements Limited and consisted of the following main components: a tow cable with hydrophone array attachment, a deck cable, sounds cards, a computer, and a suite of analysis software. Spare systems were also present on board each vessel, in the event the main system components became damaged or inoperable. The diagram in (Figure 1) is a simplified description of the PAM system installed on the *R/V Oceanic Champion*.

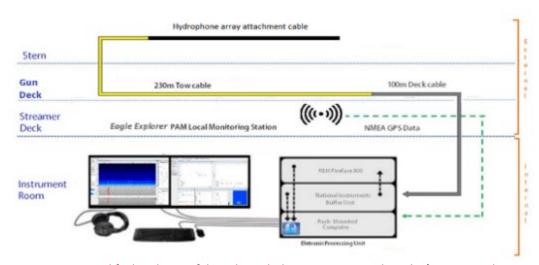


Figure 1: Simplified pathway of data through the PAM system onboard R/V Oceanic Champion.

The configuration consists of a 6-element hydrophone array and a depth gauge mounted in a detachable 25-m array section. The array is towed behind the vessel on a 230 m 'heavy' tow cable. A deck cable connects the tow cable through to the PAM base station inside the vessel. The linear hydrophone array attachment cable on the *R/V Oceanic Champion* contained six individual hydrophone elements and a depth transducer, with spacing as shown in Figure 2. The forward hydrophone pair (H1, H2) was used to analyze and record LF sound (10 through 24,000 Hz); the middle hydrophone pair (H3, H4) was used to analyze and record middle frequencies (200 through 200,000 Hz), and the trailing hydrophone pair (H5, H6) was used to analyze and record HF sound (2,000 through 200,000 Hz). These elements are mounted on a 25-m cable terminated with a Seiche 36-pin connector. The six hydrophones have been positioned in three pairs. A 100m deck cable was used to connect the hydrophone tow cable on the port side lead-in winch on the streamer deck, to the data processing unit located in the instrument room.

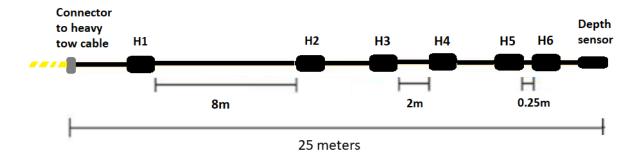


Figure 2: Schematic diagram of the hydrophone array cable indicating the position and separation of individual hydrophone elements and hydrophone pairs.

The hydrophone array section was attached to a 230-meter heavy-duty tow cable installed on the back deck of the vessel. The deck cable interfaced between the tow cable and the EPU located at the monitoring station. The EPU contained a buffer unit with Universal Serial Base (USB) output, an RME Fireface 800 Analog Digital Converter (ADC) unit with firewire output and a rack-mounted computer. A Global Positioning System (GPS) feed was supplied by each vessel's navigation system and connected to the PAM system using a USB port. Data from the hydrophone cable's depth transducer was routed through the buffer unit to the computer, via USB connection. The acoustic monitoring software PAMGuard was utilized for monitoring during the program.

Raw feed from the two designated HF hydrophone elements was digitized in the buffer unit using an analog-digital National Instruments data acquisition (DAQ) soundcard at a sampling rate of 500 kHz. The output was filtered for HF content and visualized using the PAMGuard software. A scrolling bearing/time module displayed the filtered data in real time, allowing for the detection and directional mapping of click trains. Additional components of the HF click detector system in PAMGuard were an amplitude/time display that registered click intensity data in real time, as well as click waveform, click spectrum, and Wigner plot displays, providing the PAM Operator immediate review of individual click characteristics in the identification process.

Raw feed from the designated LF hydrophone elements was routed from the buffer unit to the RME Fireface 800 unit, where it was digitized at a sampling rate of 48 kHz. The relative LF output was further processed within PAMGuard by applying Engine Noise Fast Fourier Transform (FFT) filters, including click suppression and spectral noise removal filters (e.g. median filter, average subtraction, Gaussian kernel smoothing, and thresholding).

The hydrophone cable is deployed off the port side of the *R/V Oceanic Champion* (Figure 3A). When fully deployed the hydrophone cable is positioned approximately 70m astern off the vessel's port side. The tow-hydrophone cable was reeled and suspended from the portside lead-in winch and approximately 30 meters of excess cable from the drum to the tow point was unreeled and positioned on deck (Figure 6). This excess cable allowed for the tow point to be switched from the starboard to the port side, and vice versa, when source maintenance was needed (Figure 3B). When deployed, 70m of the hydrophone cable is towed freely behind the D-rink tow point. On average, the end of the cable tows at a depth of 10m, and the center of the source is located approximately 50m from the hydrophones.

During deployment, the hydrophone array cable is paid out manually from the streamer deck, and a Chinese finger was attached to the 70-meter mark as a tow point creating a more even spread of the tension (Figure 4), and a shackle was attached to the Chinese finger (Figure 5).

When fully deployed, the shackle with a Chinese finger is then attached to a D-ring tow point on the port side or starboard side. During retrieval, the shackle is unhooked off the D-ring and the hydrophone cable is slowly pulled in by hand. The other PAM operator assists in coiling the cable on the streamer deck until the 70m cable is fully retrieved. The cable is then stored on the streamer deck for future deployment.



Figure 3: Hydrophone cable deployed from streamer deck portside lead-in (3A) and portside anchor point (3B).



Figure 4: A Chinese finger was attached to the 70-meter mark as a tow point creating a more even spread of the tension.



Figure 5: Chinese finger attached to the anchor point on the starboard side on the R/V Oceanic Champion.




Figure 6: Tow cable reeled and suspended from the portside lead-in winch and excess cable allowed for the tow point to be switched from the starboard to port side, and vice versa.

The PAM data processing unit was set up in the instrument room (Figure 7). A GPS feed (GPGGA string) was provided from the navigation via ethernet cable.



Figure 7: Passive acoustic monitoring station on the instrument room.

A 100m deck cable was routed from the instrument room to the port side streamer deck, using the existing cable trays. The cable was run from the streamer deck to the instrument room and penetrated one rock block.

- From the port side suspended winch, the cable was run along the streamer deck rail and secured.
- The cable was then run into the starboard side instrument room located at same deck level (penetrating through one rock block).
- Once it crossed the rock block, the cable was guided inside the wall to the floor and was run approximately eight meters through the floor of the instrument room to the monitoring station.

#### **Pre-Deployment Tasks**

A Chinese finger was attached to the tow-hydrophone cable approximately 70m ahead of the depth gauge. The hydrophone cable was taped before adding the Chinese finger to help reduce chaffing to the cable.

The system was tested, and the hydrophone depth gauge was calibrated.

#### **Deployment**

- Toolbox meeting alerting instrument room of pending hydrophone deployment.
- One PAM Operator and one assistant will inform the bridge by radio before starting the deployment.
- The PAM cable was previously displayed properly for deployment on the streamer deck floor.
- The PAM Operator will pay out the 70m of the PAM cable that was previously displayed into the water, while assisted by a second person.
- Attach the Chinese finger hook to the anchor shackle, located on each side of the vessel as needed.
- Inform the bridge and navigation by radio that deployment was completed.

#### Retrieval

- Toolbox meeting alerting instrument room of pending hydrophone recovery.
- One PAM Operator and one assistant will inform the bridge by radio before starting recovery.
- With the assistance of the second person unhook the Chinese finger.
- Retrieve the 70m of the PAM cable and display it on the deck properly for future deployment.
- Is not needed to lean over the back deck for retrieval, but a life vest must be worn.
- After recovery inform the bridge and navigation about the task being completed.

The winch is not needed for deployment or recovery, only for first installation and demobilization.

#### **HSE**

Normal working deck PPE is required (hard hat with security leash, boots, gloves, eye protection, and coveralls). The operation carries a relatively low risk but a life vest must be worn. Hazards include working close to the side of the vessel, trip hazards, and pinch points at the winch.

A Job Safety Analysis (JSA) has been completed for this task. The JSA will also require further review upon any additional modifications.

PAM Operators onboard the *R/V Oceanic Champion* 20/03/2024

**Appendix I**: Excel Data Sheets of Monitoring Effort, Source Operations and Detections of Protected Species During the Survey

BOEM OCS PERMIT L23-025 CGG INCEPTION 4D OBN SURVEY PROTECTED SPECIES OBSERVER REPORT | Final V2 | 15 August 2024

# **Appendix J: Letters of Data Certification**



## **Report Certification Statement**

I, Tiffany Ramdoo, am familiar with the protocols outlined in Appendix A: Seismic Survey Mitigation and Protected Species Observer Protocols, implemented by the Bureau of Ocean Energy Management (BOEM) and Bureau of Safety and Environmental Enforcement (BSEE), which provide guidelines to operators in complying with the Endangered Species Act (ESA; 16 U.S.C. §§ 1531-1544) and Marine Mammal Protection Act (MMPA; 16 U.S.C. §§1361- 1423h).

I hereby certify that, to the best of my knowledge, the data collected by the Protected Species Observer (PSOs) offshore and the information that was provided to RPS by the PSO team for our vessel to compile this report is accurate.

Name: Tiffany Ramdoo

Position: Lead PAM Operator

Date: Jul 3, 2024

I, Anna Williams, am familiar with the protocols outlined in Appendix A: Seismic Survey Mitigation and Protected Species Observer Protocols, implemented by the Bureau of Ocean Energy Management (BOEM) and the Bureau of Safety and Environmental Enforcement (BSEE), which provide guidelines to operators in complying with the Endangered Species Act (ESA; 16 U.S.C. §§ 1531-1544) and Marine Mammal Protection Act (MMPA; 16 U.S.C. §§1361- 1423h).

I hereby certify that, to the best of my knowledge, the information provided in this report that was compiled by the RPS Project Support Manager is accurate.

Name: Anna Williams

Position: Environmental Project Manager

Date: Jul 5, 2024

Signed Orna Williams
3C463427140A406...



## **Report Certification Statement**

I, Ana Lira, am familiar with the protocols outlined in Appendix A: Seismic Survey Mitigation and Protected Species Observer Protocols, implemented by the Bureau of Ocean Energy Management (BOEM) and Bureau of Safety and Environmental Enforcement (BSEE), which provide guidelines to operators in complying with the Endangered Species Act (ESA; 16 U.S.C. §§ 1531-1544) and Marine Mammal Protection Act (MMPA; 16 U.S.C. §§1361- 1423h).

I hereby certify that, to the best of my knowledge, the data collected by the Protected Species Observer (PSOs) offshore and the information that was provided to RPS by the PSO team for our vessel to compile this report is accurate.

Name: Ana Lira

Position: Lead PAM Operator

Date: jul. 3, 2024

Signed \_\_\_

I, Anna Williams, am familiar with the protocols outlined in Appendix A: Seismic Survey Mitigation and Protected Species Observer Protocols, implemented by the Bureau of Ocean Energy Management (BOEM) and the Bureau of Safety and Environmental Enforcement (BSEE), which provide guidelines to operators in complying with the Endangered Species Act (ESA; 16 U.S.C. §§ 1531-1544) and Marine Mammal Protection Act (MMPA; 16 U.S.C. §§1361- 1423h).

I hereby certify that, to the best of my knowledge, the information provided in this report that was compiled by the RPS Project Support Manager is accurate.

Name: Anna Williams

Position: Environmental Project Manager

Date: Jul 5, 2024

Signed Onna Williams

# **Appendix K**: Photographs of Protected Species Visually Detected During the Survey

## PHOTOS OF PROTECTED SPECIES – R/V FULMAR EXPLORER



Figure 1. Visual detection # 03 – Pantropical spotted dolphin – 26 February 2024



Figure 2. Visual detection # 06 – Loggerhead sea turtle – 06 March 2024




Figure 3. Visual detection # 08 – Atlantic spotted dolphin – 19 March 2024



Figure 4. Visual detection # 09 – Pantropical spotted dolphin – 19 March 2024



Figure 5. Visual detection # 11 – Unidentified sea turtle – 28 April 2024



Figure 6. Visual detection # 12 – Bottlenose dolphin – 29 April 2024



Figure 7. Visual detection # 13 – Pantropical spotted dolphin – 29 April 2024

#### PHOTOS OF PROTECTED SPECIES – R/V OCEANIC CHAMPION



Figure 1. Visual detection # 01 – Bottlenose dolphin – 27 January 2024

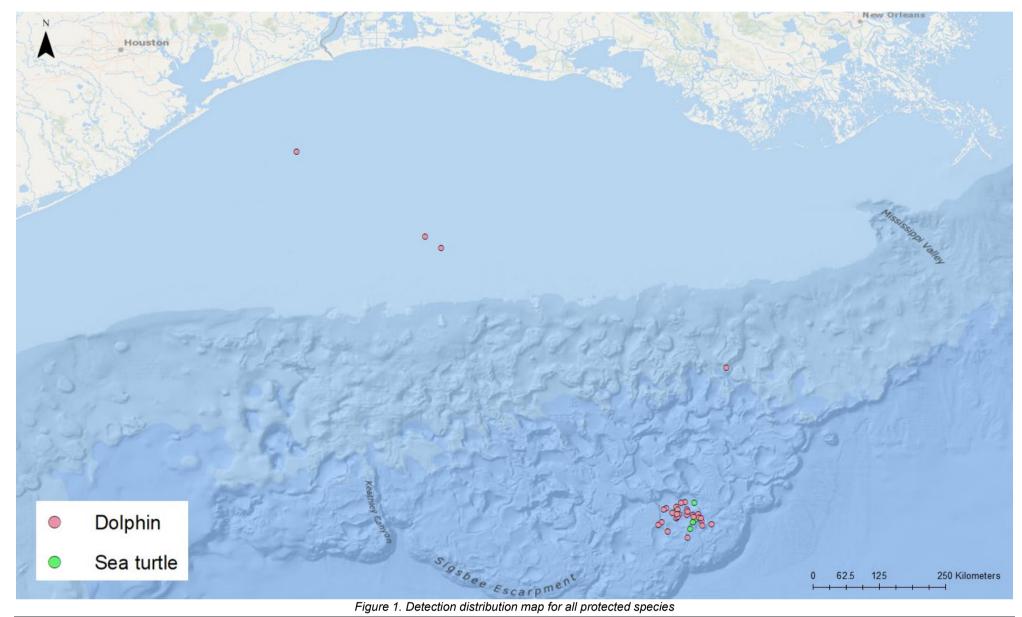


Figure 2. Visual detection # 02 – Kemp's ridley sea turtle – 07 February 2024



Figure 3. Visual Detection # 03 – Spinner dolphin – 18 February 2024

# **Appendix L**: Protected species Distribution Maps



BOEM OCS PERMIT L23-025 CGG INCEPTION 4D OBN SURVEY PROTECTED SPECIES OBSERVER REPORT | Final |

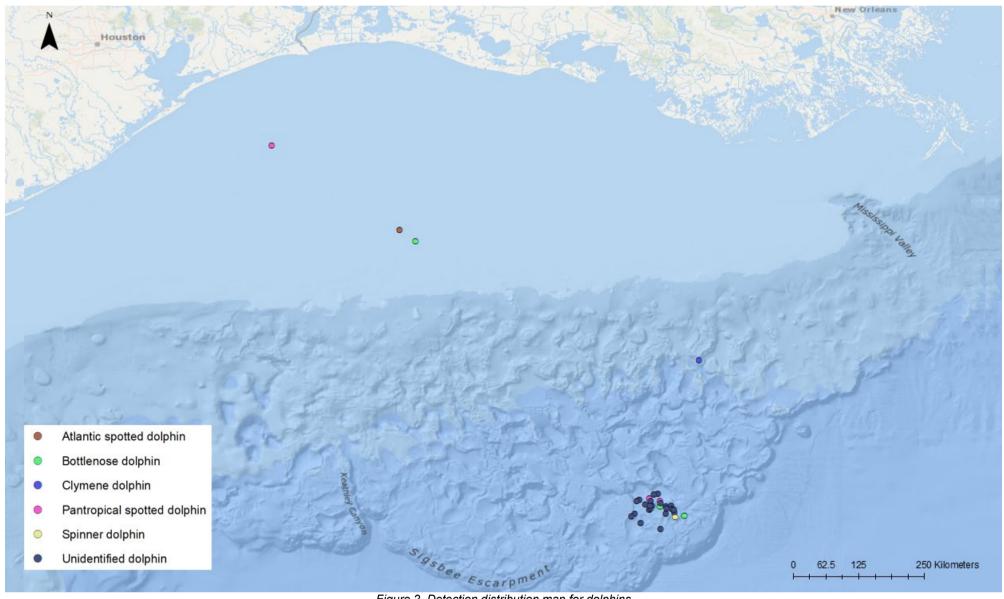


Figure 2. Detection distribution map for dolphins

BOEM OCS PERMIT L23-025 CGG INCEPTION 4D OBN SURVEY PROTECTED SPECIES OBSERVER REPORT | Final |

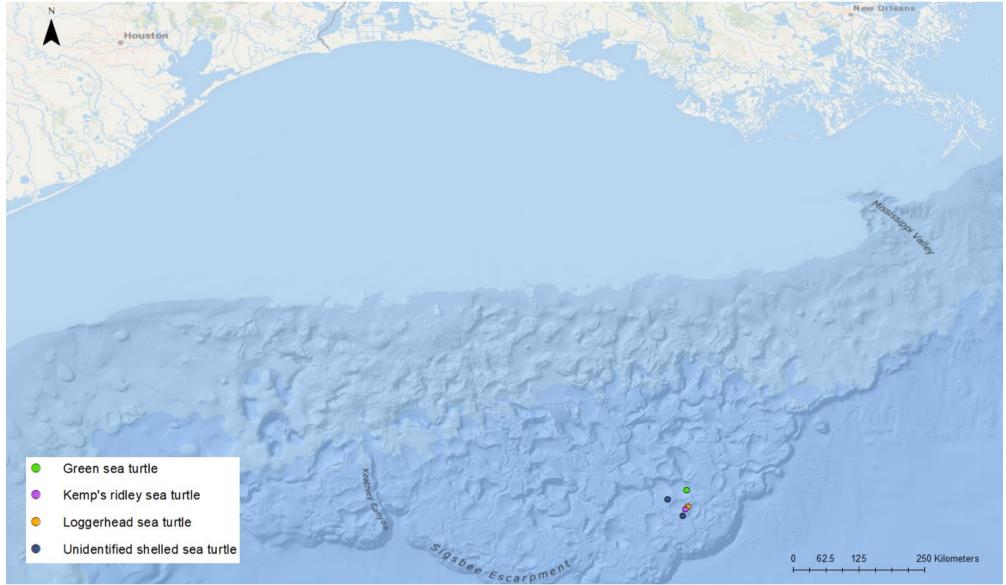


Figure 3. Detection distribution map for sea turtles

# **Appendix M**: Screenshots of Protected Species Acoustically Detected During the Survey

### ACOUSTIC DETECTIONS – R/V FULMAR EXPLORER

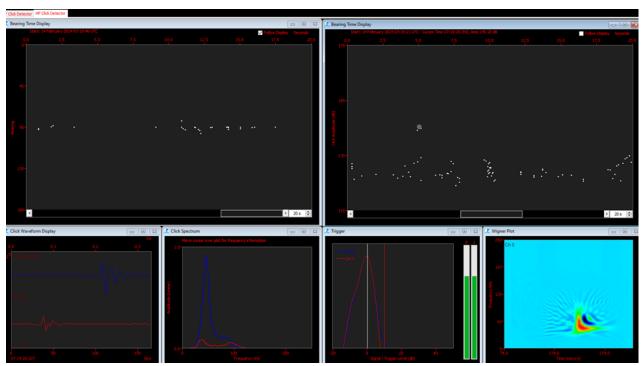


Figure 1. Acoustic Detection # 01 – Unidentified dolphin – 14 February 2024

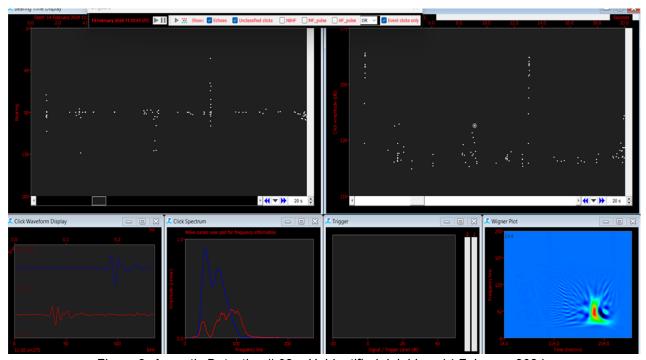


Figure 2. Acoustic Detection # 02 – Unidentified dolphin – 14 February 2024

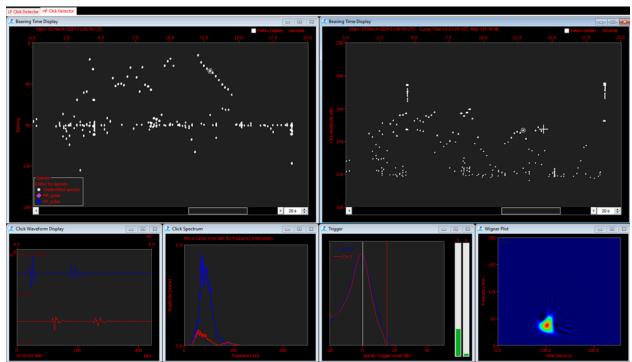


Figure 3. Acoustic Detection # 03 – Unidentified dolphin – 02 March 2024

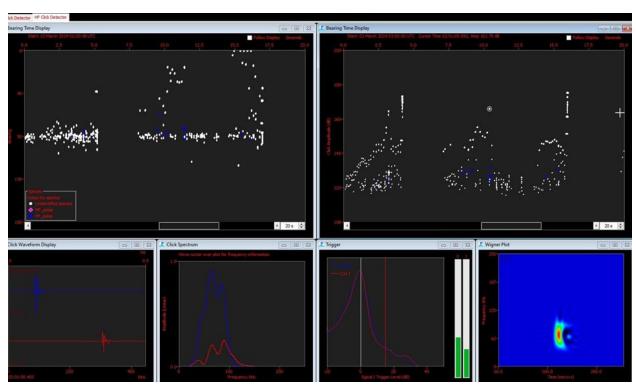


Figure 4. Acoustic Detection # 04 – Unidentified dolphin – 02 March 2024

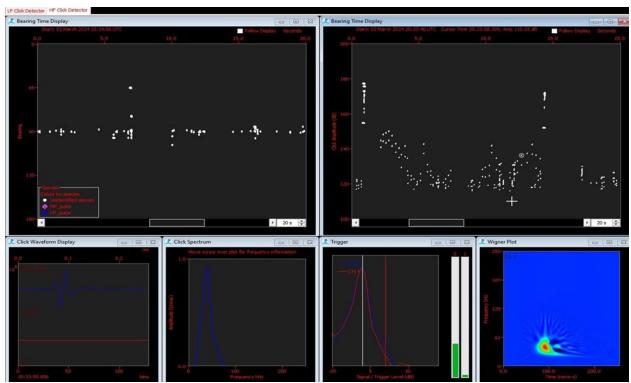


Figure 5. Acoustic Detection # 05 - Unidentified dolphin - 02 March 2024

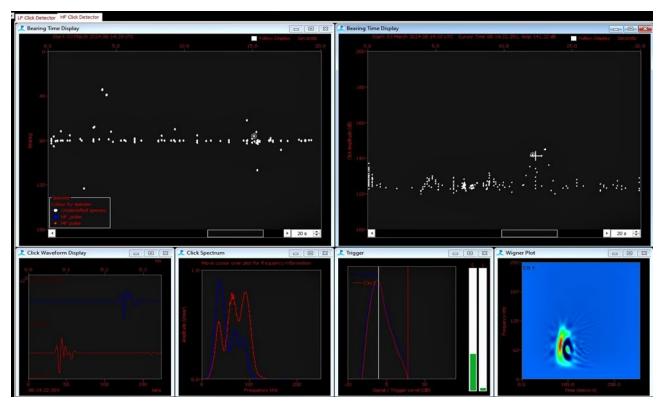


Figure 6. Acoustic Detection # 06 – Unidentified dolphin – 03 March 2024

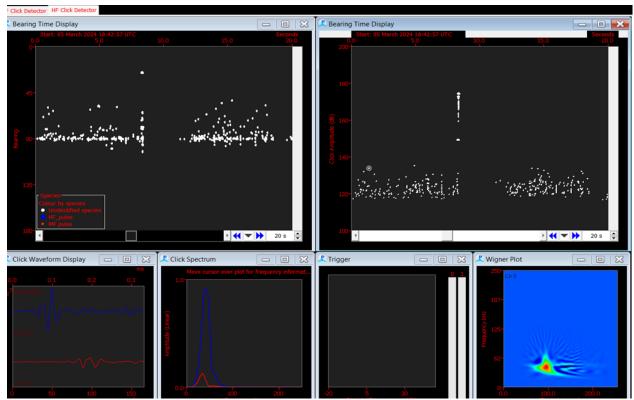


Figure 7. Acoustic Detection # 07 – Unidentified dolphin – 05 March 2024

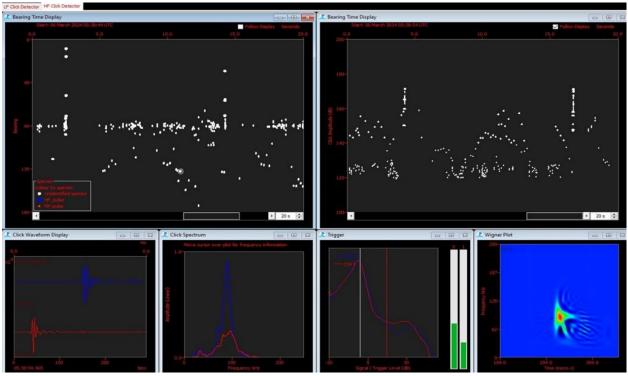


Figure 8. Acoustic Detection # 08 – Unidentified dolphin – 06 March 2024

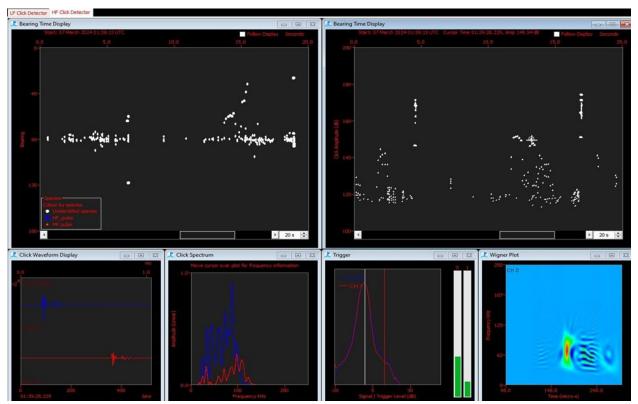


Figure 9. Acoustic Detection # 09 – Unidentified dolphin – 07 March 2024

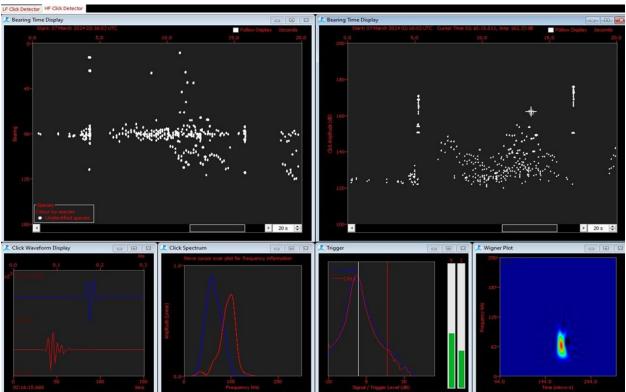


Figure 10. Acoustic Detection # 10 – Unidentified dolphin – 07 March 2024

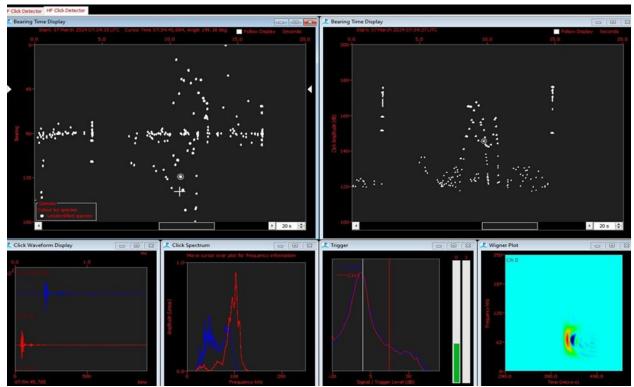


Figure 11. Acoustic Detection # 11 – Unidentified dolphin – 07 March 2024

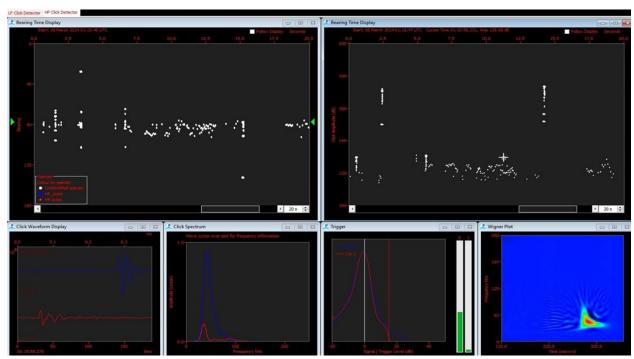


Figure 12. Acoustic Detection # 12 – Unidentified dolphin – 08 March 2024

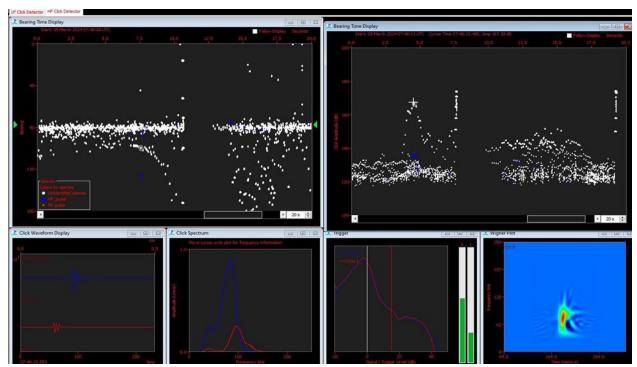


Figure 13. Acoustic Detection # 13 – Unidentified dolphin – 08 March 2024

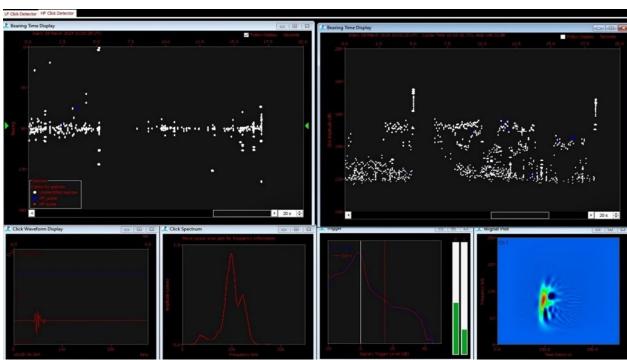


Figure 14. Acoustic Detection # 14 – Unidentified dolphin – 08 March 2024

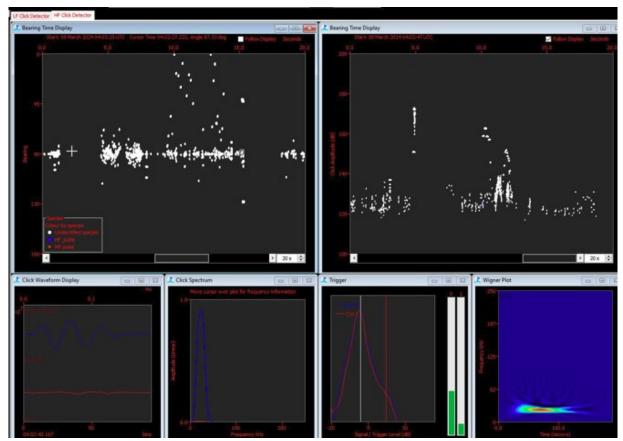


Figure 15. Acoustic Detection # 15 – Unidentified dolphin – 09 March 2024

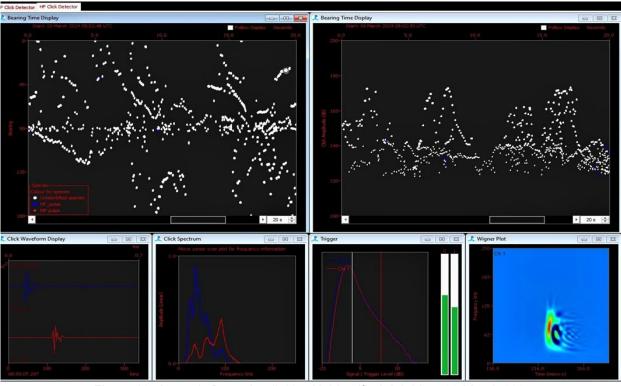


Figure 16. Acoustic Detection # 16 – Unidentified dolphin – 09 March 2024

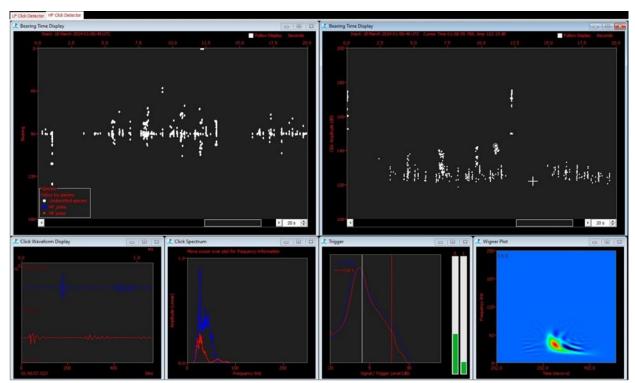


Figure 17. Acoustic Detection # 17 – Unidentified dolphin – 18 March 2024

### ACOUSTIC DETECTIONS - R/V OCEANIC CHAMPION

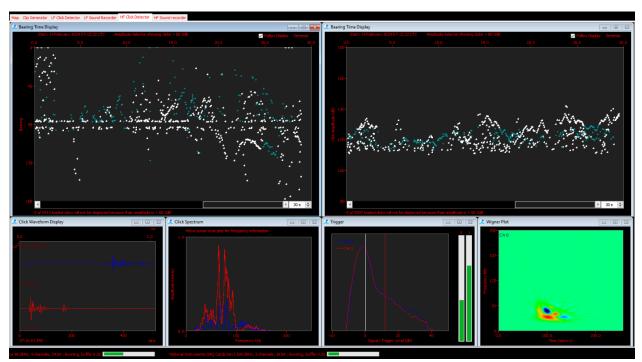


Figure 1. Acoustic detection #01 – Unidentified dolphin – 14 February 2024

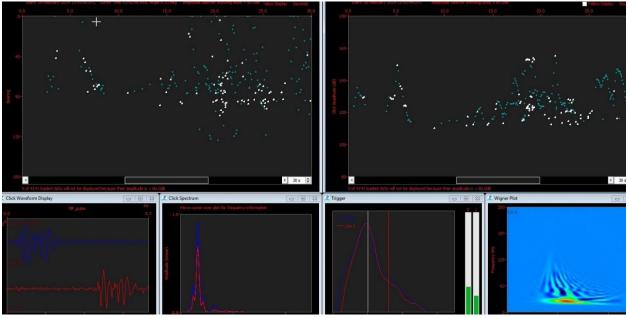


Figure 2. Acoustic detection #02 – Unidentified dolphin – 18 February 2024

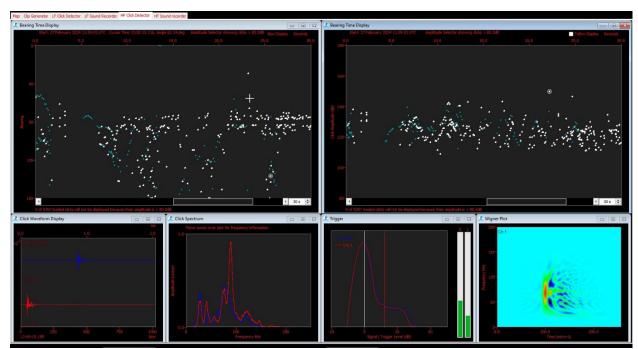


Figure 3. Acoustic Detection #03 – Unidentified dolphin – 27 February 2024

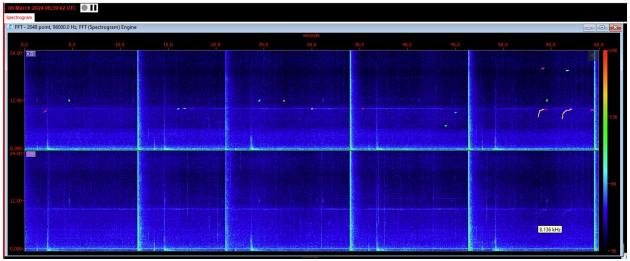


Figure 4. Acoustic Detection #04 – Unidentified dolphin – 06 March 2024

## **Appendix N**: Dead Protected Species Sighting Report

BOEM OCS PERMIT L23-025 CGG INCEPTION 4D OBN SURVEY PROTECTED SPECIES OBSERVER REPORT | Final V2 | 15 August 2024

rpsgroup.com Page 50



# CGG Permit L23-025 TGS - Oceanic Champion

## Sea Turtle Incident Report: Kemp's Ridley Turtle, Mortality 02-07-2024

Observer's full name: Ellisa Tienhaara

Reporter's full name: Miguel Angel Lopez Cuellar

**Species Identification:** Kemp's ridley turtle (*Lepidochelys kempii*)

Vessel name and type of platform: Oceanic Champion, Research vessel, Call sign: LAJQ6

Vessel speed leading up to incident (kts): 3.7 knots

Vessel heading: 284°

Vessel activity at time of incident: Full volume during a survey line

Position of vessel at time of sighting (decimal degrees): 26° 23.495'N, 091° 16.332'W

Date animal observed (MM-DD-YYYY): 02-07-2024

Time animal observed (UTC; HH:MM): 15:55

Date animal collected (if applicable) (MM-DD-YYYY): N/A Time animal collected (if applicable) (UTC; HH:MM): N/A

Wind speed and direction: 7 knots, SSE

Beaufort Sea State: 3 Visibility (km): >5 Km

Water depth (m/ft): 2236 m

Water temperature (°C): Undetermined

#### **Description of incident:**

At 15:55 UTC some marine debris was spotted off the port side bow 300 meters from the vessel. A picture of the debris was taken to further inspect what it was. Once the image was zoomed the Kemp's ridley sea turtle was seen entangled in the debris. No movement was seen from the turtle to indicate it was alive. The turtle had discolorations on its body to further indicate it was not alive.

It was determined that the individual was a Kemp's ridley turtle due to the obvious keel on its carapace, which is characteristic of this species.

It was determined that the death of the animal was not caused by this vessel or any ongoing survey operations by this vessel.





Figure 1: Entangled turtle.



Figure 2: Entangled turtle.



Photograph/Video taken: YES NO
If Yes, was the data provided to NMFS? Yes

Date and Time reported to NMFS Stranding Hotline: 02/08/2024, 01:39 UTC

#### **Sea Turtle Species Information:** (please designate cm/m or inches)

Species: Kemp's ridley turtle (Lepidochelys kempii)

Weight (kg or lbs): Undetermined

Sex (M/F): Undetermined How was sex determined: N/A

Straight carapace length: Undetermined Straight carapace width: Undetermined Curved carapace length: Undetermined Curved carapace width: Undetermined

Plastron length: Undetermined Plastron width: Undetermined Tail length: Undetermined Head width: Undetermined

Condition of specimen/description of animal: Based on photographic material, the animal seemed to be entangled by one of its limbs. One of the flippers seems to have

sunburns. Carapace seemed to remain in good condition.

#### **Existing Tag Information:**

Left flipper: N/A Right flipper: N/A PIT Tag #: N/A

#### Miscellaneous:

Genetic biopsy collected: N/A

Fate of animal: N/A

#### **Turtle Release Information:**

Date: N/A Time: N/A

Latitude: N/A Longitude: N/A

State: N/A County: N/A

Remarks: (note if turtle was involved with tar or oil, gear or debris entanglement, wounds, or mutilations, propeller damage, papillomas, old tag locations, etc.): The turtle was entangled in a net that contained what appeared to be a box or package.