Draft Recovery Plan for the Southern Distinct Population Segment of North American Green Sturgeon

(Acipenser medirostris)



Underwater photograph of a North American green sturgeon. Credit: Thomas Dunklin

January 2018

Draft Recovery Plan for the Southern Distinct Population Segment of North American Green Sturgeon

(Acipenser medirostris)

Prepared by
National Marine Fisheries Service
West Coast Region
California Central Valley Office
Sacramento, California



Approved:
Assistant Administrator for Fisheries
National Marine Fisheries Service
National Oceanic and Atmospheric Administration
D .

Disclaimer

Recovery plans delineate such reasonable actions as may be necessary, based upon the best scientific and commercial data available, for the conservation and survival of listed species. Plans are published by the National Marine Fisheries Service (NMFS), sometimes prepared with the assistance of recovery teams, contractors, State agencies and others. Recovery plans do not necessarily represent the views, official positions or approval of any individuals or agencies involved in the plan formulation, other than NMFS. They represent the official position of NMFS only after they have been signed by the Assistant Administrator. Recovery plans are guidance and planning documents only; identification of an action to be implemented by any public or private party does not create a legal obligation beyond existing legal requirements. Nothing in this plan should be construed as a commitment or requirement that any Federal agency obligate or pay funds in any one fiscal year in excess of appropriations made by Congress for that fiscal year in contravention of the Anti-Deficiency Act, 31 U.S.C. 1341, or any other law or regulation. Approved recovery plans are subject to modification as dictated by new findings, changes in species status, and the completion of recovery actions. It should be noted that the Endangered Species Act exempts recovery teams from the Federal Advisory Committee Act (FACA) requirements.

Citation of this document should read as follows:

National Marine Fisheries Service. 2018. Recovery Plan for the Southern Distinct Population Segment of North American Green Sturgeon (*Acipenser medirostris*). National Marine Fisheries Service, Sacramento, CA.

Additional copies may be obtained from: National Marine Fisheries Service 650 Capitol Mall, Suite 5-100 Sacramento, CA 95814-4706

On Line:

http://www.westcoast.fisheries.noaa.gov/protected_species/green_sturgeon/green_sturgeon_pg.h_tml

Recovery plans can be downloaded from the National Marine Fisheries Service website: https://www.fisheries.noaa.gov/national/endangered-species-conservation/recovery-species-under-endangered-species-act

Acknowledgements

NMFS gratefully acknowledges the commitment and efforts of the following Recovery Team members and thanks them for generously contributing their time and expertise to the development of the Green Sturgeon Recovery Plan.

Green Sturgeon Recovery Team

Ray Beamesderfer

R2 Resource Consultants

Josh Israel

U.S. Bureau of Reclamation

Russ Bellmer

California Department of Fish and Wildlife

Steve Lindley

NMFS Southwest Fisheries Science Center

Richard Corwin

U.S. Bureau of Reclamation (retired)

Mary Moser

NMFS Northwest Fisheries Science Center

Daniel Erickson

Oregon Department of Fish and Wildlife

Mike Parsley

U.S. Geological Survey (retired)

Marty Gingras

California Department of Fish and Wildlife

Bill Poytress

U.S. Fish and Wildlife Service

Alicia Seesholtz

California Department of Water Resources

NMFS WCR Green Sturgeon Team

Phaedra Doukakis
Sacramento, CA
Sacramento, CA
Sacramento, CA

Douglas HamptonSusan WangSacramento, CALong Beach, CA

Joe HeubleinJulie WeederSacramento, CAArcata, CA

Melissa NeumanDavid WoodburyLong Beach, CASanta Rosa, CA (retired)

Additional thanks are due to other contributors, including Charlotte Ambrose, Johnathon Bishop, Bob Coey, Julie Day, Dan Lawson, and Rick Rogers, NMFS and co-manager reviewers, and three reviewers from the Center for Independent Experts.

Table of Contents

Disclaimer	ii
Acknowledgements	iii
List of Appendices	v
List of Acronyms and Abbreviations	vi
Executive Summary	1
Chapter I. Background	4
Status of the Species	4
Description and Taxonomy	4
Population Trends	5
Distribution	5
Life History/Habitat Requirements	11
Reasons for Listing	13
Critical Habitat	16
Threats Assessment	19
Known Biological Constraints and Needs	37
Chapter II. Recovery Goal, Objective, and Criteria	37
Recovery Goal	37
Recovery Objective	37
Recovery Criteria	37
Chapter III. Recovery Strategy	45
Biological Needs, Significant and Potential Threats	45
Primary Focus and Justification of Recovery Strategy	45
Schedule	57
Chapter IV. Recovery Program	58
Supporting Program - Monitoring	66
Supporting Programs – Education and Outreach	67
Implementation Schedule & Costs	68
Literatura Citad	77

List of Appendices

Appendix A Threats Assessment Methodology

List of Acronyms and Abbreviations

ACID Anderson–Cottonwood Irrigation District

ADEC Alaska Department of Environmental Conservation

Army Corps United States Army Corps of Engineers

BMP Best Management Practice BRT Biological Review Team

C Celsius

CBE Coastal Bays and Estuaries

CDFG California Department of Fish and Game (up to 12-31-2012)

CDFW California Department of Fish and Wildlife (aka CDFG prior to 2013)

CDWR California Department of Water Resources

cfs cubic feet per second

CALFED California Federal Bay-Delta Program
CVPIA Central Valley Project Improvement Act
DIDSON Dual Frequency Identification Sonar

dph Days post hatch

DPS Distinct Population Segment EMF Electromagnetic fields

EPA United States Environmental Protection Agency

ESA Endangered Species Act

FMEP Fishery Management Evaluation Plan

FR Federal Register

GCID Glenn Colusa Irrigation District

nDPS Northern Distinct Population Segment

NM Nearshore Marine

NMFS National Marine Fisheries Service

NOAA National Oceanic and Atmospheric Administration
Oregon DEQ Oregon Department of Environmental Quality
ODFW Oregon Department of Fish and Wildlife

PCBs Polychlorinated Biphenyls
PCE Primary Constituent Element
RBDD Red Bluff Diversion Dam

RKM River Kilometer

sDPS Southern Distinct Population Segment SFBDE San Francisco Bay Delta Estuary

SRB Sacramento River Basin SWP State Water Project

TCD Temperature Control Device

TL Total Length

USBR United States Bureau of Reclamation USFWS United States Fish and Wildlife Service

USGS United States Geological Survey
WDOE Washington Department of Ecology

WDFW Washington Department of Fish and Wildlife

Executive Summary

Species Status

The southern distinct population segment (sDPS) of North American green sturgeon (*Acipenser medirostris*) is an anadromous, long-lived, late maturing species that spawns in the Sacramento River Basin, located in the Central Valley of California. It spends most of its life in the nearshore marine environment and coastal bays and estuaries along the west coast of North America. On April 7, 2006, NMFS listed sDPS green sturgeon as a threatened species under the Endangered Species Act (ESA) (71 FR 17757, April 7, 2006). This determination was based on the fact that the Sacramento River basin contains the only known sDPS spawning population, information suggesting population decline, and habitat loss and degradation in the Sacramento River Basin. Since the listing of the sDPS, a number of habitat restoration actions within the Sacramento River Basin have occurred and spawning has been documented in the Feather River (Seesholtz et al. 2015), but many significant threats have not been addressed. Currently, the majority of sDPS green sturgeon spawning occurs within a single reach of the mainstem Sacramento River, placing the species at increased risk of extinction due to stochastic events.

Recovery Goal, Objective, and Criteria

The goal of this recovery plan is to recover sDPS green sturgeon and consequently remove it from the Federal List of Endangered and Threatened Wildlife. Achieving this goal will have a number of economic, societal, and ecosystem benefits. Delisting of the sDPS may result in opening fisheries that were closed due to direct or incidental sDPS mortality, resulting in economic and recreational benefits. The ESA regulatory burden will also be eased for fisheries, water resource, industrial, and commercial activities. Accomplishing the habitat restoration measures will also result in more functional ecosystems that support other economic activities and contribute to the conservation and recovery of other species.

To achieve delisting, the objective of this recovery plan is to increase sDPS green sturgeon abundance, distribution, productivity, and diversity by alleviating significant threats. To determine when these threats have been alleviated and the sDPS green sturgeon population has recovered, the following criteria have been developed:

Demographic Recovery Criteria

- 1. The adult sDPS green sturgeon census population remains at or above 3,000 for 3 generations (this equates to a yearly running average of at least 813 spawners for approximately 66 years). In addition, the effective population size must be at least 500 individuals in any given year and each annual spawning run must be comprised of a combined total, from all spawning locations, of at least 500 adult fish in any given year.
- 2. sDPS green sturgeon spawn successfully in at least two rivers within their historical range. Successful spawning will be determined by the annual presence of larvae for at least 20 years.

- 3. A net positive trend in juvenile and subadult abundance is observed over the course of at least 20 years.
 - 4. The population is characterized by a broad distribution of size classes representing multiple cohorts that are stable over the long term (20 years or more).
 - 5. There is no net loss of sDPS green sturgeon diversity¹ from current levels.

Threats-based Recovery Criteria

- 1. Access to spawning habitat is improved through barrier removal or modification in the Sacramento, Feather, and/or Yuba rivers such that successful spawning occurs annually in at least two rivers. Successful spawning will be determined by the annual presence of larvae for at least 20 years.
- 2. Volitional passage is provided for adult green sturgeon through the Yolo and Sutter bypasses.
- 3. Water temperature and flows are provided in spawning habitat such that juvenile recruitment is documented annually. Recruitment is determined by the annual presence of age-0 juveniles in the lower Sacramento River or San Francisco Bay Delta Estuary. Flow and temperature guidelines have been derived from analysis of inter-annual spawning and recruitment success and are informing this criterion.
- 4. Adult contaminant levels are below levels that are identified as limiting population maintenance and growth.
- 5. Operation guidelines and/or fish screens are applied to water diversions in mainstem Sacramento, Feather, and Yuba rivers and San Francisco Bay Delta Estuary such that early life stage entrainment is below a level that limits juvenile recruitment.
- 6. Take of adults and subadults through poaching and state, federal and tribal fisheries is minimal and does not limit population persistence and growth.

Recovery Strategy & Actions

In order to recover sDPS green sturgeon, 20 recovery actions are presented that aim to restore passage and habitat, reduce mortality from fisheries, entrainment, and poaching, and address threats in the areas of contaminants, climate change, predation, sediment loading and oil and chemical spills. Most of the recovery efforts focus on the Sacramento River Basin and San Francisco Bay Delta Estuary environments, as threats in spawning and rearing habitats were considered the greatest impediments to recovery. Priority recovery actions aim to incrementally restore habitat below Keswick, Oroville, and Englebright dams, provide volitional passage upstream of the boulder weir at Sunset Pumps on the Feather River and at Daguerre Point Dam on the Yuba River, support adequate water flow and temperature on the Sacramento, Feather, and Yuba rivers now and in the future, reduce stranding at Yolo and Sutter bypasses and other sources of take (e.g., fisheries bycatch), improve rearing habitats in the San Francisco Bay

Delta Estuary, and ameliorate the risk posed by entrainment in water diversions and

¹ Diversity refers to variation in life history, behavior, age structure, genetics, and physiology. Our current understanding of sDPS green sturgeon diversity is described in this recovery plan and published literature (e.g., Israel et al. 2004, Lindley et al. 2008, 2011; Anderson et al. 2017).

contaminants. Additional recovery actions address predation and non-point source sediment loading. These actions will likely have less of a direct and immediate impact in terms of meeting the recovery criteria, and are thus considered secondary in priority.

The recovery strategy calls for simultaneous implementation of research, monitoring, and education and outreach programs. The 16 research priorities identified focus on the same recovery action topics discussed above as well as competition for habitat, altered prey base, the potential impact of non-native species, and disease. The monitoring program focuses on demonstrating attainment of demographic and threat-based recovery criteria, tracking the effectiveness of recovery actions, and filling critical data gaps in the life-history of sDPS green sturgeon. The education and outreach program seeks to gain public and agency partner support and facilitate recovery plan implementation. Working with partners to secure funding for implementing this recovery plan is also an essential component of the plan.

Estimated Date and Cost of Recovery

Based on the identified recovery actions, the estimated cost for the first 20 years of implementation is \$236 million. Many of the most costly recovery actions (e.g., barrier removal, increased enforcement, addressing entrainment at diversions) have multi-species benefits and may be covered under recovery efforts for other species. For example, the recovery plan for ESA-listed Central Valley salmonids (NMFS 2014) includes recovery actions designed to improve watershed-wide processes that will likely benefit sDPS green sturgeon by restoring natural ecosystem functions. Specific actions to improve Delta habitat, remove barriers, and reduce entrainment could aid in the recovery of the sDPS green sturgeon and reduce the recovery plan cost by \$17 million.

It is anticipated that the recovery of sDPS green sturgeon is likely to be a long process. Restoring habitat by providing adequate water flow and temperature and addressing migration barriers is likely to take ten years or more. Due to green sturgeon's slow maturation and low recruitment rate, increases in abundance may not be observed for three to four generations following habitat improvement. Given a generation time for sDPS green sturgeon of approximately 22 years, a substantial increase in adult abundance in response to habitat-based recovery actions may not be observed for 66-88 years. Funds will thus likely be needed to monitor adult abundance after the first 20 years, for a total additional cost of \$25-40 million. Additional funds may also be needed to monitor larval, juvenile, and subadult lifestages in order to meet the demographic criteria.

Chapter I. Background

The purpose of this recovery document is to guide implementation of the recovery of the southern Distinct Population Segment (sDPS) of North American green sturgeon (*Acipenser medirostris*). Section 4(f) of the Endangered Species Act (ESA) directs NOAA's National Marine Fisheries Service (NMFS) to develop and implement recovery plans for threatened and endangered species, unless such a plan would not promote conservation of the species. The recovery recommendations detailed herein aim to resolve the main threats to the sDPS and ensure self-sustaining populations in the wild into the future.

Status of the Species

On April 7, 2006, NMFS determined that the sDPS warranted listing as a threatened species (71 FR 17757), effective July 6, 2006. This determination was based on: (1) the fact that the spawning adult population occurred in only one river system (i.e., Sacramento River); (2) evidence of lost spawning habitat in the Sacramento and Feather rivers; (3) threats to habitat quality and quantity in the Sacramento River and Delta System; and (4) fish salvage data exhibiting a negative trend in juvenile sDPS abundance. The sDPS was assigned a recovery priority number of 5 under the ESA on a scale of 0-10 under the current guidance (i.e., 55 FR 24296, June 15, 1990). A priority number of 5 indicates a moderate risk of extinction. The priority number reflects the presence of factors that may limit sDPS recovery such as conflicting uses of water within its habitat (e.g., agriculture, urban) as detailed in this document. The recovery potential for this species is likely high, however, if sources of mortality and activities that decrease habitat quality and quantity, particularly in spawning and rearing habitat, are limited.

Description and Taxonomy

habitat degradation and loss.

and Family Acipenseridae (Billard and Lecointre 2000). Part of the Class of bony fishes (Osteichthyes), sturgeons are unique in having a mostly cartilaginous skeleton and having scutes covering their bodies rather than scales. All sturgeons inhabit the Northern Hemisphere, reproduce in freshwater, and are characterized by late maturity and a long lifespan. Most species are benthic feeders. Many sturgeons are of conservation concern due to historical overfishing for meat and black caviar, poaching, and/or spawning

species of sturgeon within the Order Acipenseriformes

The North American green sturgeon is one of 27




Figure 1. Lateral and ventral morphological differences between green sturgeon (a-b) and white sturgeon (c-d).

The North American green sturgeon was first described by Ayres (1854) in San Francisco Bay. The species was once considered to be conspecific with the Sakhalin sturgeon (*A. mikadoi*), but genetic differences later confirmed the species as distinct (Birstein and Bemis 1997). Green

sturgeon share the west coast of North America with the white sturgeon, *A. transmontanus* (Moyle 2002), and may be distinguished from this sympatric sturgeon by their olive green color, barbel placement (closer to the mouth than the tip of their snout), a prominent green stripe on the lateral and ventral sides of their abdomen, the number of dorsal and lateral scutes, the presence of one large scute behind the dorsal and anal fins (which is absent in white sturgeon), and the location of the vent (North et al. 2002; Figure 1).

Two distinct population segments are recognized within the North American green sturgeon based on genetic information and spawning site fidelity: the sDPS and a northern DPS (nDPS) of green sturgeon (68 FR 4433, January 23, 2003; Adams et al. 2002; Israel et al. 2004). The sDPS of green sturgeon is only known to spawn in the Sacramento River basin. The nDPS of green sturgeon spawns in the Rogue River in southern Oregon and the Klamath River in northern California. Recent genetic analysis of samples from five non-juvenile green sturgeon collected in the Eel River confirms the nDPS assignment (Anderson et al. 2017). Recent study further suggests a spawning population in the Eel River (Stillwater Sciences and Wiyot Tribe Natural Resources Department. 2017). A juvenile collected in the Columbia River has been assigned to the nDPS (Schreier et al. 2016), but no further evidence of spawning is currently available. The northern and southern DPS inhabit similar estuarine and marine habitats along the west coast and are morphologically similar; genetic analysis is the only method currently available to identify them to DPS in these habitats. The nDPS is considered a NMFS Species of Concern (http://www.nmfs.noaa.gov/pr/species/concern/).

Population Trends

Several challenges exist in understanding population trends in sDPS green sturgeon. Sturgeon catch in California was not historically reported by species and green sturgeon harvest in other areas probably included mixtures of nDPS and sDPS fish. At present, the most useful dataset for examining population trends comes from Dual Frequency Identification Sonar (DIDSON) surveys in the Sacramento River, which began in 2010. These surveys have been used to estimate the abundance of sDPS adults—current estimate 2,106 (95% confidence interval [CI] = 1,246-2,966; Mora 2016). Mora (2016) also applied a conceptual demographic structure to that adult population estimate resulting in an sDPS subadult population estimate of 11,055 (95% CI = 6,540-15,571). The DIDSON surveys and associated modeling will eventually provide population trend data. Other efforts to track population trends are underway using tagging and fisheries data and larval capture as reviewed in Heublein et al. (2017a).

Distribution

The sDPS of the anadromous green sturgeon occurs along the western seaboard of the US (Figure 2). Non-spawning adult and subadult nDPS and sDPS green sturgeon spend much of their lives coexisting in marine and estuarine waters from the Bering Sea, Alaska (Colway and Stevenson 2007) to El Socorro, Baja California, Mexico (Rosales-Casian and Almeda-Juaregui 2009). Telemetry, genetic, and fisheries data suggest that sDPS green sturgeon generally occur from Graves Harbor, Alaska to Monterey Bay, California (Moser and Lindley 2007; Lindley et al. 2008, 2011; Schreier et al. 2016) and, within this range, frequent coastal waters of Washington, Oregon, Vancouver Island, and San Francisco and Monterey bays (Huff et al.

- 2012). Adult and subadult sDPS green sturgeon occur in relatively large concentrations in summer and autumn within coastal bays and estuaries including the Columbia River estuary, Willapa Bay, Grays Harbor and the Umpqua River estuary (Moser and Lindley 2007; Lindley et al. 2008, 2011; WDFW and ODFW 2012; Schreier et al. 2016) making these habitats important to sDPS conservation. Within the nearshore marine environment, sDPS green sturgeon were most often encountered in marine waters less than a depth of 110 m (Erickson and Hightower 2007). Although the nDPS and sDPS coexist in the marine environment, the
- two DPSs only enter spawning areas of their respective natal rivers (Lindley et al. 2011).

223 Within the freshwater portion of their range, sDPS distribution is limited by permanent or flow-224 dependent barriers (Figures 3-6; Mora et al. 2009). Keswick Dam (rkm 486, completed in 225 1950), Shasta Dam (rkm 505, completed in 1944), and Fremont Weir and Sutter Bypass/Tisdale 226 Weir (both flow-dependent) on the Sacramento River and Oroville Dam (rkm 116, completed 227 in 1968) on the Feather River are impassible barriers (71 FR 17757, April 7, 2006). Potential 228 barriers to adult migration also include the Sacramento Deep Water Ship Channel locks, the 229 Anderson Cottonwood Irrigation District Dam (ACID; rkm 479, completed in 1937; typically 230 operated from April through October), the Delta Cross Channel Gates on the Sacramento River, 231 and Sunset Pumps (rkm 39, originally completed in 1800s, reconfigured 2003) on the Feather 232 River (BRT 2005; 71 FR 17757, April 7, 2006). The Fish Barrier Dam (rkm 108.5, completed in 1964) on the Feather River and the Daguerre Point Dam (rkm 19, completed in 1910) on the 233 234 lower Yuba River are also recognized as limiting the distribution of the sDPS (74 FR 52300. 235 October 9, 2009). Mora et al. (2009) showed that suitable habitat exists above Englebright 236 Dam (rkm 39, completed in 1941) on the Yuba River, thus Englebright Dam can also be 237 considered a barrier. Additional potential barriers on the Feather River include Thermalito 238 Diversion Dam (rkm 109, completed in 1968). On the Sacramento, features such as scour 239 pools, borrow pits, and swales within bypasses can also potentially strand green sturgeon when 240 bypass flooding flows recede. Two barriers originally cited in the listing decision as posing a 241 limit to distribution have undergone changes since the listing: Red Bluff Diversion Dam 242 (RBDD; rkm 391, completed 1964) on the Sacramento River and Shanghai Bend on the Feather River. The decommissioning of RBDD in 2013 now permits passage of the sDPS 243 244 during all months that they are present in the river. The breach of Shanghai Bend on the 245 Feather River in early 2012 likely also eliminated this naturally formed passage barrier (flow

dependent) in the lower Feather River (NMFS 2015).

246

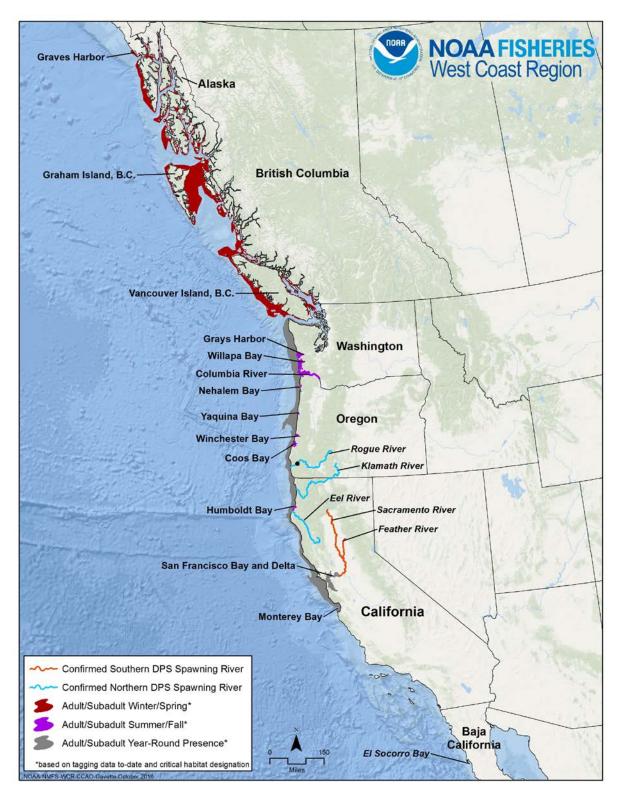


Figure 2. Map of west coast of North America showing distribution of adult and subadult sDPS green sturgeon.

The Sacramento River watershed is the only confirmed historical and present spawning area for the sDPS (Adams et al. 2007). Within the Sacramento River, the sDPS spawns from the GCID area (rkm 332.5) to Cow Creek (rkm 451) based on adult distribution (Klimley et al. 2015a; Heublein et al. 2009), with egg mat sampling confirming spawning between the GCID area and Inks Creek (rkm 426) (Poytress et al. 2015). Adults, eggs and larvae can occur in the latter area during spawning and rearing periods. Spawning at the Thermalito Afterbay Outlet in the Feather River was first documented in June 2011 (Seesholtz et al. 2015) by the presence of fertilized eggs collected from egg mats and was coincident with the above average flows during a wet year. Adult sturgeon have been detected in other areas in the Feather River (i.e., from the Fish Barrier Dam to Shanghai Bend), but aside from the Thermalito Afterbay Outlet, spawning has only been confirmed in one year (2017) at the Fish Barrier Dam. At least one larval or post-larval green sturgeon has been reported during salvage in the south Delta and larval white sturgeon are periodically collected during high outflows in the San Francisco Bay Delta Estuary, well downstream of documented spawning habitat. Based on these limited data, larval distribution may extend 100 km or more downstream from spawning habitats on the Sacramento and Feather rivers in high flow years. This estimated downstream distribution corresponds with the Colusa area on the Sacramento River (rkm 252) and the confluence of the Sacramento and Feather rivers near Verona (rkm 129) for larvae originating in the Sacramento and Feather Rivers, respectively, although distribution will be influenced by spring and summer flows.

It is unknown how long juveniles remain in upriver rearing habitats after metamorphosis. Juveniles may remain upriver for at least several months before entering the Delta to rear prior to ocean entry (Radtke 1966). The Sacramento River is an important migratory corridor for larval and juvenile sturgeon during their downstream migration to the San Francisco Bay Delta Estuary. The San Francisco Bay Delta Estuary provides year-round rearing habitat for juveniles, as well as foraging habitat for non-spawning adults and subadults in the summer months (NMFS 2008).

Presumed sDPS green sturgeon have also been documented in other tributaries and river systems. Adult green sturgeon have been observed in the lower Yuba River downstream of Daguerre Point Dam, but spawning has not been documented (Cramer Fish Sciences 2011). Data from angler self-reporting indicate catch of green sturgeon in the San Joaquin River between 2007 and 2016 (DuBois et al. 2014; DuBois and Harris 2015, 2016; DuBois and Danos 2017). Spawning could have been supported in the San Joaquin River based on the habitat that existed in this system historically (Adams et al. 2007; Mora et al. 2009), but spawning has not been documented historically or currently. Sightings of green sturgeon have also been recorded in the Bear River (USFWS 1995; Beamesderfer et al. 2004). Although sturgeon have been observed in the Russian River, the only known photo is of a white sturgeon. The American, Stanislaus, and Tuolumne rivers may have historically supported the sDPS based on habitat attributes, but no confirmed green sturgeon sightings exist (Beamesderfer et al. 2004).

292 2004).

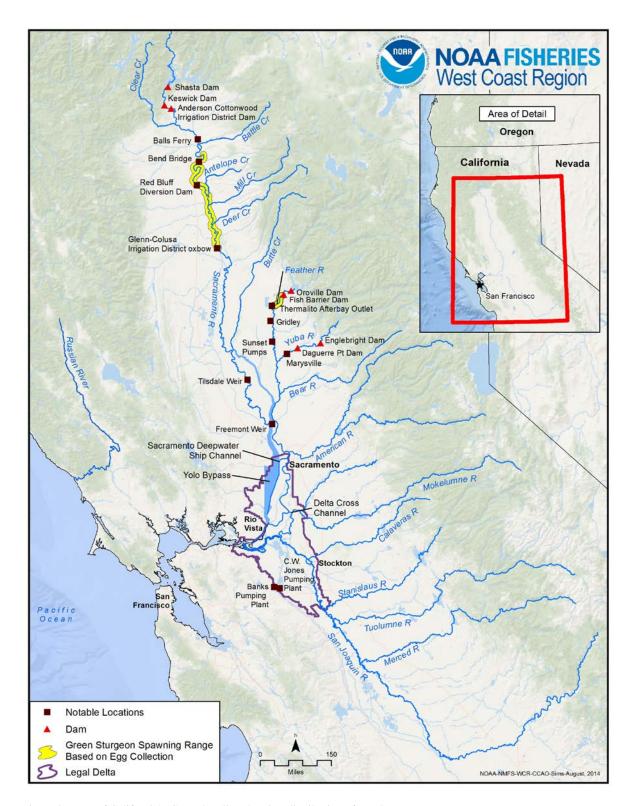


Figure 3. Map of California's Central Valley showing distribution of sDPS green sturgeon.







Figure 4. Migration barriers for the sDPS on the Sacramento mainstem: (a) Shasta Dam, USBR; (b) Keswick Dam, USBR; (c) Anderson-Cottonwood Irrigation flash dam, Bill Paxson.








Figure 5. Migration barriers for the sDPS on the Feather River: (a) Oroville Dam, CDFW; (b) Thermalito Diversion Dam (background) and Fish Barrier Dam (foreground), Thomas O'Keefe; (c) Boulder weir at Sunset Pumps, Alicia Seesholtz.





Figure 6. Migration barriers for the sDPS on the Yuba River: (a) Daguerre Point Dam, Hank Meals (b) Englebright Dam, Hank Meals

320 321 322

Life History/Habitat Requirements

323 324 325

326

327

328

329

330 331

332

333

334

335

336

337

338339

340

341

342

As noted above, green sturgeon use riverine, estuarine, and marine habitats along the west coast of North America, spending substantial portions of their lives in marine waters (Erickson and Hightower 2007; Lindley et al. 2008, 2011). Green sturgeon are long lived (54 years, Nakamoto et al. 1995), late maturing (around 15 years of age, Van Eenennaam et al. 2006) and exhibit spawning site fidelity in natal streams (Poytress et al. 2011). After maturity is reached at approximately 15 years of age and 150 cm total length, the sDPS typically spawn every three to four years (range two to six years) (Brown 2007; Poytress et al. 2012; in NMFS 2015). Adult sDPS enter San Francisco Bay in late winter through early spring and spawn in the Sacramento River primarily from April through early July, with peaks of activity likely influenced by factors including water flow and temperature (Heublein et al. 2009; Poytress et al. 2011, 2015). Late summer or early fall spawning may also occur given presence of sDPS larvae in October 1997, 1999 and 2000 at GCID and the fall of 2016 at RBDD. In the nDPS, temperature seems to be an important cue signaling adults to migrate into river systems (Erickson and Webb 2007). Water flow is an important cue in spawning migration for both nDPS and sDPS green sturgeon, with outmigration related to elevated flows (Benson et al. 2007; Erickson and Webb 2007; Heublein et al. 2009; Poytress et al. 2011, 2012; University of California at Davis, unpublished data). In white sturgeon, spawning has been documented to occur after elevated flows (Schaffter 1997; Jackson et al. 2016), suggesting a connection between flow and spawning.

343344345

346

347

348

349

350

351

Southern DPS spawning primarily occurs in cool sections of the upper mainstem Sacramento River in deep pools containing small to medium sized gravel, cobble, or boulder substrate (Klimley et al. 2015a; Poytress et al. 2015). Post-spawn fish may hold for several months in the Sacramento River and out-migrate in the fall or winter, or move out of the river quickly during the spring and summer months, with the holding behavior most commonly observed (Heublein et al. 2009; CDWR 2013; Mora 2016). Post-spawn outmigration through the San Francisco Bay Delta Estuary is also variable, with individuals migrating to the Pacific Ocean

rather quickly (2-10 days) and others remaining in the estuary for a number of months after leaving upstream holding habitats (Heublein et al. 2009). The early life history of the sDPS has not been fully studied, so data from experiments using the nDPS are used as a proxy for the sDPS life-history and habitat requirements. Three recent documents give full descriptions of these data (NMFS 2015; Moser et al. 2016; Heublein et al. 2017a) and can be referenced for additional information. North American green sturgeon eggs primarily adhere to gravel or cobble substrates, or settle into crevices (Van Eenennaam et al. 2001; Poytress et al. 2011). Lab-based data from the nDPS indicate that eggs hatch after 144-192 hours when incubated at a temperature of 15.7 ± 0.02 °C (Deng et al. 2002). Temperature plays a role in egg development according to laboratory studies and is likely a factor in sDPS recovery. Van Eenennaam et al. (2005) found that the hatching rate for green sturgeon eggs was slightly reduced when incubation temperatures were less than 11°C. They also found that the upper lethal temperature for developing embryos was 22-23°C, with sub-lethal effects occurring at 17.5 to 22.2°C (Van Eenennaam et al. 2005).

Green sturgeon larvae disperse at approximately 12 days post hatch (dph) in the laboratory (Kynard et al. 2005). Larval activity is primarily nocturnal, with peaks in migration between dusk and dawn (Kynard et al. 2005; Poytress et al. 2011). Larvae utilize benthic structure (Van Eenennaam et al. 2001; Deng et al. 2002; Kynard et al. 2005) and seek refuge within crevices, but will forage over hard surfaces (Nguyen and Crocker 2006). Larval abundance and distribution may be influenced by spring and summer outflow and recruitment may be highest in wet years, making water flow an important habitat parameter (reviewed in Heublein et al. 2017a). California Department of Fish and Game (CDFG 1992) and USFWS (1995) found a positive correlation between mean daily freshwater outflow (April to July) and white sturgeon year class strength in the San Francisco Bay Delta Estuary. This is consistent with relationships found for other anadromous fish in the estuary and may be due to the fact that flows transport larvae to areas with greater food availability, disperse larvae over a wider area, or enhance nutrient availability. These studies involved the more abundant white sturgeon, which has life history requirements similar to those of green sturgeon.

Temperature is also a factor in larval and juvenile development and has been the subject of several laboratory studies involving nDPS green sturgeon. Linares-Casenave et al. (2013) found that the survival of green sturgeon larvae to yolk-sac depletion was optimal at 18-20°C, sub-optimal at 22-26°C, and lethal at 28°C in a laboratory setting. Cech et al. (2002) found that optimal temperature for larval growth was 15°C, with temperatures less than 11°C or greater than 19°C reducing growth rates. Werner et al. (2007) also suggested that temperature should remain below 20°C for optimal larval development. Mayfield and Cech (2004) found that age-0 and age-1 sDPS green sturgeon tested under laboratory conditions had optimal bioenergetic performance (i.e., growth, food conversion, swimming ability) between 15-16°C, with an upper limit of 19°C (Mayfield and Cech 2004; Allen et al. 2006).

The juvenile life stage is from completed metamorphosis to first ocean entry. As indicated above, it is unknown how long juveniles remain in upriver rearing habitats after metamorphosis, but they likely spend the first year in freshwater environments. In the laboratory, juvenile nDPS were highly tolerant of changes in salinity during the first 6 months

(Allen et al. 2011) and the ability to transition to seawater occurred at 1.5 years of age (Allen and Cech 2007). Results from Klimley et al. (2015b) suggest that some individuals in the sDPS may enter the ocean and transition to the subadult life stage in their first year, but typical length of fish encountered in the ocean (>600-mm TL) suggests ocean entry occurs at a later age.

The subadult life stage begins at the first entry to the Pacific Ocean and extends until maturity is reached. When not in rivers for spawning, adults and subadults migrate seasonally along the coast and congregate at specific sites in nearshore marine waters as described in the Distribution section above. Tagging studies indicate that green sturgeon typically occupy depths of 20-70 m in marine environments (Erickson and Hightower 2007; Huff et al. 2011) making rapid vertical ascents, often at night (Erickson and Hightower 2007). Temperatures occupied in the marine environment range from 7.3-16°C, with a range of mean temperatures from 10.5-12.5 °C (Erickson and Hightower 2007; Huff et al. 2011). In the estuarine environment, green sturgeon are exposed to varying water temperatures, salinities, and dissolved oxygen (DO) concentrations. For example, green sturgeon in coastal estuaries have been detected in water temperatures ranging from 11.9-21.9°C, salinities from 8.8-32.1 parts per thousand, and DO from 6.54 to 8.98 milligrams of oxygen per liter (Kelly et al. 2007; Moser and Lindley 2007).

Green sturgeon are opportunistic feeders that consume a variety of prey items. The diet of larval green sturgeon is unknown, but may be similar to that of larval white sturgeon, which includes macrobenthic invertebrates such as insect larvae, oligochaetes, and decapods (NMFS 2009a). In the San Francisco Bay Delta Estuary, juvenile green sturgeon feed on shrimp, amphipods, isopods, clams, annelid worms, and an assortment of crabs and fish (Ganssle 1966; Radtke 1966). Post-spawn adult green sturgeon in freshwater likely feed on benthic prey species (e.g., lamprey ammocoetes, crayfish). In coastal bays and estuaries, adult and subadult green sturgeon feed on shrimp, clams, crabs, and benthic fish (Moyle et al. 1995; Dumbauld et al. 2008). Nearshore marine prey resources likely include species similar to those of coastal bays and estuaries. Recent stomach content data from subadult green sturgeon captured in the California halibut trawl fishery indicate a diet consisting mostly of right-eyed flatfish (likely English sole *Parophrys vetulus*), followed by shrimp (Palanidae), bivalves (likely Macoma spp.), and crab (Cancer spp.) (R. Bellmer, CDFW, unpublished).

Reasons for Listing

The habitat for the sDPS in California's Central Valley has been modified since the mid-19th century (Lockington 1879). Degradation of sDPS habitat has occurred due to hydraulic gold mining (1860s to early 1900s) and associated continued mercury contamination of sediments as well as alteration of wetland habitats to create farmland (1850's to 1930's). Since the 1950's, construction of water pumping plants, dams and water diversions (Figure 7) has altered the hydrograph and habitats of the Sacramento River watershed and created barriers to migration. More recently, urbanization has resulted in increasing demands for water as well as the alteration of large areas of aquatic and riparian habitat.

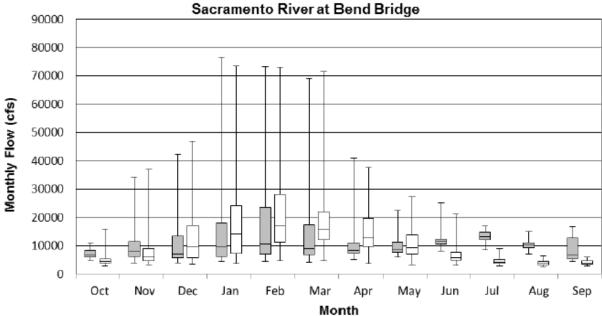


Figure 7. Map of water storage and delivery facilities as well as major rivers and cities in the state of California. Source: Wikipedia

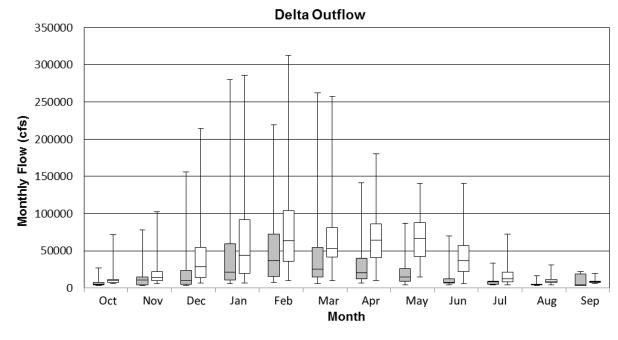
California State Water Project (SWP) infrastructure
Central Valley Project (CVP) infrastructure
SWP-CVP shared infrastructure
Other federally owned/operated infrastructure
State and private infrastructure

Bold letters and colored squares denote reservoirs. Bold italic letters and colored (except light blue) lines denote canals/aqueducts. Light blue lines denote rivers Large squares indicate reservoirs of over 2 million acre feet capacity. Medium squares indicate reservoirs of 1–2 million acre feet. Small squares indicate reservoirs of 250,000–1 million acre feet. Smaller squares indicate reservoirs of less than 250,000 acre feet.

487 (a)



488 489 (b)



494

495

Figure 8. Adapted from Figure 2.2-2 (a) and 2.4-6 (b) in Sacramento Water Resources Control Board (2016). 9a Boxplot summarizes monthly current hydrologic conditions (gray box) and unimpaired flow (white box) at Bend Bridge on the Sacramento River (a) and (b) for simulated delta net outflow. Plot shows maximum and minimum flows (top and bottom whiskers), upper quartile (top of box), median (line within box) and lower quartile (bottom of box) of the flow data.

- 497 A recent analysis indicates that current seasonal and overall flow patterns in the Sacramento
- 498 River substantially differ from unimpaired flows (State Water Resources Control Board 2016).
- 499 Peak fall and winter flows are reduced in both wet and critically dry water year types at Bend
- Bridge, with the recession limb of the spring snowmelt truncated or absent, and base flows in
- summer augmented (Figure 8a). Water flow into the Delta has also been significantly altered,
- with peaks in flow in winter and spring greatly reduced by upstream storage and replaced by
- increased summer and early fall flows. Water reaching the Delta is also pumped out for
- various uses, impacting available water, habitat and salinity. Delta outflows have been
- 505 various uses, impacting available water, natitat and samity. Deta outriows have been
- significantly reduced overall as a result (Figure 9b). These changes could negatively impact
- 506 the sDPS through changes to spawning and rearing habitats and migration cues.

509

510

511512

The sDPS of green sturgeon was listed as threatened because of the following factors (71 FR 17757, April 7, 2006): (1) the Sacramento River contains the only known sDPS spawning population; (2) there has been a substantial loss of spawning habitat in the upper Sacramento and Feather Rivers; (3) the Sacramento River and Delta System face mounting threats to habitat quality and quantity; and (4) fishery-independent data indicated a decrease in observed numbers of juvenile green sturgeon collected.

513514515

516517

518

While some threats have been addressed (see NMFS 2015 for full description), many remain and are discussed below. The listing Biological Review Team (BRT) considered additional threats (e.g., entrainment, contaminants, fisheries bycatch, poaching, marine and estuarine energy projects, and non-native species); however, due to a high level of uncertainty, they were characterized as "potential" risk factors for which future research was recommended.

519520521

Critical Habitat

522523

- On October 9, 2009, NMFS published a final rule designating critical habitat for sDPS green
- sturgeon (74 FR 52300, October 9, 2009) pursuant to 50 CFR 424.12(b). The designation took effect on November 9, 2009 (Figure 9). In freshwater, designated critical habitat includes: 1)
- 526 the Sacramento River from the Sacramento I-Street bridge to Keswick Dam, including the
- 527 Sutter and Yolo bypasses; 2) the Feather River from its confluence with the Sacramento River
- 528 upstream to Fish Barrier Dam; 3) the Yuba River from its confluence with the Feather River
- 529 upstream to Daguerre Point Dam; 4) the American River from its confluence with the
- Sacramento River upstream to the Highway 160 bridge; and 5) the Sacramento-San Joaquin
- Delta (as defined by California Water Code section 12220). In coastal bays and estuaries,
- designated critical habitat includes: 1) San Francisco, San Pablo, Suisun, and Humboldt bays in
- California; 2) Coos, Winchester, Yaquina, and Nehalem bays in Oregon; 3) Willapa Bay and
- Grays Harbor in Washington; and 4) the lower Columbia River estuary from the mouth to rkm
- 74. In coastal marine waters, designated critical habitat includes nearshore waters within the
- 60-fathom isobath from, and including, Monterey Bay north to the U.S./Canada border
- 537 (including the Strait of Juan de Fuca).

- The designation of critical habitat for species uses the term primary constituent elements
- 540 (PCEs) or essential features. These PCEs are discussed in the sDPS critical habitat designation
- 541 (74 FR 52300, October 9, 2009). It is noted that revisions to the critical habitat regulation (81



Figure 9. Map of critical habitat for the sDPS. Refer to text for more specific location information.

FR 7414, February 11, 2016) removed the phrase "primary constituent elements" to alleviate the tension caused by trying to understand the relationship between it and the statutory definition of critical habitat that includes "physical or biological features." However, the 2016 revisions to the critical habitat regulations grandfathered in existing critical habitat designations, including the sDPS green sturgeon, which describes primary constituent elements. This shift in terminology does not change the approach used in conducting the analysis.

The essential features of the sDPS critical habitat are as follows:

Freshwater riverine systems:

- a) Food resources. Abundant prey items for larval, juvenile, subadult, and adult life stages.
- b) Substrate type or size (i.e., structural features of substrates). Substrates suitable for egg deposition and development (e.g., bedrock sills and shelves, cobble and gravel, or hard clean sand, with interstices or irregular surfaces to "collect" eggs and provide protection from predators, and free of excessive silt and debris that could smother eggs during incubation), larval development (e.g., substrates with interstices or voids providing refuge from predators and from high flow conditions), and feeding of juveniles, subadults, and adults (e.g., sand/mud substrates).
- c) Water flow. A flow regime (i.e., the magnitude, frequency, duration, seasonality, and rate-of-change of fresh water discharge over time) necessary for normal behavior, growth, and survival of all life stages.
- d) Water quality. Water quality, including temperature, salinity, oxygen content, and other chemical characteristics, necessary for normal behavior, growth, and viability of all life stages.
- e) Migratory corridor. A migratory pathway necessary for the safe and timely passage of all life stages within riverine habitats and between riverine and estuarine habitats (e.g., an unobstructed river or dammed river that still allows for safe and timely passage).
- f) Depth. Deep (≥5 m) holding pools for both upstream and downstream holding of adult or subadult fish, with adequate water quality and flow to maintain the physiological needs of the holding adult or subadult fish.
- g) Sediment quality. Sediment quality (i.e., chemical characteristics) necessary for normal behavior, growth, and viability of all life stages.

For estuarine habitats:

- a) Food resources. Abundant prey items within estuarine habitats and substrates for juvenile, subadult, and adult life stages.
- b) Water flow. Within bays and estuaries adjacent to the Sacramento River (i.e., the Sacramento-San Joaquin Delta and the Suisun, San Pablo, and San Francisco bays), sufficient flow into the bay and estuary to allow adults to successfully orient to the incoming flow and migrate upstream to spawning grounds.
- c) Water quality. Water quality, including temperature, salinity, oxygen content, and other chemical characteristics, necessary for normal behavior, growth, and viability of all life stages.

- d) Migratory corridor. A migratory pathway necessary for the safe and timely passage of all life stages within estuarine habitats and between estuarine and riverine or marine habitats.
 - e) Depth. A diversity of depths necessary for shelter, foraging, and migration of juvenile, subadult, and adult life stages.
 - f) Sediment quality. Sediment quality (i.e., chemical characteristics) necessary for normal behavior, growth, and viability of all life stages.

For nearshore coastal marine areas:

- a) Migratory corridor. A migratory pathway necessary for the safe and timely passage of all life stages within marine and between estuarine and marine habitats.
- b) Water quality. Nearshore marine waters with adequate DO levels and low enough levels of contaminants (e.g., pesticides, organochlorines, elevated levels of heavy metals) to allow normal behavior, growth, and viability of subadult and adult green sturgeon.
- c) Food resources. Abundant prey items for subadults and adults, which may include benthic invertebrate fishes.

Threats Assessment

In 2010, the sDPS green sturgeon Recovery Team conducted a threats assessment to reevaluate the threats affecting green sturgeon to provide the basis for a recovery plan. Appendix A describes the methodology used to conduct the threats assessment for each habitat unit and the definitions for each specific threat for each threat category for each habitat. In 2015, the Recovery Team reconvened to discuss the recovery plan draft and concluded that the threats assessment was still current.

The Recovery Team ranked threats across the following geographic areas and life stages: 1) Sacramento River Basin (SRB; Sacramento River and its tributaries) – adults, eggs, larvae, juveniles; 2) San Francisco Bay Delta Estuary (SFBDE; tidal waters inland of the Golden Gate Bridge and the legal boundaries of the Delta as defined in California Water Code Section 12220) – adults, subadults, juveniles; 3) Coastal Bays and Estuaries (CBE; the bays and estuaries along the west coast (mainly from Grays Harbor south to Monterey Bay, but excluding SFBDE) - adults, subadults; and 4) Nearshore Marine (NM; nearshore waters (shore to a depth of approximately 110 m from Alaska to mid Baja California, Mexico)) - adults, subadults. Life stages are defined as: 1) eggs from release to hatching, 2) larvae hatched from eggs until complete metamorphosis (1 to 6 centimeters [cm] total length [TL]), 3) juveniles from complete metamorphosis until their first entry to the ocean (6 to 65 cm TL), 4) sub-adults from first ocean entry to first spawning (65 to 150 cm TL), and 5) adults that are sexually mature and fish greater than 150 cm.

Current and future threats were considered following guidelines developed under Conservation Measures Partnership and Benetech's Miradi program (https://miradi.org/). Threats were classified as "Very High, High, Medium, Low, or Not Applicable" and based on the "scope, severity, and permanence" of the threat (see Appendix A for more detail). Although data sufficiency was not used to derive a final ranking for each threat, it was considered in reference

to each threat and is detailed in Table 1. It should be noted that threats were ranked within habitat units only, and sometimes relative to other threats within the same habitat unit, in terms of their severity. Thus, threat rankings within each habitat unit are relative to that habitat unit only rather than in comparison across habitat units. When preparing to allocate limited resources to recovery, stakeholders should recognize that additional work would be required to compare threats across habitat units. A Very High or High score for scope/severity or for permanence also had a large influence on the overall rating. Many threats in the CBE and NM were influenced by these factors, particularly because permanence was ranked highly, even though data sufficiency was ranked low. These factors were considered when deciding whether a threat should be addressed through a research priority or recovery action. In some cases, insufficient information about a Very High or High ranking threat prevented the development of a recovery action, so a research priority was developed instead. This additional research could improve our understanding of a threat, refine threat ranking, and lead to the development of a research action.

The conclusion reached by the Recovery Team following their threats assessment was that the primary threats identified at the time of listing were still present, although no new evidence suggested a decline in abundance. Most of the assessed threats were given a Low or Medium ranking, with 24 of the 87 threats ranked High or Very High for any habitat unit or life stage within a unit (Table 1). However, for many of the threats ranked High or Very High, the level of data sufficiency regarding the threat and its effects on the species was low (Table 1). In other words, the Recovery Team felt that these threats could have substantial impacts on the species, but also expressed a high degree of uncertainty regarding these threats, either due to a lack of understanding about the species or the threat itself. For some of these threats, research priorities rather than recovery actions were developed for many threats. The only threat ranked as High or Very High that also had a high degree of data sufficiency was that of impoundments causing a barrier to migration in the SRB.

Recovery actions (Chapter III, IV) are provided for most threats ranked Very High or High as well as some that were ranked Medium or Low, because new information indicates that the threat may substantially affect the sDPS. For example, following the threats assessment, new information became available regarding entrainment risk to green sturgeon (Mussen et al. 2014). The Recovery Team's threats assessment does not reflect this new study, but the plan's recovery actions include a measure to address this threat. As stated above, some threats ranked as Very High or High were not assigned a recovery action, due to low data sufficiency and/or limited current understanding of the threat, the impact of scope, permanence, or geographic area on the overall ranking, or some combination of these factors.

Threats to sDPS green sturgeon (organized by the five ESA listing factors)

The narrative below provides a description of the threats identified by the Recovery Team based on the five listing factors described in ESA section 4(a)(1) that need to be addressed in order to promote recovery of the sDPS.

Table 1. Results of the Recovery Team assessment in ranking threats across habitat types with associated data sufficiency. See main text and Appendix A for more details. Note: Listing Factor D "Inadequacy of existing regulatory mechanisms" was addressed for each specific threat under listing factors A through C and E. Blank categories (grey cells) indicate specific threats that were not selected for rating (described in greater detail in Appendix A). Specific threats ranked Very High and High are highlighted in red and yellow, respectively.

	Threat		Sacramento River Basin							
Listing Factor	Category	Specific Threat	Eggs	Data Sufficiency	Larvae/ Juveniles	Data Sufficiency	Adults	Data Sufficiency		
A. Habitat Destruction,	Altered Water	Channel control structures	Medium	Low	Medium	Low	Low	Medium		
Modification, or Curtailment	Flow	Impoundments	Medium	Low	Low	Low	Medium	Medium		
		Upstream Diversions	Low	Low	Low	Low	Low	Low		
		Local Diversions	Medium	Low	Medium	Low	Medium	Low		
		Bypasses			Low	Low	Medium	Low		
	Altered Prey	Non-native species			High	Low	Medium	Low		
	Base	Global climate change			High	Low	Medium	Low		
		Non-point source contaminants			Medium	Low	Medium	Low		
		Point source contaminants			Medium	Low	Low	Low		
		Harvest of prey species					Low	Low		
		Dredging and disposal or dredged materials			Low	Low	Low	Low		
	Altered Water	Global climate change	Medium	Low	High	Low	High	Low		
	Temperature	Impoundments	High	Medium	High	Medium	Medium	Medium		
		Sacramento River temperature management	Medium	Medium	Medium	Medium	Medium	Medium		
		Local diversions	Medium	Medium	Medium	Medium	Medium	Medium		
		Point source thermal effluent	Medium	Low	Medium	Low	Low	Low		
		Bypasses			Medium	Low	Medium	Low		
		Non-point source thermal effluent	Low	Low	Medium	Low	Low	Low		
	Contaminants	Non-point source contaminants	High	Medium	High	Medium	High	Medium		
		Point source contaminants	High	Medium	High	Medium	High	Medium		
		Dredging and disposal of dredged material	Low	Low	Low	Low	Low	Low		
		In-water construction	Low	Low	Low	Low	Low	Low		
		Impoundments	Medium	Low	Medium	Low	Medium	Medium		
		Non-point source sediment	Medium	Low	Medium	Low	Medium	Low		
		Channel control structures	Medium	Medium	Medium	Medium	Medium	Medium		
		Shoreline development	Medium	Low	Medium	Medium	Medium	Medium		
	Altered	Local diversions	Low	Medium	Low	Low	Medium	Low		
	Sediment	Point source sediment	Low	Low	Low	Low	Medium	Low		
		Dredging and disposal of dredged material	Low	Low	Low	Low	Low	Low		
		Augmentation	Low	Low	Low	Low	Low	Low		
		In-water construction	Low	Low	Low	Low	Low	Low		
		Sand/gravel mining	Low	Low	Low	Low	Low	Low		

			Sacramento River Basin							
	Threat Category	Specific Threat	Eggs	Data Sufficiency	Larvae/ Juveniles	Data Sufficiency	Adults	Data Sufficiency		
	Barriers to	Impoundments			Low	Medium	High	High		
	Migration	Anthropogenic underwater sound			Low	Low	Low	Low		
		Bypasses			Low	Low	Medium	Medium		
		In-water structures			Low	Low	Low	Medium		
		Anthropogenic light			Low	Low	Low	Low		
		Local diversions			Low	Medium	Low	Medium		
I		Non-point source sediment	Medium	Low	Medium	Low	High	Low		
		Impoundments	Medium	Low	Medium	Low	Medium	Medium		
	Water Depth	Mitigation and restoration	Medium	Low	Medium	Low	Medium	Low		
	Modification	Dredging and disposal of dredged material	Low	Low	Low	Low	Low	Low		
		In-water construction	Low	Low	Low	Low	Low	Low		
		Point source sediment	Low	Low	Low	Low	Low	Low		
	Loss of Wetland	Shoreline development	Medium	Low	Medium	Low	Medium	Low		
	Function	In-water construction	Low	Low	Low	Low	Low	Low		
B. Overutilization for	Take	Poaching	Medium	Low	Low	Low	Medium	Medium		
Recreational, Commercial,		Fisheries			Low	Low	Low	Medium		
Scientific, or		Derelict fishing gear	Low	Low	Low	Low	Low	Low		
Educational Purposes		Scientific research activities	Low	High	Low	High	Low	High		
	Reduced Genetic Diversity	Artificial propagation of green sturgeon			Low	Low	Low	Low		
		Water quality	Medium	Low	Medium	Low	Medium	Low		
	Disease	Native and non-native species	Low	Low	Low	Low	Low	Low		
C. Disease and		Hatcheries	Low	Low	Low	Low	Low	Low		
Predation		Native species	High	Medium	Medium	Medium				
	Predation	Marine mammals			Low	Low	Low	Low		
		Non-native species	High	Medium	Medium	Low				
	Competition for Habitat	Native and non-native species			High	Low	Medium	Low		
E. Other Natural or		Electromagnetic field			Low	Low	Low	Low		
Man-made Factors	Take	Anthropogenic underwater sound	Low	Low	Low	Low	Low	Low		
	I and	Entrainment at water diversion intakes	Low	Low	Medium	Medium	Low	Low		
		Vessel propeller strikes			Low	Low	Low	Low		

Listing Factor	Threat	Specific Threat		San Francisco B	ay Delta Estua	<u> </u>	Estu	Bays and aries	Nearshore Marine	
	Category		Juveniles	Data Sufficiency	Adults/ Subadults	Data Sufficiency	Adults/ Subadults	Data Sufficiency	Adults/ Subadults	Data Sufficiency
A. Habitat	Altered Water	Channel control structures	Very High	Low	Very High	Low				
Destruction,	Flow	Impoundments	Very High	Low	High	Medium	High	Medium		
Modification, or Curtailment		Upstream Diversions	High	Low	Medium	Low	Medium	Medium		
Curtamment		Local Diversions	Low	Medium	Low	Medium				
	Altered Prey	Non-native species	Medium	Low	Medium	Low	Very High	Low	Very High	Low
	Base	Global climate change	High	Low	High	Low	High	Low	High	Low
		Non-point source contaminants	High	Medium	Medium	Low	Medium	Low	Low	Low
		Point source contaminants	Low	Medium	Low	Medium	Medium	Low	Low	Low
		Harvest of prey species	Low	Low	Low	Low	Low	Low	Medium	Low
		Bottom trawling							Medium	Low
		Dredging and disposal or dredged materials	Low	Low	Low	Low	Low	Low	Low	Medium
		Sand mining	Low	Low	Low	Low				
		In-water structures					Low	Low	Low	Low
		Electromagnetic field							Low	Low
	Altered Water	Global climate change					Very High	Low	High	Low
	Temperature	Impoundments					High	Medium	Low	Medium
		Point source thermal effluent					Low	Low	Low	Medium
		Upstream diversions					Medium	Medium	Low	Medium
		Non-point source contaminants	High	Medium	Medium	Medium	Medium	Medium	Low	Low
		Point source contaminants	Low	Low	Low	Low	Medium	Low	Low	Low
	Ct:t-	Oil and chemical spills	Low	Low	Low	Low	High	Low	Medium	Medium
	Contaminants	Dredging and disposal of dredged material	Low	Medium	Low	Medium	Low	Medium	Low	Medium
		In-water construction	Low	Low	Low	Low	Low	Low	Low	Medium
		Aquaculture					Low	Low	Low	Low
l t		Impoundments					High	Low	Medium	Low
		Non-point source sediment					Medium	Low	Low	Low
	Altonod	Channel control structures					Medium	Low		
	Altered Sediment	Shoreline development					Medium	Low		
	Soument	Upstream diversions					Medium	Low		
		Dredging and disposal of dredged material					Low	Medium	Low	Medium

Listing Factor	Threat Category	Specific Threat	San Francisco Bay Delta Estuary				Coastal Bays and Estuaries		Nearshore Marine	
			Juveniles	Data Sufficiency	Adults/ Subadults	Data Sufficiency	Adults/ Subadults	Data Sufficiency	Adults/ Subadults	Data Sufficiency
		Augmentation					Low	Low		
	Altered	In-water construction					Low	Low		
	Sediment	Beach renourishment					Low	Low		
		Sand/gravel mining					Low	Medium		
		Water quality	Low	Low	Low	Low	High	Low	Medium	Low
	Barriers to	Anthropogenic underwater sound	Medium	Low	Medium	Low	Medium	Low	Medium	Low
	Migration	Electromagnetic field	Medium	Low	Medium	Low	Medium	Low	Medium	Low
		In-water structures	Low	Low	Low	Low				
		Anthropogenic light					Low	Medium	Low	Low
		Non-point source sediment					Medium	Medium	Low	Medium
		Impoundments					Medium	Medium		
	W-4 D4h	Mitigation and restoration					Low	Medium		
A. Habitat Destruction,	Water Depth Modification	Dredging and disposal of dredged material	Low	Low	Low	Low	Low	Medium	Low	Medium
Modification, or		In-water construction					Low	Medium		
Curtailment		Sand/gravel mining			Low	Low	Low	Medium		
	Loss of Wetland Function	Non-native species	Medium	Low	Low	Low	High	Low		
		Shoreline development	Medium	Low	Medium	Low	Medium	Low		
		In-water construction	Low	Low	Low	Low	Low	Low		
		Dredging and disposal of dredged material	Low	Low	Low	Low	Low	Low		
		Beach renourishment					Low	Low		
		Impoundments					High	Low	Medium	Low
		Shoreline development					Medium	Low		
	Altered	Dredging and disposal of dredged material					Low	Low	Low	Low
	Turbidity	Non-point source turbidity					Low	Low	Low	Low
		Beach renourishment					Low	Low		
		Point source turbidity					Low	Low		
B. Overutilization		Poaching	Low	Low	Medium	Low	Low	Medium	Low	Low
for Recreational,		Fisheries	Low	Medium	Low	High	Medium	Medium	Medium	Medium
Commercial, Scientific, or	Take	Derelict fishing gear					Medium	Low	Low	Low
Educational Purposes		Scientific research activities	Low	High	Low	High	Low	High	Low	Medium

Listing Factor	Threat Category	Specific Threat	San Francisco Bay Delta Estuary				Coastal Bays and Estuaries		Nearshore Marine	
			Juveniles	Data Sufficiency	Adults/ Subadults	Data Sufficiency	Adults/ Subadults	Data Sufficiency	Adults/ Subadults	Data Sufficiency
		Water quality	Low	Low	Low	Low	Medium	Low	High	Low
	Disease	Native and non-native species	Low	Low	Low	Low	Medium	Low	High	Low
C. Disease and		Hatcheries	Low	Low	Low	Low	Medium	Low	Medium	Low
Predation	Predation	Native species	High	Low	Medium	Low	High	Low	Low	Low
		Marine mammals	Medium	Low	High	Low	High	Low	Low	Low
		Non-native species	High	Low						
E. Other Natural or Man-made Factors	Competition for Habitat	Native and non-native species	Medium	Low			High	Low	High	Low
		Electromagnetic field	Low	Low	Low	Low	Medium	Low	High	Low
	Take	Anthropogenic underwater sound	Low	Low	Low	Low	Medium	Low	Medium	Low
		Entrainment at water diversion intakes	Low	High	Low	High	Low	Low		
		Entrainment from hydrokinetic projects	Low	Low	Low	Low	Low	Low	Medium	Low
		Vessel propeller strikes	Low	Low	Low	Low	Low	Low	Low	Low
		Entrainment from dredging	Low	Low	Low	Low	Low	Low	Low	Low
		Water quality	Low	Low	Low	Low				

Listing Factor A - Destruction, Modification, or Curtailment of Habitat or Range

The majority of the threats examined by the Recovery Team and all of the threats ranked as Very High were in this Listing Factor category. Major threats ranked as High or Very High include altered water flow, prey base, water temperatures, water quality (including turbidity) and depth, and sediments. As in the original listing, barriers to migration were also recognized as a considerable threat. Additional threats included contaminants and loss of wetland function.

Altered Water Flow

Within the SFBDE, channel control structures, impoundments and upstream diversions were recognized as specific threats that have altered and impacted juvenile and subadult/adult sDPS green sturgeon. The SFBDE environment has been highly impacted by structures built to divert water and by upstream impoundments, which have changed flow patterns, channel morphology, and water depth/presence and salinity in certain areas. Localized flow patterns can impact habitat quality for the sDPS and flow may impact migration and movement. Data sufficiency was low in terms of the impact of altered water flow in the SFBDE.

Altered water flow was ranked as a Medium to Low threat within the SRB. A discussion of the impact of altered flow as a barrier to migration can be found in the corresponding section below. As indicated in sections above, flow may be a migration cue for green sturgeon, so altered flows could impact in or out migration. Flows could also impact the number of deep pools in the river as well as those with specific characteristics (possibly including flow) that are necessary for spawning. Flow is also likely important for egg development and larval dispersal, but specific, appropriate flow rates are not determined. Reduced spring flows could negatively impact recruitment, given the likely relationship between high spring flows and high sDPS green sturgeon recruitment seen in 2006 (Heublein et al. 2017a). Successful spawning in the Feather River has also been linked to high spring flows (2011 and 2017; Heublein et al. 2017a). Under existing regulated conditions on the Feather River, the high spring flows that appear to be necessary for green sturgeon spawning are extremely rare. In light of this new information, altered water flow may be greater than a Medium to Low threat to recovery in the SRB.

Within the CBE, altered flow due to impoundments was ranked High, with medium data sufficiency. Relatively large numbers of Southern DPS green sturgeon seasonally utilize the following bays and estuaries: 1) Humboldt Bay in California; 2) Coos, Winchester, Yaquina, and Nehalem bays in Oregon; 3) Willapa Bay and Grays Harbor in Washington; and 4) the lower Columbia River estuary from the mouth to river kilometer 74 (the SFBDE is discussed separately). Of the CBEs listed, the Columbia River estuary has the most significant alterations to unimpaired flow related to impoundments. In this case, water management operations hold back water during spring and early summer compared to pre-development condition, thereby reducing flows in the estuary. This can affect salinity intrusion and other water parameters such as DO concentrations along the bottom. Southern DPS subadults and adults would likely be able to find areas of suitable water quality but foraging habitat may be affected by factors associated with altered flow. Additional studies are needed to understand the relationship between flow and foraging habitat in the CBE as well as how flows may be impacted by climate change (e.g., in the Nehalem, Umpqua and other important estuaries).

Altered Prey Base

Within this category, non-native species, climate change, and contaminants are all specific threats ranked as highly impacting the sDPS prey base. Data sufficiency for almost all of the areas and life-stages identified was considered low.

In the SRB, an altered prey base was considered a High threat to larvae/juvenile sDPS due to non-native species and global climate change. The establishment of non-native species of plants and invertebrates (e.g., mussels, clams) has the potential to alter food resources for the sDPS and the effects could be exacerbated by climate change. Projected 33% salinity increases in the SRB in the 21st century due to climate change may result in declining habitat quality and food web productivity (CH2M HILL 2014).

In the SFBDE, an altered prey base due to global climate change was considered a High threat to juvenile and adult life-stages, while the impact of non-point source contaminants through run-off and agricultural practices on the prey base were considered a High threat to juveniles. Laboratory experiments confirm the potential negative impacts on green sturgeon of predicted salinity and prey base changes due to climate change in the San Francisco Bay Delta (Sardella and Kultz 2014; Haller et al. 2015; Vaz et al. 2015). Research conducted on white and green sturgeon has shown that many of the non-native food resources including the non-native overbite clam, *Corbula amurensis*, are either non-digestible (Kogut 2008) or, if digested, may expose green sturgeon to selenium (CDFG 2002; Linville et al. 2002). Bioaccumulation and exposure to selenium may have negative effects on green sturgeon and has been shown to cause viability and reproductive issues in other species (see Contaminant section below).

Within the CBE and the NM, an altered prey base due to non-native species and climate change was recognized as a Very High and High threat, respectively. Data sufficiency was considered low. As mentioned above, the sDPS utilizes CBE along the west coast for feeding. Some of these estuaries, such as Willapa Bay, have been impacted by non-native and invasive species including Spartina alterniflora and Zostera japonica, which can alter prey resources for the sDPS (Grosholz et al. 2009; Patten 2014; Moser et al. 2017). An invasive isopod affecting blue mud shrimp (*U. pugettensis*) in estuaries (Chapman et al. 2012) and the invasive European green crab, Carcinus maenas, that preys on burrowing shrimp and displaces habitat, could also impact sDPS prey resources (Jamieson 1998; NMFS 2014). In the Umpqua River estuary, non-native warmwater species like smallmouth bass could potentially impact food availability, particularly in the upper estuary (ODFW 2017). In both the CBE and NM, global climate change may have an adverse effect on benthic prey either directly or indirectly. Climatic shifts/ocean acidification could also impact invasive species abundance. The Recovery Team confirmed that studies are needed to understand the impacts of non-native species and climate change on the sDPS prey base in the CBE and NM environments. In the NM, particularly, little is known about the prey base of the sDPS. Contaminants could also impact the prey base in the CBE (ranked Medium), as discussed in the Contaminants section.

Altered Water Temperature

778779780

781

782

783

The threat posed by altered water temperatures due to impoundments was ranked High in the SRB for eggs and juveniles, with medium data sufficiency. Impoundments alter natural flow regimes, which in turn affect the water temperature of the river downstream of the impoundment. If water released from the impoundments results in water temperatures that are not within the optimal thermal window for development, survival and growth will be limited.

784 785 786

787

788

789

790

In the Feather River, spawning has only been documented at the Thermalito Afterbay Outlet (Figure 3). Late spring and summer water temperature in the lower Feather River can exceed suitable ranges for normal egg and larval development (NMFS 2016a). Green sturgeon spawned in 2011 and 2017 in the Feather River at the Thermalito Afterbay Outlet and Fish Barrier Dam, respectively. Water temperature was substantially cooler than average in both years, likely due to the above average flow that occurred in spring.

791 792 793

794

795

796

797

798

799

800

801

802

803

804

805

806

807

808

809

810

811

812

Sacramento River temperature management was rated as a Medium threat to all life stages by the Recovery Team. The California State Water Resource Control Board Water Rights Orders 90-05 and 91-01 and the Reasonable and Prudent Alternative (RPA) issued for the long-term operations of the Central Valley Project and State Water Project (NMFS 2009a, 2011) requires maintenance of 13.3°C water temperature at a compliance point ranging from RBDD to above the confluence of the Sacramento River and Clear Creek. The CALFED Science Review Panel (2009) felt temperatures associated with this compliance point might reduce the growth rate of larvae and post-larvae relative to warmer temperatures (CALFED Science Review Panel 2009). Under laboratory conditions, Mayfield and Cech (2004) reported optimal bio-energetic performance of age 0 and age 1 nDPS green sturgeon at 15 to 19°C. Summer water temperatures in the upper Sacramento River have typically been below this range, within lab-based optima for egg development but below lab-based optima for larval and juvenile growth (Van Eenennaam et al. 2005; Mayfield and Cech 2004; Allen et al. 2006). Notably, temperatures throughout the upper Sacramento River were in excess of 13.3 °C during periods of 2014 and 2015 due to the historic drought but the effect of this on green sturgeon production remains unclear. Although the first successful season of directed juvenile green sturgeon sampling near RBDD occurred during elevated temperatures in 2015, years with more typical precipitation levels and water temperatures (2011 and 2016) had the highest larval green sturgeon catch on record (USFWS unpublished data). ACID Dam currently serves as a migration barrier, but water temperature above ACID Dam could be an issue should passage be created, because cold-water releases from Keswick Dam may deter sDPS spawning between Keswick and ACID dams.

813814815

816

817

Temperatures in the Yuba River may be detrimental for the sDPS. Summer water temperatures in accessible portions of the Yuba River (downstream from Daguerre Point Dam) may exceed 18°C, potentially impacting sDPS spawning and normal egg development (Lower Yuba River Accord River Management Team Planning Group [LYRARMTPG] 2010).

818 819 820

821

822

823

The threat posed by altered water temperatures due to impoundments was ranked High in the CBE, with medium data sufficiency. Impoundment outflow temperature can be one of multiple factors influencing water temperatures in the CBE. The Recovery Team indicated that the threat was high because of its potential effect of altered water temperatures on food resources and

sDPS green sturgeon growth in the CBE. Additional studies are needed to understand the relationship between water temperature and foraging habitat in the CBE.

The threat posed by altered water temperatures due to climate change was ranked as High or Very High in the SRB (all life-stages except eggs), CBE and NM, with low data sufficiency. Future changes in weather patterns, ocean currents, and marine and freshwater temperatures are potential sources of uncertainty for green sturgeon throughout the west coast of North America. In the SRB, climate change models predict increased air temperatures in the Central Valley and surrounding mountains (Ficklin et al. 2012), altered precipitation patterns with a higher frequency of dry years, reduced spring snowpack, and reduced spring flows (Knowles and Cayan 2002; CH2M HILL 2014). Water temperatures in the SRB could also increase (CH2M HILL 2014). A warming climate with continued changes in precipitation patterns may influence reservoir operations and thus influence water temperature and flow that sDPS experience in the Sacramento, Feather, and Yuba rivers.

In the CBE, similar climate-change induced habitat quality impacts in estuaries in Washington and Oregon could affect the health of sub-adult and adult sDPS. Sea level rise is predicted to cause losses of tidal habitats in Willapa Bay and Grays Harbor (Washington State Department of Ecology 2012). Green sturgeon occupy the CBE in summer months such that elevated water temperatures and associated changes in water quality in CBEs may affect behavior (e.g., occupancy length), bioenergetic performance, and growth (Moser and Lindley 2007; Washington State Department of Ecology 2012; Borin et al. unpublished). In the Umpqua estuary, increased temperatures have occurred due to factors including below average snow packs, early cessation of rains, and early and prolonged above average air temperatures. Subadult and adult sDPS can, however, occupy habitats with a wide range of temperature, salinity, and DO levels (Kelly et al. 2007; Moser and Lindley 2007), so predicting the impact of climate change in these environments is difficult. In the NM and CBE, changing ocean conditions such as rising temperatures, ocean acidification, and changes of migrations of prey species could impact the sDPS. Overall, our knowledge of the environmental impact of climate change is increasing, but the direction of the impact on the sDPS is unknown at this point in time. Monitoring potential impacts into the future is important.

Contaminants

Non-point and point source contaminants were seen as a High threat to all life-stages within the SRB, with low to medium data sufficiency. Exposure to contaminants within the SRB stems from agriculture runoff, urban development, discharge from various industries and user groups, and legacy contaminants from mining. Land use practices continue to cause deposition of mercury, polychlorinated biphenyls (PCB), heavy metals, and persistent organochlorine pesticides in watersheds throughout the Central Valley. Although most of these contaminants are at low concentrations in the food chain, they continue to work their way into the base of the food web, particularly when sediments are disturbed and compounds are released into the water column. Contaminants found in the SRB were determined to pose the greatest threat to eggs, larvae, and juveniles, resulting in reduced growth, injury, or mortality. Contaminants could also negatively affect the reproductive capacity of female adults during spawning. In addition,

pyrethroid insecticides used in crop protection and home pest control may affect aquatic invertebrates and the prey base of the sDPS.

Non-point source contaminants entering the SFBDE as runoff (e.g., urban sites, forests, agricultural lands, landfills, pastures, mines, nurseries, etc.) were considered a High threat for juvenile green sturgeon, with low to medium data sufficiency. Poor agricultural practices result in a low water-holding retention of the soil causing high runoff rates of pesticides, petroleum hydrocarbons, and other contaminants during rain events and irrigation. Due to their widespread nature, increased permanence within the environment, and the fact that effects are difficult to reverse, non-point source contaminants were considered to potentially have a negative impact on juvenile growth and reproductive capacity of females. Although the accumulation of contaminants in green sturgeon has not been studied, bioaccumulation of contaminants in white sturgeon is well documented (e.g. Feist et al. 2005), and may also occur in green sturgeon. As stated above, the diet of green sturgeon in the estuary includes overbite clams, a non-native species known to bioaccumulate selenium (CDFG 2002; Linville et al. 2002). Recent laboratory research has revealed that green sturgeon are highly sensitive to selenium with potential impacts including reduced growth and organ abnormalities (Silvestre et al. 2010, Bakke et al. 2010; Lee et al. 2011; De Riu et al. 2014).

Point and non-point source contaminants were also ranked as a Medium threat to the sDPS and their prey base within the CBE. The application of chemicals and pesticides (e.g., carbaryl, imidacloprid) to control burrowing shrimp (i.e., ghost shrimp (*Neotrypaea californiensis*) and mud shrimp (*Upogebia pugettensis*) populations in Washington estuaries may also pose a threat to the sDPS, through porewater exposure or by feeding on affected burrowing shrimp (Dumbauld et al. 2008; NMFS 2009b; Frew 2013; Frew et al. 2015). Carbaryl application has been phased out and the chemical imidacloprid, an alternative to carbaryl, is being considered for use in Washington. The impact of imidacloprid exposure to green sturgeon, studied using field experimentation and modeling, found no evidence of acute toxicity to green sturgeon and minimal risk to the species (Frew 2013; Frew et al. 2015). In Yaquina and Coos Bay and the Umpqua estuaries, various industries release contaminants into the estuary. Research is needed to understand the effects on green sturgeon and their prey species.

The threat of oil and chemical spills was recognized as a High threat in the CBE with medium data sufficiency, but consensus was not reached on specific impacts to the sDPS and the permanence of the threat. Updating existing oil and chemical response plans so as to minimize sDPS impacts was seen as useful in mitigating this threat.

Altered Sediments

The threat of altered sediments due to impoundments was ranked High in the CBE. The creation of upstream dams and impoundments can reduce sediment delivery to bays and estuaries. This can impact sDPS feeding habitat quality and quantity through changes in sediment deposition and composition and subsequence changes in prey resources or through changes in turbidity that could impact habitat use and predation by site-predators. In the Columbia River basin, impoundments have reduced total sediment discharge to about one-third of nineteenth-century

levels. Data sufficiency was low and the effects on green sturgeon are largely theoretical and have not been studied. Additional research in this area was considered a priority.

Barriers to Migration

Barriers to migration caused by impoundments were recognized as a High threat to adult sDPS in the SRB, with high data sufficiency. Large dams constructed on the Sacramento, Feather, and Yuba rivers have restricted spawning and rearing areas for the sDPS by presenting a physical barrier to migration (see Distribution section above and Figure 3). Impassible barriers were recognized as a main threat to the sDPS in the original listing decision as well as in subsequent status reviews. These barriers, along with water management actions that divert water for other uses and restrict water at certain times of year, affect river flow volumes and temperatures throughout the year. As described in sections above, flow may be an important cue for migration and can factor into successful spawning, egg deposition, and early life-stage development.

In the mainstem Sacramento River (Figure 3), the decommissioning of RBDD in 2013 was an important step in barrier removal, as the sDPS could reach spawning areas above RBDD during all months of the year. The next significant barrier on the mainstem for the sDPS is ACID, followed by Keswick and Shasta Dams. ACID Dam may be a passage barrier to address in recovering the sDPS. Currently, the fish ladder at the ACID Dam is not adequate for sturgeon passage.

Farther downstream, the Yolo and Sutter bypasses can also serve as a barrier to sDPS migration during high water events (Thomas et al. 2013). During some high flow events, adult green sturgeon enter the Yolo and Sutter bypasses and become stranded when the water recedes. In some cases, adult sturgeon remain stranded in small isolated bypass ponds through the summer or fall, making these fish extremely vulnerable to poaching and other sources of mortality. In 2011, 24 sDPS were rescued from the Yolo and Sutter bypasses (Thomas et al. 2013). Since relocation efforts cannot prevent all mortality associated with stranding, and the loss of even a few adult fish periodically should be avoided, it is important to construct structures at these weirs that allow volitional passage of upstream migrating green sturgeon.

 The Sacramento Deep Water Ship Channel can also block migration. There are multiple upriver migration routes through the lower Sacramento River that either lead to the middle Sacramento River and Feather River or terminate in areas with no upriver passage (e.g., Fremont Weir). The Sacramento Deep Water Ship Channel terminates at closed locks in the City of West Sacramento that separates the ship channel from the Sacramento River. These locks are approximately 32 kilometers upstream from open migration routes to spawning habitat and it is uncertain how long fish encountering the closed locks search for open routes and resume normal migration. Adult Chinook salmon are frequently observed in the vicinity of these locks during the fall migration period attempting to enter the Sacramento River. Acoustically tagged adult sDPS have not been detected in the vicinity of the Sacramento Deep Water Ship Channel locks. In 2011, 24 sDPS without acoustic tags were collected at Fremont and Tisdale weirs during relocation and tagging efforts (Thomas et al. 2013). Hence, the number of acoustically tagged fish and associated detection has been insufficient to identify all migratory behaviors and potential barriers.

Within the Delta, the Delta Cross Channel may negatively impact migration. The Cross Channel is a controlled diversion channel that tagged sDPS are known to use en route to and from upstream spawning sites (Israel et al. 2010). Operation of the Delta Cross Channel gates may influence downstream migration by providing migration cues for juvenile and adult sturgeon to move from lower Sacramento River to the central Delta.

966 967 968 969 970 971 972

In the Feather River, the boulder weir at Sunset Pumps is the first potential barrier encountered by migrating adult sDPS (Figure 3). The weir creates a partial barrier to adult sDPS migration to the only confirmed spawning location in the Feather River. This barrier is flow-dependent. With construction of Oroville Dam, late-winter and spring peak flows were reduced thus hindering upstream migration. Niggemyer and Duster (2003) described the potential flows needed for passage of green sturgeon, concluding that flows need to be higher than 10,000 cubic feet per second (cfs). During recent high flow years, such as in 2006 (44,000 cfs) and 2011 (39,000 cfs), many green sturgeon were observed upstream, although what the flow was when the fish passed upstream is not known. Recent analysis suggests that a small number of sturgeon can pass upstream of the boulder weir when flows are very low (e.g., less than 1,500 cfs) and spawning has been documented upstream of this barrier (Seesholtz et al. 2015). Although it appears that some fish can pass the dam at low flows, higher flows would allow larger numbers of adult sDPS to access upstream spawning sites on a consistent, annual basis. It is likely that the sDPS also historically spawned above Oroville Dam.

980 981 982

983

984

985

973

974

975

976

977

978

979

960

961

962

963

964 965

> On the Yuba River, Daguerre Point Dam is the lowermost barrier (Figure 3). It was built to trap mining debris in the river and is now filled with sediment. The current function of the dam is to maintain a suitable river elevation for a gravity–water fed diversion. It serves as a complete barrier to sDPS migration, followed by Englebright Dam upstream. Water diversions associated with Daguerre Point Dam also influence the flow regime in the Yuba River, potentially further affecting the sDPS.

986 987 988

989

990

Within the CBE, water quality, due to anoxic bottom conditions or acidified pulp mill effluent (Grays Harbor), was ranked as a "High" threat as a barrier to migration. Data sufficiency was considered low. The degree to which this is a threat in specific estuaries and its impact on the sDPS is currently uncertain.

991 992 993

Water Depth Modification

994 995

996

997

998

999

1000

1001

1002

1003

1004

1005

Water depth modification caused by non-point source sediment was ranked as a High threat to adults within the SRB and a Medium threat to other life-stages in the SRB. Impoundments and mitigation and restoration efforts (ranked Medium) were also considered as contributing to the water depth modification threat to all life-stages in the SRB. Data sufficiency was considered low. Non-point source sediment includes runoff from urban areas, agriculture, forests, irrigated lands, landfills, livestock, mining operations, nurseries, orchards, etc. as well as removal of riparian vegetation results in increased erosion and input of fine grain material into the water. Sediment from these sources can be deposited in pools. The sDPS requires deep pools for spawning and holding in the SRB. Large impoundments (e.g. Oroville, Shasta) that reduce the frequency of high flow events may limit pool scouring and result in a reduction of pool depth. Survival and development of early life stages within the SRB may also be impacted by non-point source sediments through altered turbidity and substrate composition. At the time that the Recovery Team conducted its assessment, the High ranking for adults was attributed, in part, to the impact of water depth modification on the quantity and habitat quality of deep pools. The work of Mora (2016) indicates 50-125 areas with greater than 5m depth available on the mainstem Sacramento River depending upon the year. It is uncertain as to whether all of these pools supply sufficient habitat for spawning and holding in terms of depth and substrate. Research on the effects of sedimentation and impoundments on the sDPS within each potential spawning river system (i.e. Sacramento, Feather, Yuba) is needed. Water depth modification due to non-point sediment was ranked as a Medium threat in the CBE. Human disturbance in the Umpqua River may be causing increased sediment to reach the estuary, increasing the potential necessity for dredging in the future. Monitoring will be needed moving forward as will an understanding of the fine scale spatial use of the Umpqua estuary by the sDPS.

Loss of Wetland Function

Loss of wetland function due to non-native species was considered a High threat to adults and sub-adults in the CBE. Data sufficiency was considered low. Some of these estuaries used by the sDPS for feeding, such as Willapa Bay, have been impacted by non-native species including *Spartina alterniflora* and *Zostera japonica* as well as non-native oysters, which can alter wetland function and prey resources for the sDPS (Grosholz et al. 2009; Moser et al. 2017; Patten et al. 2012). In the SFDBE, the invasive aquatic plant *Egeria densa*, is also having a negative impact on water quality and associated plant and animal species composition (Durand et al. 2016). Additional research is needed to understand the degree to which this is a threat in specific estuaries and its impact on the sDPS.

Altered Turbidity

Altered turbidity due to impoundments was ranked High for the CBE, with low data sufficiency. Impoundments upstream of bays and estuaries may result in a long-term reduction in turbidity by holding back sediment and this could result in increased predation on the sDPS. Additional research is needed to understand the degree to which this is a threat in specific estuaries and its impacts on the sDPS.

Listing Factor B - Overutilization for Recreational, Commercial, Scientific, or Educational Purposes

No threats within this Listing Factor category were listed as High or Very High, with fisheries and poaching considered Medium in some areas. In the past, fisheries had a considerable impact on the sDPS. At present, no fishery permits directed take or retention of green sturgeon, regardless of the DPS origin, with the exception of the Yurok Tribe fishery for nDPS green sturgeon in the Klamath River (see NMFS 2015 for more detail). Incidental take of green sturgeon does occur and action and research priorities are included in the recovery plan to better quantify and manage non-lethal take across all fisheries and post-release mortality. Poaching of the sDPS has been documented to occur, particularly in the SRB and SFBDE and Yolo and Sutter bypasses. Understanding annual rates of poaching is a research priority.

Listing Factor C - Disease and Predation

Disease

The Recovery Team ranked disease as a High threat in the NM for adults and subadults due to water quality and native and non-native species. The recovery team recognized that there are no current reports indicating that disease poses a problem, but ranked the permanence of the threat as Very High should disease transmission occur. Potential sources include disease transmittal from native and non-native species, release of diseased fish from hatcheries (e.g., iridovirus from white sturgeon), and reduced immunity from exposure to poor water quality, such as dead zones. At this time, the extent of this potential threat is unknown, data sufficiency is considered low and evaluating diseases to determine their significant to green sturgeon is a research priority in this recovery plan. Should disease be detected in the sDPS in the future, efforts to reduce exposure should be undertaken.

Predation

Predation was ranked High for eggs and Medium for larvae in the SRB and High in the SFBDE for larvae and juveniles due to native species (e.g., piscivorous fishes like the Sacramento sucker and pikeminnow, prickly sculpin) and non-native species (e.g., striped bass, carp, American shad, crayfish, centrarchids, catfish, and non-native minnows), with low to medium data sufficiency. Additional research is needed to understand the degree to which this is a threat in specific parts of the species range, the impact of predation on the status of the sDPS and the interaction between predation, flow, turbidity and temperature (e.g., whether predation increases with low flow, high temperature and/or low turbidity).

Predation was also ranked High for adults and subadults in the SFBDE and CBE due to marine mammals. Although Steller sea lions (*Eumetopias jubatus*) only have been observed feeding on white sturgeon in the Columbia, they are known to feed on green sturgeon in the Rogue River (see NMFS 2015) and white sturgeon in the SFBDE (CDFW, unpublished). Predation on the sDPS by California sea lions (*Zalophus californianus*) occurs in the Sacramento River, bays and Delta (CDFW 2013). Steller and California sea lion abundance has increased in recent decades (Carretta et al. 2013), but the impact on the sDPS has not been studied. Recovering marine mammal populations may intensify the likelihood of predation if effects on green sturgeon as prey are similar to those on adult salmonids, consumed by Steller and California sea lions at Bonneville Dam in the lower Columbia River (Keefer et al. 2012).

Listing Factor D - The Inadequacy of Existing Regulatory Mechanisms

At the time of listing, NMFS concluded that the inadequacy of existing regulatory mechanisms had contributed significantly to the decline of sDPS green sturgeon and to the severity of threats that the species faced in terms of fisheries, blocked passage, and water diversions (71 FR 17757, April 7, 2006). Some of these issues have been addressed as described in NMFS (2015), but improvements to regulatory mechanisms could still be made. Regulatory mechanisms were considered by the Recovery Team when ranking the threats under listing factors A through C and E. High or Very High rankings for many threats indicates that underlying regulatory

mechanisms are likely inadequate. The broader regulatory landscape also has been recognized when defining recovery partners. There is a need to establish or improve regulatory mechanisms associated with Listing Factors A through C and E and, as highlighted throughout this recovery plan, specifically the regulatory mechanisms (e.g., Clean Water Act Section 404, ESA Section 7, California Fish and Game Code Section 1602, Federal Energy and Regulatory Commission licensing, state Fishery Management and Evaluation Plans) in the following areas:

1103 1104 1105

1106

1098

1099

1100 1101

1102

• Sturgeon passage improvement at outstanding barriers to migration (e.g., boulder weir at Sunset Pumps, Daguerre Point Dam);

• Modification of impoundment operations or facilities to address flow, water temperature,

1107 1108 1109

and sediment impacts (e.g., Oroville-Thermalito Complex, Keswick Reservoir, Shasta

1110 1111 • Improvement of lock and gate operations at the Port of Sacramento and Delta Cross Channel:

1112

• Enforcement of poaching and other fishery regulations (e.g., bycatch in state fisheries);

1113 1114 Screening criteria and/or operations guidelines for agricultural, municipal, and industrial water diversions in the SRB and SFBDE;

1115 1116 • Land use regulations for non-point and point source contaminants in the SRB and SFBDE:

1117

• Control of invasive species (e.g., overbite clam) in the SFBDE and CBE; • Response plans for oil and chemical spills in the SFBDE and CBE; and

1118 1119

• Permitting of offshore and near-shore kinetic energy projects in the CBE and NM habitat.

1120 1121

Listing Factor E - Other Factors

1122 1123

1124

1125 1126

1127

1128 1129

1130

1131

Competition for habitat by native and non-native species was a threat ranked as High in the SRB (larvae/juveniles) and in the CBE and NM (subadults/adults). Data sufficiency for these threats was considered low. With habitat alteration in the SRB, ranges of native species (e.g., Sacramento suckers, salmonids, white sturgeon) may have greater overlap with the sDPS, making competition more of a threat. Non-native species (e.g., striped bass) also compete for resources. Within the CBE, competition between white and green sturgeon could occur as habitats contract, especially given the impact of non-native species as described above in terms of wetland function and prey base. Within the NM, the Recovery Team recognized the need for more research looking at specific habitat utilization in these environments. Overall, additional

1132 1133 1134

1135

1136

1137

1140

Electromagnetic fields were also considered a High threat in the NM, with low data sufficiency. Development and operation of offshore and near shore kinetic energy projects within the range of the sDPS (reviewed in NMFS 2015) could cause direct mortality, habitat loss, or migration, feeding or habitat impacts due to electromagnetic fields (Nelson et al. 2008; Normandeau et al. 2011; EPRI 2013). A similar concern is the potential effect on green sturgeon from the use of turbines at the mouths of large rivers (e.g., just upstream of the Golden Gate Bridge in San

1138 1139

Francisco Bay). The effect of electromagnetic fields from a high voltage, DC cable leading from

1141

Pittsburg to San Francisco has been studied based on detections of acoustically tagged green sturgeon before and after the cable was installed in 2010 (EPRI 2016). Cable activity affected

1143

1142 transit times of the sDPS through the areas, but did not impact overall successful movement

research is needed to better evaluate this theat.

through the area. Additional research is needed regarding this threat, including that which examines the response of green sturgeon to different levels of electromagnetic fields (EPRI 2013). It should be noted that the permitting process for these facilities considers potential sDPS effects and monitoring may be a requirement for any facility receiving a permit.

Although ranked as a Medium threat in the SRB and Low in all other areas, entrainment/impingement of green sturgeon larvae at screened and unscreened agricultural, municipal, and industrial water diversions in the SRB and SFBDE has recently been identified as an important threat. Green sturgeon appear to be highly vulnerable to entrainment in the thousands of diversions that exist in the Sacramento River and Delta (Mussen et al. 2014). Current screen criteria may not be useful in preventing sDPS impingement and entrainment (see NMFS 2015). In the laboratory, green sturgeon contact screens and become impinged upon them more frequently than white sturgeon (Poletto et al. 2014a). Flow and pipe configuration affects entrainment rates (Mussen et al. 2014; Poletto et al. 2014b) and may be strategies for addressing this threat. A threat-based recovery criterion has been included in the plan to address this threat.

Conservation Efforts

As described previously, the sDPS has benefited from the prohibition of green sturgeon retention in commercial and recreational fisheries in the US and Canada, the decommissioning of RBDD, the conservation measures provided through the ESA 4(d) rule, and the critical habitat designation. The States of California, Oregon, and Washington have adopted measures to increase monitoring of green sturgeon incidental capture. California has established specific rules to protect the sDPS population, prohibiting fishing for green or white sturgeon year-round in the mainstem Sacramento River from Highway 162 (rkm 283) to Keswick Dam (rkm 485) and Yolo Bypass, prohibiting the removal of incidentally hooked green sturgeon from the water, only allowing the use of barbless hooks, prohibiting use of wire leaders and snares, and increasing fines for poaching. The CDFW also relocates sDPS stranded in the Yolo and Sutter bypasses and provides enforcement regarding poaching and fisheries infractions.

Since the early 1990's, a number of restoration projects have been completed in California's Central Valley with likely benefits to sDPS (e.g., barrier modifications for fish passage, habitat restoration in wetland areas, fish screens; see CALFED 2000). In cases such as complete barrier removal (e.g., RBDD) there are obvious benefits to green sturgeon. Screening criteria for green sturgeon have not been developed, and the benefits to sturgeon of projects intended to reduce salmonid impingement and entrainment at diversions are not fully understood. However, implementation of fish screens most likely reduce some negative effects of unscreened diversions (e.g., entrainment) to green sturgeon. The Central Valley Project and Central Valley Project Improvement Act (CVPIA) have initiated habitat restoration, water acquisitions for the environment, and fish screening projects. These projects also have some ancillary benefits to sturgeon, but are mostly intended to increase anadromous salmonid abundance. The revision of CVPIA priorities could include consideration of the projects described in this recovery plan.

As noted above, juvenile sturgeon can become entrained in water diversions in the SRB and SFBDE. Efforts to salvage green sturgeon at the Tracy Fish Collection Facility and the Skinner

Delta Fish Protective Facility in the South Delta have been conducted for decades. The numbers of green sturgeon observed in these facilities is typically low (i.e., a few individuals per year).

Known Biological Constraints and Needs

As detailed in the sections above, the sDPS has inherent vulnerability due to its slow growth, late maturity, and infrequent spawning; thus population growth is inherently limited. The sDPS relies upon multiple habitats along the entire west coast of North America for the completion of its life history and needs accessibility, connectivity, and adequate habitat quality in all areas. Vulnerability is enhanced by the fact that there is only one population in the SRB that has been documented to spawn annually (i.e., in the mainstem Sacramento; annual spawning has not been documented in the Feather River). The SRB is also a stressed environment with competing demands on water resources for people and wildlife. Given that flow, temperature, and habitat access are parameters influential to the sDPS life-history, these characteristics are important to consider within the recovery plan.

Chapter II. Recovery Goal, Objective, and Criteria

Recovery Goal

Recovery is the process by which listed species and their ecosystems are restored and their future safeguarded to the point that protections under the ESA are no longer needed. Thus, the goal of this recovery plan is to recover sDPS green sturgeon and consequently remove it from the Federal List of Endangered and Threatened Wildlife (50 CFR 17.11).

Recovery Objective

To achieve the goal of recovery, the objective of this recovery plan is to increase sDPS green sturgeon abundance, distribution, productivity, and diversity by reducing threats associated with habitat degradation and access, contaminants, and take.

Recovery Criteria

The following recovery criteria are provided in order to determine when the recovery objectives have been met. Recovery criteria are targets or values by which progress toward achievement of recovery objectives can be measured, and may include population demographics, management or elimination of threats by specific mechanisms, and specific habitat conditions. Delisting may be considered when the recovery criteria are met, although it is possible that delisting could occur without meeting all of the recovery criteria if the best available information indicates that the species no longer meets the definition of endangered or threatened. In the case of the sDPS, it is possible that because of the interaction between the threats and the species' population responses, fully achieving all of the recovery criteria may not be necessary to achieve the recovery objective. Changes to the species' status and delisting would be made through additional rulemaking after considering the same five ESA factors considered in listing decisions and taking new information into account.

The criteria are organized below according to: (1) Demographic Recovery Criteria addressing abundance, distribution, productivity, and diversity; and (2) Threat-based Recovery Criteria addressing the significant known threats impeding recovery.

Demographic Recovery Criteria

The following demographic recovery criteria describe a population at low risk of extinction over the foreseeable future. Because we do not have much demographic information for sDPS green sturgeon, we developed these criteria using general principles of conservation biology. We also reviewed recovery plans for other species and focused on four factors considered important for assessing the viability of populations: abundance, distribution, productivity, and diversity. To develop the criteria for adult population abundance, we used the best available information from scientific literature relating population viability to abundance. To develop criteria for distribution, productivity, and diversity, we considered the threats faced by green sturgeon and the best available information on population viability and green sturgeon population dynamics.

Our goal is to reduce the risk of extinction to an acceptably low level such that the species is no longer considered endangered or threatened; however, at this time we do not have the biological basis to define that level quantitatively. Explicitly defining the acceptable level of extinction risk (e.g., less than 5% risk of extinction in 100 years) can be useful as the basis for developing demographic recovery criteria (e.g., identifying the adult population size and spawning population size needed to reduce extinction risk to the acceptable level) and evaluating progress toward recovery. However, to estimate extinction risk, we need demographic information to develop population viability models. We currently have little of the information needed to model and estimate extinction risk for sDPS green sturgeon. This limits our ability to define an acceptable risk level and the value of defining this risk level. We note that recovery plans for other sturgeons also do not explicitly define what constitutes a "low" extinction risk. The following demographic criteria are interim and may be updated as viability models or other pertinent information becomes available.

Abundance

Demographic Recovery Criterion 1. The adult sDPS green sturgeon census population remains at or above 3,000 for 3 generations (this equates to a yearly running average of at least 813 spawners for approximately 66 years). In addition, the effective population size must be at least 500 individuals in any given year and each annual spawning run must be comprised of a combined total, from all spawning locations, of at least 500 adult fish in any given year.

A viable population is sufficiently abundant when: 1) it has a high probability of surviving environmental variation of the patterns and magnitudes observed in the past and expected in the future; 2) compensatory processes provide resilience to environmental and anthropogenic perturbation; 3) its genetic diversity is maintained over the long term; and 4) it provides important ecological functions throughout its life-cycle (McElhany et al. 2000). Additionally, a population is considered critically low in abundance if: 1) depensatory processes are likely to reduce it below replacement; 2) it is at risk from inbreeding depression or fixation of deleterious

mutations; and 3) productivity varies due to demographic stochasticity and becomes a substantial source of risk (*ibid*.).

As we do not have reliable estimates of historical or current sDPS green sturgeon abundance, we did not use green sturgeon population data to develop these criteria. Instead, we developed the adult abundance criteria using the best available information from general principles in conservation biology relating population viability to abundance. Long-term abundance objectives for conservation are generally based on minimum population sizes that are naturally self-sustaining. A wide range of viable abundance values has been established for different species. Census numbers are typically several times greater than effective population size because of non-random mating. Population abundance targets ranging from 1,000 to 20,000 have been recommended for various species (IUCN 2001; Fisheries and Oceans Canada 2014). Other sturgeon recovery plans have identified abundance objectives ranging from 1,000 per population with multiple populations (Fisheries and Oceans Canada 2014) to a single population value from 2,000 to 5,000 adults (IUCN 2001; Hildebrand and Parsley 2013).

 In theory, an effective population size of 500 or more adults is needed for a population to be naturally self-sustaining, based on the principle that loss of genetic diversity through drift is significant when effective population sizes are less than 500 (Franklin 1980, Soulé 1980). To estimate the needed census population size to achieve an effective population size of 500, we need to know the ratio of the census to effective population size. This ratio is not known for green sturgeon or other sturgeon species. Hence, a ratio of adult census to effective population size that is widely used in anadromous fish recovery planning (about 0.2; Waples et al. 2004) was also employed in this plan. Using this ratio, we estimate that the minimum census population size of 2,500 adult sDPS green sturgeon is needed for a naturally self-sustaining population at low risk of extinction. Because abundance estimates contain observational error, population targets may need to be much larger than the desired population size in order to be confident that the guideline is actually met (McElhany et al. 2000). For example, Mora 2016 estimated an average run size of adult sDPS in the Sacramento River at 571 individuals, with a 95% confidence limit of 529 to 613 individuals. The total number of adults in the sDPS was estimated to be 2,106 individuals, with 95% confidence limits of 1,246 to 2,966 individuals (Mora 2016). Therefore, we have added a buffer of 20%, which increases the census population to 3,000 adults. The Recovery Team agreed that it is biologically feasible for sDPS green sturgeon to achieve an effective population size of greater than 500 adults and a census population size of greater than 3,000 adults. These abundance criteria should be updated if relevant information on green sturgeon population dynamics becomes available. Furthermore, if the adult sDPS green sturgeon census population exceeds 3,000 upon issuance of this recovery plan, then the census population must remain stable or increase.

 Because not all adults return to spawn each year, methods will be needed to estimate the census population size. One method is to calculate a running geometric average of the annual spawning run size over a 6-year period (the maximum spawning periodicity). A running average would account for variation in spawning periodicity and natural inter-annual fluctuations in run size. Based on our current understanding of spawning periodicity (range of 2-6 years, mean 3.69), the average annual spawning run would need to be 813 adults (combined from all spawning locations), which would represent a census population of 3,000. The average should be

calculated with geometric mean and not arithmetic mean to reduce the influence of extreme values (e.g., one good year or one bad year). A minimum total annual spawning run for all locations of at least 500 adults is needed to ensure resiliency. Finally, due to late maturation and low natural mortality of adult sturgeon, an adult population may remain stable over a relatively long time period (e.g. 20 years) even when little to no juvenile recruitment occurs. Thus, adult demographic criteria should be maintained for at least three generations (approximately 66 years) to ensure recruitment to the spawning population is consistently occurring at a level that offsets adult mortality. This criterion should be updated in the future based on new information regarding spawning periodicity. It should also be updated as our ability to detect effective population size using genetic techniques is refined.

Distribution

Demographic Recovery Criterion 2. sDPS green sturgeon spawn successfully in at least two rivers within their historical range. Successful spawning will be determined by the annual presence of larvae for at least 20 years.

Another feature of a population at low risk of extinction is having a spatial structure or distribution such that stochastic events do not significantly threaten the population's long-term viability. Loss of access to historical spawning habitat and habitat degradation have largely restricted the sDPS to one reach of the mainstem Sacramento River and made the population vulnerable to stochastic events. The listing highlighted this as a major threat to the species. To reduce this risk, consistent spawning is needed in at least one additional location outside the mainstem Sacramento River.

Successful annual spawning outside of the mainstem Sacramento River should be promoted in the Feather and Yuba rivers, because green sturgeon are already found in these rivers. The Yuba River is a tributary to the Feather River. If successful sDPS green sturgeon spawning in these rivers cannot be achieved, then rivers that are either currently unoccupied or not known to support spawning populations (e.g., San Joaquin, Stanislaus, Tuolumne, Russian, American rivers) should be investigated to determine whether habitat in those rivers could support successful spawning of adults and rearing of larvae. Restoration of habitat and access to upstream reaches may be needed to establish consistent spawning in the Feather and Yuba rivers. The presence of larvae in these rivers can be used to confirm successful spawning. Larval sampling may also be used to estimate the annual spawner abundance (i.e., annual spawning run size) using genetic techniques; however, we would need to collect enough larvae to sufficiently represent the spawning adults in that year. At this time, estimates of annual spawner abundance are likely to require observations of adult green sturgeon in putative spawning habitat or genetic applications (see criterion 1).

Productivity

Demographic Recovery Criterion 3. A net positive trend in juvenile and subadult abundance is observed over the course of at least 20 years.

Productivity refers to a population's growth rate. For a threatened population like sDPS green sturgeon, recovery involves achieving positive growth rates. Increasing trends in juvenile and subadult numbers are important indicators of a recovering population.

Long-term recruitment is a function of the number of annual spawners or population fecundity, the quality of spawning habitat, and the magnitude of annual early life stage survival. Because the adult abundance objectives can be achieved in a number of ways and because recruitment is difficult to measure, we did not identify a specific annual recruitment objective for sDPS green sturgeon. Instead, the trend in juvenile and subadult abundance is used to measure population growth. A net positive trend in juvenile and subadult abundance (e.g., based on time series analysis) would indicate successful recruitment and survival of early life stages. This, in combination with achievement of the adult abundance criterion, would indicate sufficient recruitment. Data for this criterion will be based on a time series analysis over at least 20 years and include 20 annual datapoints that indicate increasing or stable juvenile and subadult abundance.

Demographic Recovery Criterion 4. The population is characterized by a broad distribution of size classes representing multiple cohorts that are stable over the long term (20 years or more).

 For long-lived species such as sturgeon, abundance, age structure, and sex ratios are particularly powerful indicators of long-term productivity patterns. Viable sturgeon populations are characterized by a broad distribution of size classes and ages. Long term stability in size and age distributions, or population at equilibrium, can signify a healthy population with normal levels of life stage mortality and recruitment. Thus, measures of population equilibrium can be used to evaluate the sDPS green sturgeon's progress toward recovery. Beamesderfer et al. (2007) estimated that adult, subadult, and juvenile green sturgeon in a hypothetical population at equilibrium would comprise 12%, 63%, and 25% of the population, respectively. These values are the best available information to date and can serve as a guideline for evaluating population equilibrium in the sDPS green sturgeon. However, further modeling may identify different benchmarks for measuring population equilibrium, and a larger percentage of younger fish may be present in the sDPS in the early stages of potential recovery.

Diversity

Demographic Recovery Criterion 5. There is no net loss of sDPS green sturgeon diversity from current levels.

Diversity refers to individual and population variability in genetic, life history, behavioral, and physiological traits. Diversity is related to population viability because it allows a species to exploit a wider array of environments, protects against short-term spatial and temporal changes in the environment, and provides the raw material for surviving long-term environmental changes (McElhany et al. 2000). Thus, maintaining these types of diversity is critical to retaining the species' ability to adapt to a diverse and variable environment. At this time, we do not have methods to directly measure diversity or compare present and historical levels.

However, if we use the loss of spawning habitat as a proxy, then some loss has likely occurred.

Because diversity is closely tied with abundance, distribution, and productivity, this criterion may be met by improving and/or increasing spawning and rearing habitat to a level which increases spawning and/or rearing distribution or success.

Threat-Based Recovery Criteria

The following threat-based recovery criteria were developed to address the threats to sDPS green sturgeon identified during the recovery planning process and based on knowledge gained since the threats assessment. If research or monitoring indicates that 1) future threats have been identified and are considered significant, or 2) threats currently ranked low become more important, then recovery criteria may be adjusted or developed at that time. By focusing on the threats detailed below, recovery (as defined above) of the sDPS is expected.

A. Present or Threatened Destruction, Modification, or Curtailment of a Species Habitat or Range

For Listing Factor A, each major threat category had threats ranked as High or Very High in at least one geographic area (Table 1). Threat-based criteria have been developed to address barriers to migration, water flow and temperature issues, and contaminants. For the remaining identified threats, criteria were not developed either because the tractability of the issue was outside the scope of a single species recovery plan or due to data insufficiency, or both. Research priorities have been developed to better understand the scope and severity of these threats.

Listing Factor A Recovery Criterion 1: Access to spawning habitat is improved through barrier removal or modification in the Sacramento, Feather, and/or Yuba rivers such that successful spawning occurs annually in at least two rivers. Successful spawning will be determined by the annual presence of larvae for at least 20 years.

Barriers to migration caused by impoundments were recognized as a High threat to adult sDPS in the SRB, with high data sufficiency. Large dams and flow dependent barriers constructed on the Sacramento, Feather, and Yuba rivers have restricted spawning and rearing areas for the sDPS by presenting a physical barrier to migration, an issue that was recognized as a main threat in the ESA listing decision and in the 2002 green sturgeon and 2016 sDPS status reviews.

Targets for meeting this criterion include passage over the boulder weir at Sunset Pumps on the Feather River, which is a flow-dependent barrier. The weir could either be removed, a low-flow gradient system could be constructed, or adequate flows could be provided through water management practices. Daguerre Point Dam on the Yuba River is also a target for modification or removal. On the mainstem Sacramento, volitional passage of green sturgeon in the Sacramento River upstream of the ACID Dam should be provided if areas upstream are identified as potential spawning habitat. If the census population of adult green sturgeon has not reached 3,000, all recovery actions have been successfully implemented, and appropriate time has been allocated for the population to reach the census population goal, additional options for expanding green sturgeon habitat will need to be identified and implemented.

Listing Factor A Recovery Criterion 2: Volitional passage is provided for adult green sturgeon through the Yolo and Sutter bypasses.

During some high flow events, adult green sturgeon enter the Yolo and Sutter bypasses and become stranded when the water recedes. CDFW has made efforts to rescue these fish in recent years, but poaching of some sDPS fish has also likely occurred. Ameliorating the loss of these sDPS individuals to the spawning population due to poaching or stress will contribute to recovery. Addressing this issue will require structural changes as described in the next chapter.

Listing Factor A Recovery Criterion 3: Water temperature and flows are provided in spawning habitat such that juvenile recruitment is documented annually. Recruitment is determined by the annual presence of age-0 juveniles in the lower Sacramento River or San Francisco Bay Delta Estuary. Flow and temperature guidelines have been derived from analysis of inter-annual spawning and recruitment success and are informing this criterion.

The background literature referenced in Chapter 1 described the importance of flow and temperature for migration, egg development, and recruitment. While much is known from laboratory experiments using the nDPS and from field observations that suggest correlations between flow, temperature and effective spawning or recruitment, uncertainty in the applicability of the information precludes it from being used to prescribe specific flow and temperature parameters necessary for sDPS recovery. It is further recognized that the Sacramento River watershed is a highly altered system that now must meet the needs of different species with potentially different habitat needs. Thus, an ecosystem approach is needed to meet this threat-based criterion. Before specific flow and temperature guidelines are provided, long term monitoring is necessary, as described in Chapter 3. This has been incorporated into the monitoring program of this plan and can form the basis of recommended flow and temperature guidelines along with other sources of information.

Listing Factor A Recovery Criterion 4: 1. Adult contaminant levels are below levels that are identified as limiting population maintenance and growth.

The threat posed by contaminants was recognized in all regions except the NM. While contaminants may impact survival, reproduction, and recruitment as suggested through laboratory studies and surrogate species, specific impacts to the sDPS have not been quantified in terms of how they might impede sDPS recovery. Given this, research and monitoring is a first step in meeting this threat-based criterion so that correlations can be assessed regarding the impact of contaminants on population stability and growth and contaminant levels limiting population growth and maintenance can be identified.

B. Overutilization for Commercial, Recreational, Scientific, or Educational Purposes

No threats within this Listing Factor category were listed as High or Very High. Fisheries and poaching were considered as a Medium level threat in some areas, but any take of subadult or adult sDPS may limit population productivity. This threat-based criterion is aimed at reducing any take of sDPS that may still occur.

Listing Factor B Recovery Criterion 1: Take of adults and subadults through poaching and state, federal and tribal fisheries is minimal and does not limit population persistence and growth.

As described in Chapter 1, directed take of the sDPS is not permitted. Incidental take, post-release mortality, and poaching are thought to occur. This threat-based criterion is aimed at ensuring that governments monitor the take of the sDPS and minimize it to maintain population stability and growth as described in Chapter 3. One way to address this criteria is to have Fishery Management and Evaluation Plans (FMEPs) in place demonstrating that incidental take does not significantly reduce the likelihood of survival or recovery (75 FR 30714, June 6, 2010).

C. Disease and Predation

No threat-based criteria were developed for this category. Disease was ranked as a High threat in the NM due to the potential transmission from native and non-native species and the potential effect of water quality on disease susceptibility. Since the extent of these potential threats in terms of limiting population growth and recovery is unknown, a research priority has been developed. Predation by marine mammals and non-native and native species was ranked as a High threat for at least one life stage in all areas except the NM. A recovery action is included for predation by marine mammals. Given the limited information about predation by non-mammalian native species and non-native species, a research priority has been developed. Threat-based recovery criteria could be developed in the future should this research illustrate a necessity.

D. Inadequacy of Existing Regulatory Mechanisms

Threats considered under this listing factor have been identified in factor D of the previous section and additionally discussed under the other listing factors A through C and E.

E. Other Natural or Manmade Factors Affecting Its Continued Existence

Although several threats were identified under this listing factor, such as competition for habitat by native and non-native species and the potential threat of electromagnetic fields (EMF) from nearshore hydrokinetic facilities, there is currently not enough information to set threat-based recovery criteria. If future research provides information that suggests any of these threats are significant, then criteria may be developed at that time.

Recent laboratory research on entrainment of juvenile green sturgeon has shown that they are much more susceptible than either juvenile white sturgeon or salmonids, and therefore the following recovery criterion is provided.

 Listing Factor E Recovery Criterion 1: Operation guidelines and/or fish screens are applied to water diversions in mainstem Sacramento, Feather, and Yuba rivers or San Francisco Bay Delta Estuary such that early life stage entrainment is below a level that limits juvenile recruitment.

This recovery criterion requires research identifying the water diversions posing the greatest risk of entrainment of sDPS and the development of operations and screening criteria to limit entrainment and impingement. Implementation of these measures should reduce the threat to a point where it is not a limiting factor for juvenile recruitment. Further monitoring and population modeling will be necessary to estimate a potential level of entrainment that limits juvenile recruitment.

Chapter III. Recovery Strategy

This chapter presents the strategy for recovering the sDPS, including the primary focus of the recovery effort and how it addresses the most significant threats and biological needs of the species. This chapter also provides the rationale for the recommended recovery program actions.

Biological Needs, Significant and Potential Threats

The most critical biological needs of the sDPS as identified here are unobstructed passage, functional spawning and rearing habitat with appropriate water flow and temperature regimes, minimal risk of entrainment, take (e.g., poaching, stranding, fisheries bycatch), and enhanced understanding of the impacts of contaminants and climate change. These factors are the basis for the main recovery actions and are also the focus of research actions. Other significant or potential threats, including those posed by altered prey resources, predation, habitat suitability (turbidity, sediment load, substrate and water quality, competition for habitat) and disease, form the foundation for additional recovery actions and research priorities.

One of the greatest threats to the sDPS is the loss of spawning habitat due to the construction of dams in the Sacramento River. Dams have limited available spawning habitats and, along with water management practices, have changed the flow and temperature profiles of the three major rivers that could be utilized by the sDPS for spawning (i.e., Sacramento, Feather, and Yuba rivers). Channel modification and water management practices have also affected sDPS rearing habitat within the SFBDE and likely impact recovery potential. Potential threats within CBE and NM habitats include those affecting habitat and prey resources. Uncertainty exists as to whether these factors are limiting recovery, particularly in reference to climate change. Other threats in CBE and NM habitats, such as incidental take through fisheries and predation, have the potential to cause the direct take of sDPS individuals.

Primary Focus and Justification of Recovery Strategy

Recovery plan actions and research priorities are summarized in Table 2. Table 3 presents actions and research priorities organized by geographic area, lifestage affected, and threat addressed. Specifics of the actions and research priorities are discussed in Chapter 4. Priorities (55 FR 24296, June 15, 1990) are defined as follows: Priority 1: An action that must be taken to prevent extinction or to identify those actions necessary to prevent extinction; Priority 2: An action that must be taken to prevent a significant decline in population numbers, habitat quality, or other significant negative impacts short of extinction; Priority 3: All other actions necessary to provide for full recovery of the species. This priority system (55 FR 24296, June 15, 1990) is used to compare actions between listed species inhabiting a similar region. No Priority 1 actions

were identified for sDPS green sturgeon as, by definition, this species is not in imminent danger of extinction. As noted previously, threats ranked as Very High or High were not always assigned a recovery action. Rather, a research priority has been assigned in an effort to better characterize the threat and assist in the formulation of a future recovery action.

1607 1608 1609

1610

1611

1612

1613

1614 1615

1616

1617

1618 1619

1620

1621 1622

1623

1624

1625

1626 1627

1604

1605

1606

The main (Priority 2) recovery actions identified fall into six threat categories concerning passage, water flow and temperature, entrainment, take, contaminants, and climate change. Undertaking actions in these areas is expected to have the biggest impact in terms of sDPS recovery. These actions aim to restore spawning and rearing habitat in the SRB and SFBDE and limit mortality of individual juvenile and adult sDPS. The recovery strategy will incrementally restore habitat below Keswick, Oroville, and Englebright dams, provide volitional passage upstream of the boulder weir at Sunset Pumps on the Feather River and at Daguerre Point Dam on the Yuba River and support adequate water flow and temperature on the Sacramento, Feather, and Yuba rivers while reducing stranding at Yolo and Sutter bypasses and other sources of take. Rearing habitats within the SFBDE will be studied with respect to suitability, with restoration options considered. Additional actions will focus on ameliorating the risk posed by entrainment in water diversions. Priority 3 recovery actions are identified in the areas of predation and nonpoint source sediment loading. Priority 3 actions can be implemented at any time, but will likely have less of a direct and immediate impact in terms of meeting the recovery criteria. Some of these actions focus heavily on research in an effort to address data insufficiency and clarify actions to address the threat. All but one of the recovery action categories also includes research priorities, further emphasizing that monitoring and research is needed to understand the degree to which these threats impact population recovery and to identify recovery actions. A major challenge will be in providing conditions suitable for recovery while managing water resources for flood control, hydropower, water diversion, and conservation of other listed species.

1628 1629 1630

1631 1632

1633

1634

Following implementation of the recovery actions, we expect to see an increase in the abundance, distribution, productivity, and diversity of sDPS green sturgeon such that the recovery criteria are met and the species can be delisted. Should recovery still appear hindered once recovery actions are implemented or should research reveal that additional actions are necessary, recovery actions and/or threats based criteria will be adjusted or developed.

Table 2a. Recovery Actions to recover the sDPS. Priority classification information can be found in Chapter IV.

1. Passage

1a (Priority 2) Provide upstream passage in the Feather River at the boulder weir located at Sunset Pumps.

1b (Priority: 2) Until the Fremont Weir (Yolo bypass) and Tisdale Weir (Sutter bypass) are improved structurally to reduce stranding and to provide passage, ensure that any stranded green sturgeon are immediately relocated to the Sacramento river.

1c (Priority: 2) Provide upstream passage at Daguerre Point Dam in the Yuba River.

1d (Priority: 2) Construct a structure that will provide volitional passage for upstream migrating adults at Fremont and Tisdale Weirs.

1e (Priority: 2) Assess the feasibility of Sacramento Deep Water Ship Channel lock operation during the green sturgeon upstream migration period.

If (Priority: 2) Provide volitional upstream passage for green sturgeon at the Anderson-Cottonwood Irrigation District (ACID) Dam if a spawning habitat suitability study indicates that suitable upstream habitat is currently present or if upstream habitat is expected to become suitable in the foreseeable future.

2. Flow and Temperature

2a (Priority: 2) Modify operations or facilities in the Oroville-Thermalito Complex to maintain suitable water temperatures and flows for spawning and recruitment throughout the sDPS spawning and rearing period in the Feather River.

2b (Priority: 2) Develop temperature and flow targets in accessible spawning, incubation, and rearing habitat through long-term monitoring of spawning, larvae, and juvenile distribution and recruitment.

2c (Priority: 2) Assess temperature and flow in the Yuba River based on suitable conditions for green sturgeon production in the Sacramento and Feather rivers. If necessary, study the feasibility of modifying water operations on the Yuba River to support spawning and recruitment.

3. Entrainment

3a (Priority: 2) Identify current and proposed water diversions posing significant risk to green sturgeon.

3b (Priority: 2) Develop operations and/or screening guidelines.

3c (Priority: 2) Apply operations or screening guidelines to diversions in the mainstem Sacramento, Feather, and Yuba rivers or San Francisco Bay Delta Estuary such that early life stage entrainment is below a level that limits juvenile recruitment.

4. Take

4a (Priority: 2) Reduce poaching in the Sacramento, Feather, and Yuba rivers and when the weirs overtop at the Yolo and Sutter bypasses through increased enforcement presence or improved relocation method.

4b. (Priority 2) Implement measures to reduce fisheries bycatch of green sturgeon in commercial and recreational fisheries and complete Fishery Management and Evaluation Plans for state fisheries encountering sDPS green sturgeon.

5. Contaminants

5a (Priority: 2) Improve compliance and implementation of Best Management Practices (BMPs) to reduce input of point and non-point source contaminants within the Sacramento River Basin and San Francisco Bay Delta Estuary.

6. Habitat and Climate Change

6a (Priority: 2) Forecast changes in temperatures in accessible spawning and rearing habitat in the Sacramento, Feather, and Yuba rivers for the next century. Use available labbased tolerances and optima from nDPS as well as sDPS field data to assess the viability of spawning and rearing habitat over forecasted temperature change.

6b (Priority: 2) Forecast temperature changes in CBE and NM habitats and potential response of the sDPS.

7. Predation

7a (Priority: 3) Develop actions to reduce predation on sDPS green sturgeon in areas where high rates of predation occur based on an evaluation of the severity of marine mammal predation on sDPS green sturgeon.

8. Sediment

8a (Priority: 3) Improve compliance and implementation of BMPs to reduce input of non-point source sediment within the upper Sacramento River Basin.

9. Oil and Chemical Spills

9a (Priority: 3) Assess efficacy of oil and chemical spill response plans in the sDPS range in minimizing potential adverse effects to green sturgeon and develop updated plans as necessary.

Table 2b. Research priorities to be addressed to recover the sDPS. Priority classification information can be found in Chapter IV.

1. Passage

1636

1a (Priority: 3) Conduct research to assess migration of green sturgeon in the Sacramento Deep Water Ship Channel and Port of Sacramento (i.e., upstream locks).

1b (Priority: 3) Conduct research to determine the effects on green sturgeon migration from the operations of the Delta Cross Channel gates.

2. Flow and Temperature

2a (Priority: 2) Evaluate the effects of habitat modification and/or restoration (e.g., levee alteration, channel reconnection, floodplain connectivity measures) on green sturgeon recruitment and growth.

2b (Priority: 3) Determine the effects of water management on green sturgeon habitat in the CBEs and consequent effects, if any, on individual growth and survival.

3. Entrainment

3a (Priority: 3) Conduct research to determine the impacts of hydrokinetic facilities, especially those using turbines.

4. Take

4a (Priority: 2) Conduct research to estimate the annual level of mortality of sDPS green sturgeon from poaching.

4b (Priority: 2) Conduct research to develop an estimate of green sturgeon immediate and post-release mortality and sub-lethal effects from incidental capture in fisheries (e.g., gillnet, hook and line fisheries (CBE); coastal trawl fisheries (NM)).

5. Contaminants

5a (Priority: 2) Conduct research to identify contaminants and contaminant concentrations in all life stages green sturgeon and their prey base.

5b (Priority: 2) Conduct research to determine the toxicity of identified contaminants on green sturgeon (e.g., physiologically) and their prey base.

6. Habitat and Climate Change

6a (Priority: 3) Conduct research to determine how native and non-native species compete with green sturgeon for habitat.

6b (Priority: 3) Conduct research to determine the effect of water quality, including anoxic conditions, on habitat use of green sturgeon.

6c (Priority: 3) Conduct research to gain a better understanding of the prey base of all life stages of green sturgeon and potential effect of non-native species and climate change.

7. Predation

7a (Priority: 3) Conduct research to determine predation by native and non-native species and potential impact on sDPS recovery.

8. Sediment

8a (Priority: 2) Conduct research to evaluate sDPS spawning substrate suitability in the Sacramento, Feather, and Yuba rivers.

8b (Priority 3): Conduct research on the effects of changes in turbidity and sediment load on green sturgeon habitat in the CBEs and consequent effects, if any on individual growth and survival.

9. Disease

9a (Priority: 3) Include condition/health study in long-term green sturgeon monitoring to determine potential risk of disease to the sDPS

1646

Table 3. Recovery Actions (RA) and Research Priorities (RP) along with threat category and life-stage organized by geographic region. 3a Sacramento River Basin for eggs and larvae/juveniles, 3b. Sacramento River Basin for adults/subadults, 3c. San Francisco Bay Delta Estuary for juveniles, adults, and subadults, 3d. Coastal Bays and Estuaries, 3e. Nearshore Marine. Specific threats ranked very high and high are highlighted in red and yellow, respectively. Grey boxes indicate the threat was not relevant to the area and/or lifestage and was not ranked. Acronyms: APB: Altered Prey Base, AS: Altered Sediment, AT: Altered Turbidity, AWF: Altered Water Flow, AWT: Altered Water Temperature, BM: Barriers to Migration, C: Contaminants, CH: Competition for Habitat, D: Disease, DM: Water Depth Modification, LWF: Loss of wetland function, P: Predation, T: Take in listing factor C "Overutilization", TO" Take in Listing Factor E "Other Factors".

3a. Sacramento River Basin	Threat Ranking	Threat Ranking	Identified Recovery Action or Research Priority
Specific Threats (Threat Category)	Eggs	Larvae/ Juveniles	
	High	High	RA2a (Priority 2): Modify operations or facilities in the Oroville-Thermalito Complex to maintain suitable water temperatures and flows for spawning and recruitment throughout the sDPS spawning and rearing period in the Feather River. RA2b (Priority 2): Develop temperature and flow targets in accessible spawning, incubation, and rearing habitat through long-term monitoring of spawning, larvae, and juvenile distribution and recruitment. RA2c (Priority: 2): Assess temperature and flow in the Yuba River based on suitable conditions for green sturgeon production in the Sacramento and Feather rivers. If necessary, study the feasibility of modifying water operations on the Yuba River to support spawning and
Impoundments (AWT)	Medium	Medium	recruitment. RA2b (Priority 2): Develop temperature and flow targets in accessible spawning, incubation,
Sacramento River temperature management (AWT)	Wicdium	Wiedrum	and rearing habitat through long-term monitoring of spawning, larvae, and juvenile distribution and recruitment.
Impoundments and Upstream Diversions (AWF)	Low	Low	RA2b (Priority 2): Develop temperature and flow targets in accessible spawning, incubation, and rearing habitat through long-term monitoring of spawning, larvae, and juvenile distribution and recruitment. RA2c (Priority: 2): Assess temperature and flow in the Yuba River based on suitable conditions for green sturgeon production in the Sacramento and Feather rivers. If necessary, study the feasibility of modifying water operations on the Yuba River to support spawning and recruitment.

		Medium	RA3a (Priority 2): Identify current and proposed water diversions posing significant risk to
			green sturgeon.
			RA3b (Priority: 2): Develop operations and/or screening guidelines.
			RA3c (Priority 2): Apply operations or screening guidelines to diversions in the mainstem
			Sacramento, Feather, and Yuba rivers or San Francisco Bay Delta Estuary such that early
Entrainment at water diversions (TO)			life stage entrainment is below a level that limits juvenile recruitment.
	High	High	RA5a (Priority: 2): Improve compliance and implementation of Best Management Practices
			(BMPs) to reduce input of point and non-point source contaminants within the Sacramento
			River Basin and San Francisco Bay Delta Estuary.
			RP5a (Priority: 2): Conduct research to identify contaminants and contaminant
			concentrations in all life stages of green sturgeon and their prey base.
Point and Non-point source contaminants			RP5b (Priority: 2): Conduct research to determine the toxicity of identified contaminants
(C)			on green sturgeon (e.g., physiologically) and their prey base.
	Medium	High	RA6a (Priority 2): Forecast changes in temperatures in accessible spawning and rearing
			habitat in the Sacramento, Feather, and Yuba rivers for the next century. Use available
			lab-based tolerances and optima from nDPS as well as sDPS field data to assess the
Global climate change (AWT)			viability of spawning and rearing habitat over forecasted temperature change.
		High	RP6c (Priority: 3): Conduct research to gain a better understanding of the prey base of all
Non-native species (APB)			life stages of green sturgeon and potential effect of non-native species and climate change.
		High	RP6c (Priority: 3): Conduct research to gain a better understanding of the prey base of all
Global climate change (APB)			life stages of green sturgeon and potential effect of non-native species and climate change.
	High	High	RP6a (Priority: 3): Conduct research to determine how native and non-native species
Native and non-native species (CH)			compete with green sturgeon for habitat.
	High	Medium	RP7a (Priority: 3): Conduct research to determine predation by native and non-native
Non-native and Native species (P)			species and potential impact on sDPS recovery.

3b. Sacramento River Basin	Threat Ranking	Identified recovery action
Specific Threats (Threat Category)	Adults/ Subadults	
Impoundments (BM)	High	RA1a (Priority 2): Provide upstream passage in the Feather River at the boulder weir located at Sunset Pumps. RA1c (Priority 2): Provide upstream passage at Daguerre Point Dam in the Yuba River. RA1f (Priority 2): Provide volitional upstream passage for green sturgeon at the Anderson-Cottonwood Irrigation District (ACID) Dam if a spawning habitat suitability study indicates that suitable upstream habitat is currently present or if upstream habitat is expected to become suitable in the foreseeable future.
Bypasses (BM)	Medium	RA1b (Priority 2): Until the Fremont Weir (Yolo bypass) and Tisdale Weir (Sutter bypass) are improved structurally to reduce stranding and to provide passage, ensure that any stranded green sturgeon are immediately relocated to the Sacramento river. RA1d (Priority 2): Construct structures that will provide volitional passage for upstream migrating adults at Fremont and Tisdale weirs.
Impoundments (AWT)	Medium	RA2a (Priority 2): Modify operations or facilities in the Oroville-Thermalito Complex to maintain suitable water temperatures and flows for spawning and recruitment throughout the sDPS spawning and rearing period in the Feather River. RA2b (Priority 2): Develop temperature and flow targets in accessible spawning, incubation, and rearing habitat through long-term monitoring of spawning, larvae, and juvenile distribution and recruitment. RA2c (Priority: 2): Assess temperature and flow in the Yuba River based on suitable conditions for green sturgeon production in the Sacramento and Feather rivers. If necessary, study the feasibility of modifying water operations on the Yuba River to support spawning and recruitment.
Sacramento River temperature management (AWT)	Medium	RA2b (Priority 2): Develop temperature and flow targets in accessible spawning, incubation, and rearing habitat through long-term monitoring of spawning, larvae, and juvenile distribution and recruitment.

Impoundments (AWF)	Medium	RA2b (Priority 2): Develop temperature and flow targets in accessible spawning, incubation, and rearing habitat through long-term monitoring of spawning, larvae, and juvenile distribution and recruitment. RA2c (Priority: 2): Assess temperature and flow in the Yuba River based on suitable conditions for green sturgeon production in the Sacramento and Feather rivers. If necessary, study the feasibility of modifying water operations on the Yuba River to support spawning and recruitment.
	Medium	RA4a (Priority: 2): Reduce poaching in the Sacramento, Feather, and Yuba rivers and when the weirs overtop at the Yolo and Sutter bypasses through increased enforcement presence or improved relocation methods. RP4a (Priority: 2): Conduct research to estimate the annual level of mortality of sDPS green
Poaching (T)	***	sturgeon from poaching.
Point and Non-point source contaminants (C)	High	RA5a (Priority: 2): Improve compliance and implementation of Best Management Practices (BMPs) to reduce input of point and non-point source contaminants within the Sacramento River Basin and San Francisco Bay Delta Estuary. RP5a (Priority: 2): Conduct research to identify contaminants and contaminant concentrations in all life stages of green sturgeon and their prey base. RP5b (Priority: 2): Conduct research to determine the toxicity of identified contaminants on green sturgeon (e.g., physiologically) and their prey base.
Global climate change (AWT)	High	RA6a (Priority 2): Forecast changes in temperatures in accessible spawning and rearing habitat in the Sacramento, Feather, and Yuba rivers for the next century. Use available lab-based tolerances and optima from nDPS as well as sDPS field data to assess the viability of spawning and rearing habitat over forecasted temperature change.
Non-point source sediment (DM)	High	RA8a (Priority: 3): Improve compliance and implementation of BMPs to reduce input of non-point source sediment within the upper Sacramento River Basin. RP8a (Priority: 2): Conduct research to evaluate sDPS spawning substrate suitability in the Sacramento, Feather, and Yuba rivers.

3c. San Francisco Bay Delta Estuary	Threat Ranking	Threat Ranking	Identified recovery action
Specific Threats (Threat Category)	Juveniles	Adults/ Subadults	
In-water Structures (BM)	Low	Low	RA1e (Priority 2): Assess the feasibility of Sacramento Deep Water Ship Channel lock operation during the green sturgeon upstream migration period. RP1a (Priority 3): Conduct research to assess migration of green sturgeon in the Sacramento Deep Water Ship Channel and Port of Sacramento (i.e., upstream locks). RP1b (Priority 3): Conduct research to determine the effects on green sturgeon migration from the operations of the Delta Cross Channel gates.
Impoundments (AWF)	Very High	High	RA2b (Priority 2): Develop temperature and flow targets in accessible spawning, incubation, and rearing habitat through long-term monitoring of spawning, larvae, and juvenile distribution and recruitment.
Upstream Diversions (AWF)	High	High	RA2b (Priority 2): Develop temperature and flow targets in accessible spawning, incubation, and rearing habitat through long-term monitoring of spawning, larvae, and juvenile distribution and recruitment.
Channel Control Structures (AWF)	Very High	Very High	RA2b (Priority 2): Develop temperature and flow targets in accessible spawning, incubation, and rearing habitat through long-term monitoring of spawning, larvae, and juvenile distribution and recruitment. RP2a (Priority 2): Evaluate the effects of habitat modification and/or restoration (e.g., levee alteration, channel reconnection, floodplain connectivity measures) on green sturgeon recruitment and growth.
Entrainment at Water Diversion (TO)	Low	Low	RA3a (Priority 2): Identify current and proposed water diversions posing significant risk to green sturgeon. RA3b (Priority: 2): Develop operations and/or screening guidelines. RA3c (Priority 2): Apply operations or screening guidelines to diversions in the mainstem Sacramento, Feather, and Yuba rivers or San Francisco Bay Delta Estuary such that early life stage entrainment is below a level that limits juvenile recruitment. RP3a (Priority: 3): Conduct research to determine the impacts of hydrokinetic facilities, especially those using turbines.

Non-point Source Contaminants (C, APB)	High	Medium	RA5a (Priority: 2): Improve compliance and implementation of Best Management Practices (BMPs) to reduce input of point and non-point source contaminants within the Sacramento River Basin and San Francisco Bay Delta Estuary. RP5a (Priority: 2): Conduct research to identify contaminants and contaminant concentrations in all life stages of green sturgeon and their prey base. RP5b (Priority: 2): Conduct research to determine the toxicity of identified contaminants on green sturgeon (e.g., physiologically) and their prey base. RP6c (Priority: 3): Conduct research to gain a better understanding of the prey base of all life stages of green sturgeon and potential effect of non-native species and climate change.
Marine Mammals (P)	Medium	High	RA7a (Priority: 3): Develop actions to reduce predation on sDPS green sturgeon in areas where high rates of predation occur based on an evaluation of the severity of marine mammal predation on sDPS green sturgeon.
Native and Non-native Species (CH)	Medium		RP6a (Priority: 3): Conduct research to determine how native and non-native species compete with green sturgeon for habitat.
Global Climate Change (APB)	High	High	RP6c (Priority: 3): Conduct research to gain a better understanding of the prey base of all life stages of green sturgeon and potential effect of non-native species and climate change.
Non-native Species (APB)	Medium	Medium	RP6c (Priority: 3): Conduct research to gain a better understanding of the prey base of all life stages of green sturgeon and potential effect of non-native species and climate change.
Native Species (P)	High	High	RP7a (Priority: 3): Conduct research to determine predation by native and non-native species and potential impact on sDPS recovery.
Non-native Species (P)	High	Medium	RP7a (Priority: 3): Conduct research to determine predation by native and non-native species and potential impact on sDPS recovery.

3d. Coastal Bay & Estuaries	Threat Ranking	Identified recovery action
Specific Threats (Threat Category)	Adults/ Subadults	
Global Climate Change (AWT)	Very High	RA6b (Priority 2): Forecast temperature changes in CBE and NM habitats and potential response of the sDPS.
Marine Mammals (P)	High	RA7a (Priority: 3): Develop actions to reduce predation on sDPS green sturgeon in areas where high rates of predation occur based on an evaluation of the severity of marine mammal predation on sDPS green sturgeon.
Impoundments (AWF, AWT)	High	RP2b (Priority 3): Determine the effects of water management on green sturgeon habitat in the CBEs and consequent effects, if any, on individual growth and survival.
Impoundments (AT, AS)	High	RP8b (Priority 3): Conduct research on the effects of turbidity and sediment load changes on green sturgeon habitat in the CBEs and consequent effects, if any, on individual growth and survival.
Hydrokinetic project entrainment (TO)	Low	RP3a (Priority: 3): Conduct research to determine the impacts of hydrokinetic facilities, especially those using turbines.
Fisheries (T)	Medium	RA4b (Priority 2): Implement measures to reduce fisheries bycatch of green sturgeon in commercial and recreational fisheries and complete Fishery Management and Evaluation Plans for state fisheries encountering sDPS green sturgeon. RP4b (Priority: 2): Conduct research to develop an estimate of green sturgeon immediate and post-release mortality and sub-lethal effects from incidental capture in fisheries (e.g., gillnet, hook and line fisheries (CBE); coastal trawl fisheries (NM).
Point-source Contaminants (C)	Medium	RP5a (Priority: 2): Conduct research to identify contaminants and contaminant concentrations in all life stages of green sturgeon and their prey base. RP5b (Priority: 2): Conduct research to determine the toxicity of identified contaminants on green sturgeon (e.g., physiologically) and their prey base.
Non-native Species (APB)	Very High	RP6c (Priority: 3): Conduct research to gain a better understanding of the prey base of all life stages of green sturgeon and potential effect of non-native species and climate change.
Global Climate Change (APB)	High	RP6c (Priority: 3): Conduct research to gain a better understanding of the prey base of all life stages of green sturgeon and potential effect of non-native species and climate change.
Non-native Species (LWF)	High	RP6c (Priority: 3): Conduct research to gain a better understanding of the prey base of all life stages of green sturgeon and potential effect of non-native species and climate change.
Water Quality (BM)	High	RP6b (Priority: 3): Conduct research to determine the effect of water quality, including anoxic conditions, on habitat use by green sturgeon.
Native & non-native Species (CH)	High	RP6a (Priority: 3): Conduct research to determine how native and non-native species compete with green sturgeon for habitat.
Native Species (P)	High	RP7a (Priority: 3): Conduct research to determine predation by native and non-native species and potential impact on sDPS recovery.
Oil and Chemical Spills (C)	High	RA9a (Priority 3): Assess efficacy of oil and chemical spill response plans in the sDPS range in minimizing potential adverse effects to green sturgeon and develop updated plans as necessary.

3e. Nearshore Marine	Threat Ranking	
Specific Threats (Threat Category)	Adults/ Subadults	Identified recovery action
Global climate change (AWT)	High	RA6b (Priority 2): Forecast temperature changes in CBE and NM habitats and potential response of the sDPS.
Water quality, Non-native species (D)	High	RP9a (Priority 3) Include condition/health study in long-term green sturgeon monitoring to determine potential risk of disease to the sDPS.
Hydrokinetic project entrainment (TO)	Low	RP3a (Priority: 3): Conduct research to determine the impacts of hydrokinetic facilities, especially those using turbines.
Fisheries (TO)	Medium	RA4b (Priority 2): Implement measures to reduce fisheries bycatch of green sturgeon in commercial and recreational fisheries and complete Fishery Management and Evaluation Plans for state fisheries encountering sDPS green sturgeon. RP4b (Priority: 2): Conduct research to develop an estimate of green sturgeon immediate and post-release mortality and sub-lethal effects from incidental capture in fisheries (e.g., gillnet, hook and line fisheries (CBE); coastal trawl fisheries (NM)).
Native and non-native species (CH)	High	RP6a (Priority: 3): Conduct research to determine how native and non-native species compete with green sturgeon for habitat.
Non-native species (APB)	Very High	RP6c (Priority: 3): Conduct research to gain a better understanding of the prey base of all life stages of green sturgeon and potential effect of non-native species and climate change.
Global climate change (APB)	High	RP6c (Priority: 3): Conduct research to gain a better understanding of the prey base of all life stages of green sturgeon and potential effect of non-native species and climate change.

Schedule

The schedule for implementing the actions in this recovery plan will depend on many factors such as staffing and funding. Implementation of recovery plans for other listed species may also provide an indirect benefit to the sDPS and affect the timing of recovery. Upon approval of this recovery plan, the following activities should be implemented, as guided by the recovery actions and research priorities described in Chapter 4. These programs should be flexible to incorporate new information as it becomes available.

1) Implementing recovery actions addressing passage, temperature and flow, entrainment, and poaching.

2) Developing the following:

- a) Research plan to fill data gaps regarding threats limiting green sturgeon recovery, beginning with the research-oriented recovery actions and the research priorities identified here:
- b) Monitoring plan to assess the progress of recovery actions and the attainment of demographic and threat-based recovery criteria. Monitoring plan priorities are discussed later in this document. An overview of current and historical sDPS green sturgeon monitoring and research, including recommendations for potential studies tracking demographic recovery criteria, is provided in Heublein et al. (2017b);
- c) Education, outreach, and stakeholder engagement program to facilitate awareness and support and secure funding for implementing this recovery plan. Recovery will require working together with a diverse array of stakeholders, including Federal, state, and local agencies, non-profit organizations, and Tribes, to carry out the recovery actions outlined in this plan. The public will need to be engaged by raising their awareness of green sturgeon conservation needs and protections.
- 3) Implementing remaining recovery actions and research priorities not implemented in 1 and 2 above.

Based on results from implementation, NMFS may refine the recovery criteria or revise or reprioritize recovery actions. For example, if indices of recruitment to the juvenile life stage do not show a net positive trend within 15 years after restoring adequate habitat in the Sacramento, Feather, and Yuba rivers, then additional spawning and rearing habitat may be needed elsewhere or other activities that increase juvenile productivity may be needed. Watersheds that might have once provided spawning habitat based on historical conditions (i.e., Bear River, American River, and Russian River) could be considered. Assessments of these rivers would first need to be conducted to determine if they contain suitable spawning/rearing habitat or the geomorphic conditions needed to create that habitat. While sDPS currently utilize the lower San Joaquin River, this river is not a main focus of the recovery plan due to the lack of historical records indicating that the sDPS once spawned in the system. An increase in sDPS reports or evidence of spawning migratory behavior in the San Joaquin River, particularly in higher river reaches, would merit consideration of establishment of a spawning population as a recovery goal.

Chapter IV. Recovery Program

This chapter presents prioritized recovery actions for the threats that limit recovery, with a focus on threats ranked as High or Very High. If the recovery criteria have not been met after implementing recovery actions in this plan, these threats may be revisited. Since research is needed to inform many recovery actions, a research plan should be developed during the initial phase of implementation. The supporting programs of monitoring and outreach should also be developed during the initial phase.

The following outlines the 20 recommended recovery actions and 16 research priorities. The first 17 recovery actions, classified into the four categories of passage, flow and temperature, entrainment, take, contaminants and habitat and climate change are assigned priority 2; they represent the most significant actions necessary to recover the sDPS. The remaining three priority 3 recovery actions are less of a priority given their likely impact on recovery. Associated research priorities are described within each category for ease of understanding and because research should be implemented immediately. That said, the listing of research priorities sequentially does not confer prioritization. It is also recognized that the research priorities will not likely be accomplished along with the recovery actions. Research with potentially high management or recovery value is given a priority of 2. Threat categories, areas, and life stages are given in the headings before the actions and research are described. The subsequent sections detailing monitoring and outreach are also necessary components of this plan. Priority rankings have also been given to actions within these sections.

Addresses Listing Factor A and D - Habitat Destruction, Modification, or Curtailment of Habitat or Range and Inadequacy of Existing Regulatory Mechanisms

Barriers to Migration (SRB, SFBDE adults/subadults)

Recovery Action 1a (Priority 2) Provide upstream passage in the Feather River at the boulder weir located at Sunset Pumps.

There are several potential solutions available to address the passage barrier on the Feather River at Sunset Pumps' boulder weir. If more water can be diverted from the Thermalito Afterbay, then water may not need to be diverted at Sunset Pumps and the boulder weir could be removed. Alternatively, a fish way or low-flow gradient system similar to the one located near the Glenn Colusa Irrigation District's water diversion intake on the Sacramento River near Hamilton City could be constructed in order to provide both upstream and downstream passage of green sturgeon at the boulder weir. If none of these potential solutions are implemented, then research is needed to better determine the minimum flow required for the sDPS to pass at this site.

Recovery Action 1b (Priority: 2) Until the Fremont Weir (Yolo bypass) and Tisdale Weir (Sutter bypass) are improved structurally to reduce stranding and to provide passage, ensure that any stranded green sturgeon are immediately relocated to the Sacramento River.

Efforts are needed to reduce stranding time and fish should continue to be relocated from the bypasses into the Sacramento River until the weirs are improved structurally to provide passage.

Recovery Action 1c (**Priority: 2**) Provide upstream passage at Daguerre Point Dam in the Yuba River.

Volitional fish passage at Daguerre Point Dam is the preferred approach for restoring access to historical green sturgeon habitat and establishing an additional spawning location in the Yuba River watershed. Although modification may meet this standard, there are no current examples of a functioning adult green sturgeon passage structure. Dam removal is the most preferred approach because it provides unimpeded passage for adult sturgeon as well as numerous aquatic species, best restores the natural processes of the river ecosystem, and thus substantially contributes to their recovery. It is recognized that habitat improvements may need to be made once sturgeon passage is addressed at Daguerre Point Dam, the specifics of which will need to be determined after the response of the sDPS to passage improvement or restoration is evaluated.

Recovery Action 1d (Priority: 2) Construct a structure that will provide volitional passage for upstream migrating adults at Fremont and Tisdale Weirs.

The United States Bureau of Reclamation (USBR) and the California Department of Water Resources (CDWR) have proposed a plan to address this issue in the Yolo bypass (USBR and CDWR 2012). Plans should be developed and implemented to address this issue at the Sutter bypass as well. Once these major structural changes are made, additional changes may be needed downstream of the weirs and throughout the bypasses to address features such as scour pits and ponds if green sturgeon strand in these areas when flows recede after flooding.

Recovery Action 1e (**Priority: 2**) Assess the feasibility of Sacramento Deep Water Ship Channel lock operation during the green sturgeon upstream migration period.

Intermittent opening of the locks during the green sturgeon spawning migration may address potential passage impediment. While presently available information does not show that green sturgeon are impacted by the Deep Water Ship Chanel, this may be an artefact of limitations in tagging, receiver arrays, or data analysis. Operation of the lock will also improve habitat connectivity for multiple species.

Recovery Action 1f (Priority: 2) Provide volitional upstream passage for green sturgeon at the Anderson-Cottonwood Irrigation District (ACID) Dam if a spawning habitat suitability study indicates that suitable upstream habitat is currently present or if upstream habitat is expected to become suitable in the foreseeable future.

A habitat assessment, using parameters from field and lab-based literature and modeling exercises should be undertaken to assess current habitat suitability and future suitability given climate change. If the sDPS is not determined as moving forward towards recovery after other recovery actions are implemented, and habitat above ACID Dam is deemed unsuitable because

of cold-water releases, water management alterations providing suitable habitat for the sDPS between ACID and Keswick dams should be evaluated.

Research Priority 1a (Priority: 3) Conduct research to assess migration of green sturgeon in the Sacramento Deep Water Ship Channel and Port of Sacramento (i.e., upstream locks). **Research Priority 1b (Priority: 3)** Conduct research to determine the effects on green sturgeon migration from the operations of the Delta Cross Channel gates.

New research and/or analysis of telemetry data is needed to understand if these structures prevent or delay passage of adult green sturgeon or have a potential effect on juvenile migration and rearing habitat accessibility.

Addresses Listing Factor A and D - Habitat Destruction, Modification, or Curtailment of Habitat or Range and Inadequacy of Existing Regulatory Mechanisms

Altered Water Flow, Altered Water Temperature (SRB eggs, larvae/juveniles, adults/subadults; SFBDE juveniles, adults/subadults)

Altered Water Flow, Altered Water Temperature, Altered Turbidity, Altered Sediment (CBE adults/subadults) (RP2b only)

Recovery Action 2a (Priority: 2) Modify operations or facilities in the Oroville-Thermalito Complex to maintain suitable water temperatures and flows for spawning and recruitment throughout the sDPS spawning and rearing period in the Feather River.

Evaluation of water operations needed to provide water temperatures and flows suitable for sDPS reproduction while also serving agriculture and hydropower is a necessary first step. One possible method to lower the water temperature in the Feather River would be to increase cold water releases from the Thermalito Diversion Pool (directly downstream of Oroville Dam) into the Feather River. Increasing irrigation diversions directly from the Thermalito Afterbay would further reduce the amount of warm water entering the Feather River at the Thermalito Afterbay Outlet. Other solutions may be more optimal and a core focus of efforts to achieve this action should analyze trade-offs.

Recovery Action 2b (Priority: 2) Develop temperature and flow targets in accessible spawning, incubation, and rearing habitat through long-term monitoring of spawning, larvae, and juvenile distribution and recruitment.

This recovery action addresses the management of impoundments, water diversions, and temperature control in the SRB. The recovery action would require use of information from long-term monitoring of the sDPS to determine flow and temperature targets rather than relying on laboratory studies and studies of surrogate species.

Recovery Action 2c (Priority: 2) Assess temperature and flow in the Yuba River based on suitable conditions for green sturgeon production in the Sacramento and Feather rivers. If necessary, study the feasibility of modifying water operations on the Yuba River to support spawning and recruitment.

1818 1819

1820

1821 1822

1823

Investigation into inter-annual green sturgeon spawning success on the Feather River and downstream spawning range of the Sacramento River may identify temperature and flow thresholds associated with successful green sturgeon spawning. These potential flow and temperature thresholds could then be used to evaluate existing water operations on the Yuba River and the need for modifying water operations or providing passage into upstream habitat.

1824 1825

> Research Priority 2a (Priority 2) Evaluate the effects of habitat modification and/or restoration (e.g., levee alteration, channel reconnection, floodplain connectivity measures) on green sturgeon recruitment and growth.

Research Priority 2b (Priority 3) Determine the effects of water management on green sturgeon habitat in the CBEs and consequent effects, if any, on individual growth and survival.

1826

1827 1828

1829

1830

1831

1832

1833

1834

The population (i.e., recruitment) and individual (i.e., growth) impacts of current channel margin, wetland, and floodplain modification projects in the SFBDE should be evaluated. Options for wetland and floodplain restoration should be explored to restore beneficial flow and turbidity characteristics in SFBDE. Research priorities regarding temperature and flow aim to understand how current in-water projects and water management practices impact the sDPS and refine future recovery actions. In the CBE, particularly the Columbia River estuary, testable hypotheses are needed that link changes in habitat through water management (e.g., changes in flow, temperature, turbidity, and sediment load) to growth and survival of sDPS green sturgeon.

1835 1836 1837

Addresses Listing Factor D and E – Inadequacy of Existing Regulatory Mechanisms and Other Factors

1838 1839 1840

Take (SRB larvae/juveniles, SFBDE juveniles for 3a, 3b, 3c and RP 3a; SFBDE juveniles, adults/subadults, CBE, NM for RP3a)

1841 1842

> **Recovery Action 3a (Priority: 2)** Identify current and proposed water diversions posing significant risk to green sturgeon.

1843

1844

Recovery Action 3b (Priority: 2) Develop operations and/or screening guidelines.

1845

Recovery Action 3c (Priority: 2) Apply operations or screening guidelines to diversions in the mainstem Sacramento, Feather, and Yuba rivers or San Francisco Bay Delta Estuary such that early life stage entrainment is below a level that limits juvenile recruitment.

Identifying the highest risk diversions to sDPS based on combined field and laboratory studies,

1846

1847 1848

developing operation and/or screening criteria, and finally applying these criteria to highest risk diversions in the Sacramento, Feather, and Yuba rivers and SFBDE will reduce loss of individual 1849

	S fish through entrainment. This will require monitoring and population modeling to rmine a potential quantitative level of entrainment that limits juvenile recruitment.
	search Priority 3a (Priority: 3) Conduct research to determine the impacts of drokinetic facilities, especially those using turbines.
hydr	research priority concerns conducting new research on the risks posed by potential okinetic facilities, particularly the impact of facilities using turbines. Such research we recovery actions and permitting decisions.
	resses Listing Factor B and D – Overutilization for Recreational, Commercial, Scien ducational Purposes and Inadequacy of Existing Regulatory Mechanisms
	Take (SRB, SFBDE adults/subadults for 4a, RP 4a; CBE, NM for RP4b)
riv	covery Action 4a (Priority: 2) Reduce poaching in the Sacramento, Feather, and Yubers and when the weirs overtop at the Yolo and Sutter bypasses through increased forcement presence or improved relocation methods.
	recovery action aims to reduce poaching, particularly when sDPS green sturgeon are ided in the bypasses.
stu Eva Re mo Re stu	covery Action 4b (Priority 2): Implement measures to reduce fisheries bycatch of green green in commercial and recreational fisheries and complete Fishery Management and aluation Plans for state fisheries encountering sDPS green sturgeon. search Priority 4a (Priority: 2) Conduct research to estimate the annual level of ortality of sDPS green sturgeon from poaching. search Priority 4b (Priority: 2) Conduct research to develop an estimate of green regeon immediate and post-release mortality and sub-lethal effects from incidental capture fisheries (e.g., gillnet, hook and line fisheries (CBE); coastal trawl fisheries (NM)).
mini sturg reco pote	recovery action aims to increase knowledge of the impacts of fisheries bycatch and mize take of sDPS due to incidental mortality. Completion of FMEPs will ensure that geon bycatch in state fisheries will not significantly reduce the likelihood of survival or very of the sDPS (75 FR 30714, June 6, 2010). The research priorities here are of ntially high management and recovery value in estimating poaching levels and reducing the mortality in fisheries.
	resses Listing Factor A and D - Habitat Destruction, Modification, or Curtailment of itat or Range and Inadequacy of Existing Regulatory Mechanisms
	Altered Prey Base, Contaminants (SRB, SFBDE all life stages, CBE for RP5a, RP5b)

Recovery Action 5a (Priority: 2) Improve compliance and implementation of Best Management Practices (BMPs) to reduce input of point and non-point source contaminants within the Sacramento River Basin and San Francisco Bay Delta Estuary.

Best Management Practices (BMPs) are measures either self-imposed or mandated by government (e.g., federal, state, county, city) to reduce environmental impacts of activities such as wastewater treatment, agriculture, logging, mining, and manufacturing. In this plan, the BMPs referenced primarily involve water quality. For this recovery action, BMPs that reduce contaminants in wastewater, stormwater, and agricultural effluent that enter the Central Valley Rivers and SFBDE should be improved with respect to compliance and implementation. Enhancing treatment or adding riparian buffers could be a means of reducing contaminant exposure to all life stages of sDPS green sturgeon.

Research Priority 5a (Priority: 2) Conduct research to identify contaminants and contaminant concentrations in all life stages of green sturgeon and their prey base.

Research Priority 5b (Priority: 2) Conduct research to determine the toxicity of identified contaminants on green sturgeon (e.g., physiologically) and their prey base.

These research priorities aim to better specify the contaminants posing a risk to the sDPS and its prey base so as to refine the recovery actions. The research has the potential to impact recovery criteria and actions into the future and should include investigation of chemicals used in CBE environments to control burrowing shrimp.

 $Addresses\ Listing\ Factor\ A\ -\ Habitat\ Destruction,\ Modification,\ or\ Curtailment\ of\ Habitat\ or\ Range$

Altered Water Temperature (SFDBE all life stages for 6a; CBE, NM for 6b), Altered Prey Base (SRB larvae/juveniles, SFBDE for all lifestages, CBE, NM for RP6c), Barriers to Migration (CBE for RP6b), Loss of Wetland Function (CBE for RP6c)

Addresses Listing Factor E – Other Factors

 Competition for Habitat (SRB eggs, larvae/juvenile, SFBDE juveniles, CBE, NM for RP6a)

Recovery Action 6a (Priority: 2) Forecast changes in temperatures in accessible spawning and rearing habitat in the Sacramento, Feather, and Yuba rivers for the next century. Use available lab-based tolerances and optima from nDPS as well as sDPS field data to assess the viability of spawning and rearing habitat over forecasted temperature change.

Recovery Action 6b (Priority: 2) Forecast temperature changes in CBE and NM habitats for the next century and potential response of the sDPS.

. . . .

nati Res qua Res pre	search Priority 6a (Priority: 3) Conduct research to determine how native and non- ve species compete with green sturgeon for habitat. search Priority 6b (Priority: 3) Conduct research to determine the effect of water lity, including anoxic conditions, on habitat use of green sturgeon. search Priority 6c (Priority: 3) Conduct research to gain a better understanding of the sy base of all life stages of green sturgeon and potential effect of non-native species and mate change.
	arch on the sDPS prey base and the impact of non-native species and climate change a water quality impacts migration would inform recovery efforts in the future.
Addr	esses Listing Factor C – Disease and Predation
	Predation (SFBDE all lifestages, CBE for 7a; SRB eggs, larvae/juveniles, SFBD CBE for RP7a)
stuı	covery Action 7a (Priority: 3) Develop actions to reduce predation on sDPS green regeon in areas where high rates of predation occur based on an evaluation of the severinarine mammal predation on sDPS green sturgeon.
	search Priority 7a (Priority: 3) Conduct research to determine predation by native an anative species and potential impact on sDPS recovery.
non An e	<u> </u>
non An e woul <i>Addr</i>	valuation of the severity of marine mammal and native and non-native species predation
non An e woul	valuation of the severity of marine mammal and native and non-native species predation detect recovery efforts in the future. esses Listing Factor A and D - Habitat Destruction, Modification, or Curtailment of

1947

1948

1949

the creation of riparian buffers, use of "greener" bank stabilization technologies, improving

timber harvest practices, such as replanting following fires, and improving road building

practices on both public and private land, should result in reducing sediment runoff.

Research Priority 8a (Priority: 2) Conduct research to evaluate sDPS spawning substrate suitability in the Sacramento, Feather, and Yuba rivers.

Research Priority 8b (**Priority 3**): Conduct research on the effects of changes in turbidity and sediment load on green sturgeon habitat in the CBEs and consequent effects, if any on individual growth and survival.

These research priorities aim to understand how sediment load is impacting the sDPS in terms of habitat in the SRB and CBEs.

Addresses Listing Factor A and D - Habitat Destruction, Modification, or Curtailment of Habitat or Range and Inadequacy of Existing Regulatory Mechanisms

Contaminants (Oil and Chemical Spills) (CBE)

Recovery Action 9a (Priority: 3) Assess efficacy of oil and chemical spill response plans in the sDPS range in minimizing potential adverse effects to green sturgeon and develop updated plans as necessary.

An assessment of oil and chemical response plans is needed to assess whether specific measures should be incorporated to minimize potential adverse effects to the sDPS. Should additional measures be necessary, plans should be updated.

Addresses Listing Factor C - Disease and Predation

Disease (NM)

Research Priority 9a (Priority: 3) Include condition/health study in long-term green sturgeon monitoring to determine potential risk of disease to the sDPS.

Disease transmittal from native and non-native species, release of diseased fish from hatcheries, and reduced immunity from exposure to poor water quality, such as dead zones, are all potential impacts of this threat, and monitoring would better determine the risk posed.

Supporting Program - Monitoring

During the initial phase of recovery plan implementation, the three supporting programs of Research, Monitoring, and Outreach/Education will need to be developed. The Research program should focus on the priorities identified above. Monitoring activities should be initiated immediately, or be continued if they are already in place, in order to provide baseline information and to determine progress toward delisting. A great deal of information regarding current monitoring schemes in the SRB and SFBDE can be found in Heublein et al. (2017a and 2017b). Below, monitoring schemes are only briefly described as the specifics of how

monitoring may be conducted may be at the discretion of the research or dependent upon the scale of funding.

Monitoring Priority 1 (Priority: 2) Monitor the annual abundance of sDPS green sturgeon spawning adults in the Sacramento, Feather, and Yuba rivers. Assessments of the number of green sturgeon spawning in the SRB are currently conducted each spring/summer by NMFS and CDFW and should continue and possibly be expanded. Monitoring programs should be altered to allow identification of variations in run timing (e.g., assessing whether spring and fall runs exist) if an analysis of existing telemetry data proves inadequate to address this.

Monitoring Priority 2 (Priority: 2) Monitor trends in the annual production of larval sDPS green sturgeon from the Sacramento, Feather, and Yuba rivers. In order to determine if green sturgeon are successfully reproducing in the Sacramento, Feather, and Yuba rivers, annual surveys to determine the production of larvae should continue. Surveys will need to change to focus on new habitat areas as they are opened up via recovery actions. These surveys need to be standardized to the extent that a net increase in larval production and progress towards this recovery criterion can be assessed.

Monitoring Priority 3 (Priority: 2) *Monitor trends in the annual production and habitat use of juvenile sDPS green sturgeon in the SRB and SFBDE.*

Monitoring Priority 4 (Priority: 2) *Monitor the population age structure (size classes) of sDPS green sturgeon once every five years.* Every five years, adult and subadult green sturgeon should be sampled from coastal bays and estuaries in order to determine if size classes are proportionately represented.

Monitoring Priority 5 (Priority: 2) Assess genetic diversity of spawning and juvenile sDPS green sturgeon annually, if possible, or for at least three consecutive years each ten-year period. Develop a system to assess effective population size of sDPS spawning adults. A tissue sample should be collected from all adult and juvenile green sturgeon collected during research studies in the SRB for genetic analysis to facilitate the diversity and effective population size analysis.

Monitoring Priority 6 (Priority: 3) *Use telemetry to monitor sDPS use of estuaries and coastal environments.* Monitoring programs should be designed to provide a better understanding of fine-scale habitat use in estuaries given that such information is needed in analyzing the impacts of different estuarine and nearshore projects (e.g., aquaculture (e.g., in Humboldt Bay), dredging (e.g., in the Columbia River and Umpqua estuary, Tillamook, Coos, and Nehalem Bay)) on the sDPS and clarify in-water work windows and best management practices across estuaries. In addition, monitoring the Eel and Klamath River estuaries should be considered given their potential use by the sDPS. Monitoring programs should be sensitive enough to provide the information needed to eventually detect behavioral differences and shifts in habitat use and migration patterns that may occur with climate change.

Monitoring Priority 7 (Priority: 2) Work cooperatively with fisheries that regularly encounter the sDPS to utilize these encounters as a source of monitoring data on recovery. Past fisheries

data should also be analyzed to understand whether trend data can be assessed and, if necessary, how/if monitoring of fisheries could be changed to better gather data on the sDPS.

Monitoring Priority 8 (Priority: 3) *Implement strategies in state, federal, and tribal fisheries to monitor and reduce the take of green sturgeon in fisheries.*

Monitoring Priority 9 (Priority: 2) Long-term monitoring of contaminants levels in adults is implemented and compared to inter-annual spawning and recruitment to understand potential relationships between contaminant levels, reproduction, and recruitment.

Supporting Programs – Education and Outreach

Education and outreach efforts should focus on user groups that may encounter green sturgeon and those that may be impacted by or could facilitate management practices that assist in the recovery of sDPS green sturgeon. As water use in the Central Valley requires balancing competing needs, outreach and education efforts targeting user groups and management agencies could facilitate an understanding of the needs of sDPS green sturgeon. A presentation of the recovery plan aims, objectives, criteria and actions should be given to user groups and management agencies. Outreach efforts that focus on fishermen that may encounter the sDPS across its range should provide information on sDPS fishing regulations and the potential problems of post-release mortality and poaching. School groups should also be a target for outreach and education given the unique attributes of green sturgeon and the vehicle they provide for talking about environmental issues such as water availability, habitat modification and drought.

The recovery plan presented here aims to restore habitat, reduce mortality and address the major threats identified to facilitate the recovery of the sDPS. If after implementing the 19 recovery actions described above, the demographic recovery criteria have not been met, additional actions will need to be taken. Given that it will potentially take two decades to implement the above actions and meet demographic criteria, NMFS anticipates that a greater understanding of the factors affecting this species will be known in the future and thus recovery actions may be refined moving forward.

Implementation Schedule & Costs

Implementation of the plan in terms of action duration, partnering agencies and estimated costs is outlined in Table 4. Although candidate agencies for completing individual recovery actions have been identified based on authority, responsibility, and expertise, the listing of a partnering agency does not require the party to implement the action or to secure funding for implementing the action, as recovery actions are discretionary. Participating parties will benefit by being able to show in any funding request that specific work is for a recovery action that has been identified in an approved recovery plan. Section 7(a)(1) of the ESA directs all Federal agencies to use their authorities in furtherance of the purposes of the ESA, in this case by specifically addressing recovery actions for which they have been identified as a responsible party.

Implementation of recovery actions will require collaboration among many entities, including NMFS, other Federal agencies, and state and local agencies, as detailed in Table 4. As most recovery actions focus on California's Central Valley, staff from the NMFS' West Coast Region will likely have the biggest role in overseeing implementation of this plan. Collaboration between NMFS and other federal (e.g., USBR, USFWS) and state agencies (e.g., CDFW and CDWR) will be imperative.

The estimated total cost of the recovery plan over 20 years is \$236 million dollars, including actions, research, monitoring and education and outreach. Most actions should be scheduled to take place in the first five to ten years. Many of the most-costly recovery actions (e.g., barrier removal, increased enforcement, addressing entrainment at diversions) have multi-species benefits and may be covered under recovery efforts for other species. For example, the recovery plan for listed Central Valley salmonids (NMFS 2014) includes recovery actions designed to improve watershed-wide processes that will likely benefit sDPS green sturgeon by restoring natural ecosystem functions. Specific actions to improve Delta habitat, remove barriers, and reduce entrainment could aid in the recovery of the sDPS and reduce the sDPS recovery plan cost by \$17 million.

It is anticipated that the recovery of sDPS green sturgeon is likely to be a long process. Restoring habitat by providing adequate water flow and temperature and addressing migration barriers is likely to take ten years or more. That said, interim measures will be and already being taken to facilitate green sturgeon recovery. Due to green sturgeon's slow maturation and low recruitment rate, increases in abundance may take between three to four generations following an improvement of habitat conditions. Given a generation time for sDPS green sturgeon of approximately 22 years, a substantial increase in adult abundance in response to implemented habitat-based recovery actions may not be observed for 66-88 years. Funds will thus likely be needed to monitor adult abundance after the first 20 years, for a total additional cost of \$25-40 million.

Table 4. Action duration, partnering agencies and estimated costs of the Southern DPS green sturgeon recovery plan. Costs were estimated through research on costed activities currently proposed that are the same or similar to those outlined.

	Threat		D A C		D		Estimat		ear Costs (t	housands	Total Cost (thousands
Identifier	Area	Addressed	Recovery Action	Priority	Recovery Partners	Duration	FY1-5	FY6- 10	FY11- 15	FY16- 20	of dollars) FY1-FY20
Recovery Action 1a	SRB	Barriers to Migration	Provide upstream passage in the Feather River at the boulder weir located at Sunset Pumps.	2	CDWR, NMFS, other state and federal agencies	5	17,000	0	0	0	17,000
Recovery Action 1b	SRB	Barriers to Migration	Until the Fremont Weir (Yolo bypass) and Tisdale Weir (Sutter bypass) are improved structurally to reduce stranding and to provide passage, ensure that any stranded green sturgeon are immediately relocated to the Sacramento river.	2	CDFW, other state and federal agencies	10	500	500	0	0	1,000
Recovery Action 1c	SRB	Barriers to Migration	Provide upstream passage at Daguerre Point Dam in the Yuba River.	2	Army Corps, NMFS, state and other federal agencies	5	63,000	0	0	0	63,000
Recovery Action 1d	SRB	Barriers to Migration	Construct a structure that will provide volitional passage for upstream migrating adults Fremont and Tisdale Weirs.	2	USBR, CDWR, other state and federal agencies	5	0	0	0	0	0
Recovery Action 1e	SRB	Barriers to Migration	Assess the feasibility of Sacramento Deep Water Ship Channel lock operation during the green sturgeon upstream migration period.	2	NMFS, state and other federal agencies	20	25	25	25	25	100

Recovery Action 1f	SRB	Barriers to Migration	Provide volitional upstream passage for green sturgeon at the Anderson-Cottonwood Irrigation District (ACID) Dam if a spawning habitat suitability study indicates that suitable upstream habitat is currently present or if upstream habitat is expected to become suitable in the foreseeable future.	2	NMFS, ACID, state and other federal agencies	20	150	18,000	50	50	18,250
Research Priority 1a	SRB, SFBDE	Barriers to Migration	Conduct research to assess migration of green sturgeon in the Sacramento Deep Water Ship Channel and Port of Sacramento (i.e., upstream locks).	3	NMFS, CDFW, USFWS, other state and federal agencies, academic institutions	3	450	0	0	0	450
Research Priority 1b	SRB, SFBDE	Barriers to Migration	Conduct research to determine the effects on green sturgeon migration from the operations of the Delta Cross Channel gates.	3	NMFS, CDFW, USFWS, other state and federal agencies, academic institutions	5	0	450	0	0	450
Recovery Action 2a	SRB	Altered Water Flow, Altered Water Temperature	Modify operations or facilities in the Oroville-Thermalito Complex to maintain suitable water temperatures and flows for spawning and recruitment throughout the sDPS spawning and rearing period in the Feather River.	2	FERC, CDWR, other state and federal agencies, NGOs	5	125	0	0	0	125
Recovery Action 2b	SRB, SFBDE	Altered Water Flow, Altered Water Temperature	Develop temperature and flow targets in accessible spawning, incubation, and rearing habitat through long-term monitoring of spawning, larvae, and juvenile distribution and recruitment.	2	NMFS, USBR, CDWR, other federal and state agencies	10	1,250	1,250	0	0	2,500
Recovery Action 2c	SRB	Altered Water Flow, Altered Water Temperature	Assess temperature and flow in the Yuba River based on suitable conditions for green sturgeon production in the Sacramento and Feather rivers. If necessary, study the feasibility of modifying water operations on the Yuba River to support spawning and recruitment.	2	CDWR/local water agencies, Army Corps, NMFS, CDFW, USFWS	5	250	0	0	0	250

Research Priority 2a	SFBDE	Altered Water Flow, Altered Water Temperature	Evaluate the effects of habitat modification and/or restoration (e.g., levee alteration, channel reconnection, floodplain connectivity measures) on green sturgeon recruitment and growth.	2	NMFS, USBR, state and other federal agencies, private landowners and companies	15	120	120	120	0	360
Research Priority 2b	СВЕ	Altered Water Flow, Altered Water Temperature, Altered Sediment, Altered Turbidity	Determine the effects of water management on green sturgeon habitat in the CBEs and consequent effects, if any, on individual growth and survival	3	State agencies, Army Corps, Bonneville Power Administration (Columbia River)	4	0	120	120	0	240
Recovery Action 3a	SRB, SFBDE	Take (Entrainment in Water Diversions)	Identify current and proposed water diversions posing significant risk to green sturgeon.	2	NMFS, state and other federal agencies	2	250	0	0	0	250
Recovery Action 3b	SRB, SFBDE	Take (Entrainment in Water Diversions)	Develop operations and/or screening guidelines.	2	NMFS, state and other federal agencies	2	0	250	0	0	250
Recovery Action 3c	SRB, SFBDE	Take (Entrainment in Water Diversions)	Apply operations or screening guidelines to diversions in the mainstem Sacramento, Feather, and Yuba rivers or SFBDE such that early life stage entrainment is below a level that limits juvenile recruitment.	2	CDFW, USFWS, NMFS, Army Corps, CDWR/water agencies, CDPR, NGOs, private landowners and companies	10	0	8,000	8,000	0	16,000
Research Priority 3a	SFBDE, CBE, NM	Take (Entrainment from Hydrokinetic Projects)	Conduct research to determine the impacts of hydrokinetic facilities, especially those using turbines.	3	NMFS, state and other federal agencies, private companies	10	0	200	300	0	500
Recovery Action 4a	SRB, SFBDE	Take (Poaching)	Reduce poaching in the Sacramento, Feather, and Yuba rivers and when the weirs overtop at the Yolo and Sutter bypasses through increased enforcement presence or improved relocation methods.	2	CDFW, NMFS, other state and federal agencies	20	12,500	12,500	12,500	12,500	50,000

Recovery Action 4b	CBE, NM	Take (Fisheries)	Implement measures to reduce fisheries bycatch of green sturgeon in commercial and recreational fisheries and complete Fishery Management and Evaluation Plans for state fisheries encountering sDPS green sturgeon.	2	NMFS, CDFW, ODFW, WDFW	9	525	375	0	0	900
Research Priority 4a	SRB, SFBDE	Take (Poaching)	Conduct research to estimate the annual level of mortality of sDPS green sturgeon from poaching.	2	State agencies, NMFS	3	300	0	0	0	300
Research Priority 4b	CBE, NM	Take (Fisheries)	Conduct research to develop an estimate of green sturgeon immediate and post-release mortality and sub-lethal effects from incidental capture in fisheries (e.g., gillnet, hook and line fisheries (CBE); coastal trawl fisheries (NM)).	2	ODFW and WDFW, federal agencies, academic institutions, NGOs	7	390	390	0	0	780
Recovery Action 5a	SRB, SFBDE	Contaminants	Improve compliance and implementation of Best Management Practices (BMPs) to reduce input of point and non-point source contaminants within the SRB and SFBDE.	2	Army Corps, USBR, CDWR/water agencies, NMFS, CDFW, CDPR, USFWS, county and city agencies, private landowners	10	0	0	0	0	0
Research Priority 5a	SRB, SFBDE, CBE	Altered Prey Base, Contaminants	Conduct research to identify contaminants and contaminant concentrations in all life stages of green sturgeon and their prey base.	2	Academic institutions, state and federal agencies	10	1,500	1,500	0	0	3,000
Research Priority 5b	SRB, SFBDE, CBE	Altered Prey Base, Contaminants	Conduct research to determine the toxicity of identified contaminants on green sturgeon (e.g., physiologically) and their prey base.	2	Academic institutions, state and federal agencies	10	0	1,500	1,500	0	3,000
Recovery Action 6a	SRB	Altered Water Temperature	Forecast changes in temperatures in accessible spawning and rearing habitat in the Sacramento, Feather, and Yuba rivers for the next century. Use available lab-based tolerances and optima from nDPS as well as sDPS field data to assess the viability of spawning and rearing habitat over forecasted temperature change.	2	NMFS, academic institutions, state and other federal agencies	2	0	250	0	0	250

Recovery Action 6b	CBE, NM	Altered Water Temperature	Forecast temperature changes in CBE and NM habitats and potential response of the sDPS.	2	State and federal agencies, Army Corps, Bonneville Power Administration, academic institutions	2	0	250	0	0	250
Research Priority 6a	All areas	Native and Non-native Species	Conduct research to determine how native and non-native species compete with green sturgeon for habitat.	3	Academic institutions, state and federal agencies	15	0	500	500	500	1,500
Research Priority 6b	СВЕ	Barriers to Migration	Conduct research to determine the effect of water quality, including anoxic conditions, on habitat use of green sturgeon.	3	Academic institutions, state and federal agencies, Army Corps	10	0	0	300	300	600
Research Priority 6c	All areas	Altered Prey Base, Loss of Wetland Function	Conduct research to gain a better understanding of the prey base of all life stages of green sturgeon and potential effect of non-native species and climate change.	3	Academic institutions, state and federal agencies	5	0	550	550	0	1,100
Recovery Action 7a	SFBDE, CBE	Predation	Develop actions to reduce predation on sDPS green sturgeon in areas where high rates of predation occur based on an evaluation of the severity of marine mammal predation on sDPS green sturgeon.	3	NMFS, USFWS, state and federal agencies, Army Corps in the Columbia River	3	0	250	0	0	250
Research Priority 7a	SRB, SFBDE, CBE	Predation	Conduct research to determine predation by native and non-native species and potential impact on sDPS recovery.	3	Academic institutions, state and federal agencies	3	0	1,400	0	0	1,400
Recovery Action 8a	SRB	Altered Sediment	Improve compliance and implementation of BMPs to reduce input of non-point source sediment within the upper SRB.	3	EPA, SWRCB, RWQCB, USDA, RCDs, industry, individuals	10	0	0	0	0	0
Research Priority 8a	SRB	Water Depth Modification	Conduct research to evaluate sDPS spawning substrate suitability in the Sacramento, Feather, and Yuba rivers.	2	State and federal agencies, academic institutions	3	300	0	0	0	300

Research Priority 8b	СВЕ	Altered Turbidity, Altered Sediment	Conduct research on the effects of changes in turbidity and sediment load on green sturgeon habitat in the CBEs and consequent effects, if any on individual growth and survival.	3	State and federal agencies, Army Corps and Bonneville Power Administration in the Columbia River	3	0	300	0	0	300
Recovery Action 9a	СВЕ	Contaminants (Oil and Chemical Spill)	Assess efficacy of oil and chemical spill response plans in the sDPS range in minimizing potential adverse effects to green sturgeon and develop updated plans as necessary.	3	EPA, USFWS, CDFW, Oregon DEQ, WDOE, ADEC, NMFS	5	0	50	0	0	50
Research Priority 9a	NM	Disease	Include condition/health study in long-term green sturgeon monitoring to determine potential risk of disease to the sDPS.	3	State and federal agencies, academic institutions	10	0	2,500	2,500	0	5,000
Monitoring Priority 1	SRB	N/A	Monitor the annual abundance of sDPS green sturgeon spawning adults in the Sacramento, Feather, and Yuba rivers.	2	State and federal agencies, academic institutions, private companies	20	734	734	734	734	2,936
Monitoring Priority 2	SRB	N/A	Monitor trends in the annual production of larval sDPS green sturgeon from the Sacramento, Feather, and Yuba rivers.	2	State and federal agencies, academic institutions, private companies	20	1,000	1,000	1,000	1,000	4,000
Monitoring Priority 3	SRB, SFBDE	N/A	Monitor trends in the annual production and habitat use of juvenile sDPS green sturgeon in the SRB and SFBDE.	2	State and federal agencies, academic institutions	20	3,500	3,500	3,500	3,500	14,000
Monitoring Priority 4	SRB, SFBDE, CBE	N/A	Monitor the population age structure (size classes) of sDPS green sturgeon once every five years.	2	State and federal agencies, academic institutions	20	100	100	100	100	400

Monitoring Priority 5	SRB, SFBDE	N/A	Assess genetic diversity of spawning and juvenile sDPS green sturgeon annually, if possible, or for at least three consecutive years each tenyear period. Develop a system to assess effective population size of sDPS spawning adults.	2	State and federal agencies, academic institutions, private companies	20	65	65	65	65	260
Monitoring Priority 6	SFBDE, CBE, NM	N/A	Use telemetry to monitor sDPS use of estuaries and coastal environments.	3	State and federal agencies, academic institutions, Army Corps, Bonneville Power Administration (Columbia River)	20	6,000	6,000	6,000	6,000	24,000
Monitoring Priority 7	All areas	N/A	Work cooperatively with fisheries that regularly encounter the sDPS to utilize these encounters as a source of monitoring data on recovery.	2	NMFS, state agencies	20	100	100	100	100	400
Monitoring Priority 8	All areas	N/A	Implement strategies in state, federal, and tribal fisheries to monitor and reduce the take of green sturgeon in fisheries.	3	NMFS, state agencies, tribes	20	50	50	50	50	200
Monitoring Priority 9	All areas	SRB	Implement long-term monitoring of contaminants levels in adults and compare to inter-annual spawning and recruitment to understand potential relationships between contaminant levels, reproduction, and recruitment.	2	State and federal agencies, academic institutions	15	25	25	25	0	75
Education & Outreach Priority 1	All areas	N/A	Present recovery plan aims, objectives, criteria and actions to interested user groups and management agencies as well as school groups.	3	NMFS, state and federal agencies, NGOs	10	29	15	0	0	44

Education & Outreach Priority 2	All areas	N/A	Develop outreach program for law enforcement personnel, fishing guides, and fishermen on green sturgeon protection under Federal and State laws and the potential problems of post-release mortality and poaching. Distribute the green sturgeon identification flyers coast wide (include in State fishing regulations and websites, and post at boat ramps, fishing sites, and bait shops).	2	NMFS, state and federal agencies, NGOs	5	250	0	0	0	250	
---------------------------------------	--------------	-----	---	---	--	---	-----	---	---	---	-----	--

Literature Cited

- 21112112
- Adams, P. B., C. B. Grimes, J. E. Hightower, S. T. Lindley, M. L. Moser. 2002. Status review
- for the North American green sturgeon Acipenser medirostris. NOAA, National Marine
- Fisheries Service, Southwest Fisheries Science Center, Santa Cruz, CA. 57 p.
- Adams, P. B., C. B. Grimes, J. E. Hightower, S. T. Lindley, M. L. Moser, and M. J. Parsley.
- 2007. Population status of North American green sturgeon *Acipenser medirostris*. Env. Biol.
- 2118 Fish. 79:339-356.
- Allen, P. J., and J. J. Cech. 2007. Age/size effects on juvenile green sturgeon, *Acipenser*
- 2120 *medirostris*, oxygen consumption, growth, and osmoregulation in saline environments. Env.
- 2121 Biol. Fish. 79:211-229.
- Allen, P.J., M. Nicholl, S. Cole, A. Vlazny, and J. J. Cech, Jr. 2006. Growth of larval to
- juvenile green sturgeon in elevated temperature regimes. Trans. Am. Fish. Soc. 135: 89-96.
- Allen, P. J., M. McEnroe, T. Forostyan, S. Cole, M. M. Nicholl, B. Hodge, and J. J. Cech Jr.
- 2125 2011. Ontogeny of salinity tolerance and evidence for seawater-entry preparation in juvenile
- green sturgeon, *Acipenser medirostris*. J. Comp. Physiol. B 181:1045-1062
- Anderson, E. C, T. C. Ng, E. D. Crandall, and J. C. Carlos. 2017. Genetic and individual
- 2128 assignment of tetraploid green sturgeon with SNP assay data. Conserv. Genet. DOI
- 2129 10.1007/s10592-017-0963-5.
- 2130 Ayres, W. O. 1854. Descriptions of three new species of sturgeon San Francisco. Proceedings of
- the California Academy of Natural Sciences 1:14-15.
- 2132 Bakke, A. M., D. H. Tashjian, C. F. Wang, S. H. Lee, S. C. Bai, S. S. O. Hung. 2010.
- 2133 Competition between selenomethionine and methionine absorption in the intestinal tract of
- green sturgeon (*Acipenser medirostris*). Aquat. Toxicol. 96: 62-69.
- Beamesderfer, R., M. Simpson, G. Kopp, J. Inman, A. Fuller and D. Demko. 2004. Historical
- and current information on green sturgeon occurrence in the Sacramento and San Joaquin
- 2137 rivers and tributaries. S. P. Cramer & Associates, Inc.
- Beamesderfer, R. C. P., M. L. Simpson, and G. J. Kopp. 2007. Use of life history information in
- 2139 a population model for Sacramento green sturgeon. Env. Biol. Fish. 79:315-337.
- Benson, R. L., S. Turo, and B. W. McCovey Jr. 2007. Migration and movement patterns of green
- sturgeon (*Acipenser medirostris*) in the Klamath and Trinity rivers, California, USA.
- 2142 Environ. Biol. Fishes 79:269-279.
- Billard, R. and Lecointre, G. 2000. Rev. Fish Biol. Fisheries 10: 355.
- 2144 doi:10.1023/A:1012231526151
- 2145 BRT. 2005. Green sturgeon (Acipenser medirostris) status review update. Prepared for the
- National Marine Fisheries Service. 36 pp.

- Birstein V. J. and W. E. Bemis. 1997. How many species are there within the genus Acipenser?
- 2148 Env. Biol. Fish.48:157-163.
- Borin J. M., M. L. Moser, A. G. Hansen, D. A. Beauchamp, S. C. Corbett, B. R. Dumbauld, C.
- 2150 Pruitt, J. L. Ruesink, C. Donoghue. (unpublished) Energetic requirements of green sturgeon
- 2151 (Acipenser medirostris) feeding on burrowing shrimp (Neotrypaea californiensis) in
- estuaries: importance of temperature, reproductive investment, and residence time.
- Brown, K. 2007. Evidence of spawning by green sturgeon, Acipenser medirostris, in the upper
- 2154 Sacramento River, California. Environ. Biol. Fishes 79:297-303.
- 2155 CALFED Science Review Panel. 2009. Independent review of a draft version of the 2009 NMFS
- 2156 OCAP biological opinion.
- Carretta, J. V., E. Oleson, D. W. Weller, A. R. Lang, K. A. Forney, J. Baker, B. Hanson, K.
- Martien, M. M. Muto, M. S. Lowry, J. Barlow, D. Lynch, L. Carswell, R. L. Brownell Jr., D.
- 2159 K. Mattila, and M. C. Hill. 2013. U.S. Pacific Marine Mammal Stock Assessments: 2012.
- U.S. Department of Commerce, NOAA Technical Memorandum, NMFS-SWFSC-504. 378
- 2161 p.
- 2162 CDFG. 1992. Sturgeon in relation to water development in the Sacramento-San Joaquin estuary;
- 2163 Entered by the California Department of Fish and Game for the State Water Resources
- 2164 Control Board 1992 water rights phase of the Bay-Delta Estuary proceedings. WRINT-DFG-
- 2165 Exhibit 28.
- 2166 CDFG. 2002. California Department of Fish and Game comments to NMFS regarding green
- sturgeon listing. 129 p.
- 2168 CDFW. 2013. Comments submitted in response to NMFS' invitation to review the green
- sturgeon Southern DPS draft status review.
- 2170 Cech, J. J. Jr., S. I. Doroshov, G. P. Moberg, B. P. May, R. G. Schaffter, and D. M. Kohlhorst.
- 2171 2002. Biological assessment of green sturgeon in the Sacramento-San Joaquin watershed
- 2172 (Phase 1). Final Report to the CALFED Bay-Delta Program. Project #98-C-15, Contract #B-
- 2173 81738.
- 2174 Chapman, J.W., B. R. Dumbauld, G. Itani, and J. C. Markham. 2012. An introduced Asian
- parasite threatens northeastern Pacific estuarine ecosystems. Biological Invasions 14:1221-
- 2176 1236.
- 2177 CH2M HILL. 2014. West-Wide Climate Risk Assessment: Sacramento and San Joaquin Basins
- 2178 Climate Impact Assessment. Report prepared for the U.S. Department of the Interior, Bureau
- of Reclamation. Available at http://www.usbr.gov/WaterSMART/wcra/docs/ssjbia/ssjbia.pdf
- 2180 Colway, C. and D. E. Stevenson. 2007. Confirmed records of two green sturgeon from the
- Bering Sea and Gulf of Alaska. Northwestern Naturalist 88(3):188-192.

2182	Cramer Fish Sciences.	2011.	Memo:	Green Sturgeon	Observations	at Daguerre	Point Dam,
------	-----------------------	-------	-------	----------------	--------------	-------------	------------

- Yuba River, CA. Paul Bergman. June 7, 2011.
- Deng, X., J. P. Van Eenennaam, and S. Doroshov. 2002. Comparison of early life stages and
- growth of green and white sturgeon. In Van Winkle W., P.J. Anders, D.H. Secor, and D.A.
- Dixon (eds). Biology, management, and protection of North American sturgeon. AFS
- 2187 Symposium 28:237-248.
- DeRiu, N., J-W. Lee, S. S. Y. Huang, G. Moniello and S. S. O. Hung. 2014. Effect of dietary
- selenomethionine on growth performance, tissue burden, and histopathology in green and
- white sturgeon. Aquat. Toxicol.: http://dx.doi.org/10.1016/j.aquatox.2013.12.030
- 2191 DuBois, J., M. D. Harris, and J. Mauldin. 2014. 2013 Sturgeon Fishing Report Card:
- 2192 Preliminary Data Report. Available at
- 2193 http://www.dfg.ca.gov/delta/data/sturgeon/bibliography.asp
- DuBois, J. and M. D. Harris. 2015. 2014 Sturgeon Fishing Report Card: Preliminary Data
- 2195 Report. Available at http://www.dfg.ca.gov/delta/data/sturgeon/bibliography.asp
- 2196 DuBois, J. and M. D. Harris. 2016. 2015 Sturgeon Fishing Report Card: Preliminary Data
- Report. Available at http://www.dfg.ca.gov/delta/data/sturgeon/bibliography.asp
- 2198 DuBois, J. and A. Danos. 2017. 2016 Sturgeon Fishing Report Card: Preliminary Data Report.
- Available at http://www.dfg.ca.gov/delta/data/sturgeon/bibliography.asp
- Dumbauld, B. R., D. L. Holden, and O. P. Langness. 2008. Do sturgeon limit burrowing shrimp
- populations in Pacific Northwest estuaries? Env. Biol. Fishes. 83:283-296.
- Durand, J., W. Fleenor, R. McElreath, M. J. Santos, P. Moyle. 2016. Physical controls on the
- distribution of the submersed aquatic weed *Egeria densa* in the Sacramento–San Joaquin
- Delta and implications for habitat restoration. San Francisco Estuary and Watershed Science.
- 2205 doi: http://dx.doi.org/10.15447/sfews.2016v14iss1art4.
- 2206 Erickson, D. L., and J. E. Hightower. 2007. Oceanic distribution and behavior of green sturgeon
- 2207 (Acipenser medirostris). In Munro, J., J.E. Hightower, K. McKown, K.J. Sulak, A.W.
- Kahnle, and F. Caron, eds. Anadromous sturgeons: habitats, threats, and management. AFS
- 2209 Symposium 56: 197-211.
- Erickson, D. L and M. A. H. Webb. 2007. Spawning periodicity, spawning migration, and size at
- maturity of green sturgeon, *Acipenser medirostris*, in the Rogue River, Oregon. Env. Biol.
- 2212 Fishes. 79:255–268.
- 2213 EPRI 2013. EPRI Workshop on EMF and Aquatic Life. Technical Report.
- https://tethys.pnnl.gov/sites/default/files/publications/EPRI_2013.pdf
- 2215 EPRI 2016. Assessment of potential impact of electromagnetic fields from undersea cable on
- migratory fish behavior. Period covering January 2014-June 2016. EPRI, Palo Alto, CA: 2016

- Feist, G. W., M. A. Webb, D. T. Gundersen, E. P. Foster, C. B. Schreck, A. G. Maule, and M. S.
- Fitzpatrick. 2005. Evidence of detrimental effects of environmental contaminants on growth
- and reproductive physiology of white sturgeon in impounded areas of the Columbia River.
- 2220 Environ. Health. Perspect. 113:1675–1682.
- Ficklin, D. L., I. T. Stewart, and E. P. Maurer. 2012. Projections of 21st century Sierra Nevada
- local hydrologic flow components using an ensemble of general circulation models. J. Am.
- 2223 Water Resources Assoc. 48(6):1104-1125.
- Fisheries and Oceans Canada. 2014. Recovery strategy for White Sturgeon (Acipenser
- 2225 transmontanus) in Canada [Final]. In Species at Risk Act Recovery Strategy Series. Ottawa:
- Fisheries and Oceans Canada. 252 pp.
- Franklin, I. R. 1980. Evolutionary changes in small populations. *In*: Soulé, M.E. and B.A.
- Wilcox, editors. Conservation biology: an evolutionary-ecological perspective, pp. 135-149.
- 2229 Sunderland, MA: Sinauer Associates.
- Frew, J. A. 2013. Environmental and Systemic Exposure Assessment for Green Sturgeon
- Following Application of Imidacloprid for the Control of Burrowing Shrimp in Willapa Bay,
- Washington. Ph.D. Dissertation. University of Washington.
- Frew, J. A., Sadilek, M. and Grue, C. E. 2015, Assessing the risk to green sturgeon from
- 2234 application of imidacloprid to control burrowing shrimp in Willapa Bay, Washington—Part
- 2235 I: Exposure characterization. Environ Toxicol Chem, 34: 2533–2541. doi:10.1002/etc.3089
- Ganssle, D. 1966. Fishes and decapods of San Pablo and Suisun bays. Pages 64-94 in: D. W.
- Kelley (compiler) (Ed.). Ecological studies of the Sacramento-San Joaquin estuary, Part I:
- Zooplankton, zoobenthos, and fishes of San Pablo and Suisun bays, zooplankton and
- 2239 zoobenthos of the Delta. California Department of Fish and Game, Fish Bulletin 133.
- 2240 Grosholz, E. D., L. A. Levin, A. C. Tyler, and C. Neira. 2009. Changes in community structure
- 2241 and ecosystem function following *Spartina alterniflora* invasion of Pacific estuaries. In:
- Human Impacts on Salt Marshes: A Global Perspective. University of California Press.
- Haller, L. Y., S. S. O Hung, S. Lee, J. G. Fadel, J.-H. Lee, M. McEnroe, and N. A. Fangue. 2015.
- 2244 Effects of nutritional status on the osmoregulation of green sturgeon (*Acipenser medirostris*).
- 2245 Physiological and Biochemical Zoology 88(1): 22-42.
- Heublein, J. C., J. T. Kelly, C. E. Crocker, A. P. Klimley, and S. T. Lindley. 2009. Migration of
- green sturgeon, *Acipenser medirostris*, in the Sacramento River. Env. Biol. Fish. 84:245-258.
- Heublein, J., R. Bellmer, R. D. Chase, P. Doukakis, M. Gingras, D. Hampton, J. A. Israel, Z. J.
- Jackson, R. C. Johnson, O. P. Langness, S. Luis, E. Mora, M. L. Moser, L. Rohrbach, A. M.
- Seesholtz, T. Sommer, and J. S. Stuart. 2017a. Life History and Current Monitoring
- 2251 Inventory of San Francisco Estuary Sturgeon. U.S. Department of Commerce, NOAA
- Technical Memorandum NMFS-SWFSC-589.

- Heublein, J., R. Bellmer, R. D. Chase, P. Doukakis, M. Gingras, D. Hampton, J. A. Israel, Z. J.
- Jackson, R. C. Johnson, O. P. Langness, S. Luis, E. Mora, M. L. Moser, L. Rohrbach, A. M.
- Seesholtz, and T. Sommer. 2017b. Improved Fisheries Management Through Life 32 Stage
- 2256 Monitoring: the Case for the Southern Distinct Population Segment of North American
- Green Sturgeon and the Sacramento-San Joaquin River White Sturgeon. U.S. Department of
- 2258 Commerce, NOAA Technical Memorandum NMFS-SWFSC-588.
- 2259 Hildebrand, L. R. and M. Parsley. 2013. Upper Columbia White Sturgeon Recovery Plan 2012
- Revision. Prepared for the Upper Columbia White Sturgeon Recovery Initiative. 129p. + 1
- app. Available at: www.uppercolumbiasturgeon.org
- Huff, D. D., S. T. Lindley, P. S. Rankin and E. A. Mora. 2011. Green sturgeon physical habitat
- use in the coastal Pacific Ocean. PLoS ONE 6(9): e25156.
- 2264 doi:10.1371/journal.pone.0025156.
- Huff, D. D., S. T. Lindley, B. K. Wells and F. Chai. 2012. Green sturgeon distribution in the
- Pacific ocean estimated from modeled oceanographic features and migration behavior.
- 2267 PLoSONE 7(9): e45852. doi:10.1371/journal.pone.0045852.
- Israel, J. A., J. F. Cordes, M. A. Blumberg, and B. May. 2004. Geographic patterns of genetic
- differentiation among collections of green sturgeon. N. Am. J. Fish. Man. 24: 922-931.
- Israel, J. A., M. Thomas, R. Corwin, A. Hearn, R. Chase, and A. P. Klimley. 2010. Implications
- of seasonal migration impediments on green sturgeon on the Sacramento River. Poster
- presented at 6th Biennial Bay–Delta Science Conference. September 27-29, 2010.
- Sacramento, CA.
- 2274 IUCN (International Union for Conservation of Nature). 2001. IUCN Red List Categories and
- 2275 Criteria: Version 3.1. IUCN Species Survival Commission. IUCN, Gland, Switzerland and
- 2276 Cambridge, UK.
- Jackson, Z. J., J. J. Gruber, and J. P. Van Eenennaam. 2016. White sturgeon spawning in the
- San Joaquin River, California, and effects of water management. J. Fish and Wildlife
- 2279 Management 7: 171-180.
- Jamieson, G. S., E. D. Grosholz, D. A. Armstrong and R. W. Elner (1998) Potential ecological
- implications from the introduction of the European green crab, *Carcinus maenas* (Linneaus),
- to British Columbia, Canada, and Washington, USA, Journal of Natural History, 32:10-11,
- 2283 1587-1598, DOI: 10.1080/00222939800771121
- Keefer, M. L., R. J. Stansell, S. C. Tackley, W. T. Nagy, K. M. Gibbons, C. A. Peery, and C. C.
- Caudill. 2012. Use of radiotelemetry and direct observations to evaluate sea lion predation
- on adult pacific salmonids at Bonneville Dam. Transactions of the American Fisheries
- 2287 Society 141: 1236-1251.
- Kelly, J. T., A. P. Klimley, and C. E. Crocker. 2007. Movements of green sturgeon, *Acipenser*
- 2289 *medirostris*, in the San Francisco Bay Estuary, California. Env. Biol. Fish. 79:281-295.

- Klimley A. P., E. D. Chapman, J. J. Cech, D. E. Cocherell, N. A. Fangue, M. Gingras, Z.
- Jackson, E. A. Miller, E. A. Mora, J. B. Poletto, et al. 2015a. Sturgeon in the Sacramento-San
- Joaquin Watershed: new insights to support conservation and management. 2015. San
- Francisco Estuary and Watershed Science 13(4).
- Klimley, A. P., M. Thomas, and A. Hearn 2015b. Juvenile green sturgeon movements and
- identification of critical rearing habitat. In: Klimley AP, Doroshov SI, Fangue NA, May BP.
- 2296 2015. Sacramento River green sturgeon migration and population assessment. Sacramento
- 2297 (CA): U.S. Bureau of Reclamation.
- Knowles, N. and D. R. Cayan. 2002. Potential effects of global warming on the Sacramento/San
- Joaquin watershed and the San Francisco estuary. Geophysical Research Letters 29(18):38-
- 2300 1-38-4.
- Kogut, N. J. 2008. Overbite clams, *Corbula amurensis*, defecated alive by white sturgeon,
- 2302 Acipenser transmontanus. California Fish and Game 94(3):143-149.
- 2303 Kynard, B., E. Parker, and T. Parker. 2005. Behavior of early life intervals of Klamath River
- green sturgeon, *Acipenser medirostris*, with a note on body color. Env. Biol. Fish. 72:85-97.
- Lee, J-W., N. De Riu, L. Seunghyung, C. Bai, G. Moniello, and S. S. O. Hung, 2011. Effects of
- dietary methylmercury on growth performance and tissue burden in juvenile green
- 2307 (Acipenser medirostris) and white sturgeon (A. transmontanus). Aquat. Toxicol. 105: 227–
- 2308 234.
- Linares-Casenave, J., I. Werner, J. P. Van Eenennaam, and S. I. Doroshov. 2013. Temperature
- stress induces notochord abnormalities and heat shock proteins expression in larval green-
- sturgeon (Acipenser medirostris Ayres 1854). J. Appl. Ichthyol. 1-10.
- Lindley, S.T., M. L. Moser, D. L. Erickson, M. Belchik, D. W. Welch, E. Rechisky, J. T. Kelly,
- J. Heublein, and A. P. Klimley. 2008. Marine migration of North American green sturgeon.
- 2314 Trans. Am. Fish. Soc. 137:182-194.
- Lindley, S. T., D. L. Erickson, M. L. Moser, G. Williams, O. P. Langness, B. W. McCovey, M.
- Belchik, D. Vogel, W. Pinnix, J. T. Kelly, J. C. Heublein, and A. P. Klimley. 2011.
- Electronic tagging of green sturgeon reveals population structure and movement among
- 2318 estuaries. Trans. Am. Fish. Soc. 140:108-122.
- Linville, R. G., S. N. Luoma, L. Cutter, and G. A. Cutter. 2002. Increased selenium threat as a
- result of invasion of the exotic bivalve *Potamocorbula amurensis* into the San Francisco
- 2321 Bay-Delta. Aquatic Toxicology 57:51–64
- Lockington, W. N. 1879. Report on the food fishes of San Francisco. In: Biennial Report of the
- Commissioners of Fisheries of the State of California for the years of 1878-1879, pp 17-63.
- Lower Yuba River Accord River Management Team Planning Group (LYRARMTPG). 2010.
- 2325 Lower Yuba River Water Temperature Objectives Technical Memorandum. 75pp.

- 2326 Mayfield, R. B., and J. J. Cech. 2004. Temperature effects on green sturgeon bioenergetics.
- 2327 Trans. Am. Fish. Soc. 133:961-970.
- 2328 McElhany, P., M. H. Rucklelshaus, M. J. Ford, T. C. Wainwright, and E.P. Bjorkstedt. 2000.
- Viable salmonid populations and the recovery of evolutionarily significant units. NOAA
- 2330 Technical Memorandum NMFS-NWFSC-42.
- 2331 Mora, E. A., S. T. Lindley, D. L. Erickson, and A. P. Klimley. 2009. Do impassable dams and
- flow regulation constrain the distribution of green sturgeon in the Sacramento River,
- 2333 California? J. Applied Ichthyol. 25:39-47.
- 2334 Mora E. A. 2016. A Confluence of Sturgeon Migration: Adult Abundance and Juvenile Survival.
- 2335 PhD Dissertation, Univ. Calif., Davis.
- Moser, M. L., and S. T. Lindley. 2007. Use of Washington estuaries by subadult and adult green
- 2337 sturgeon. Env. Biol. Fish. 79:243-253.
- 2338 Moser, M. L., K. Patten, S. Corbett, and S. T. Lindley. 2017. Abundance and distribution of
- sturgeon feeding pits in a Washington estuary Environ Biol Fish 100: 597.
- 2340 doi:10.1007/s10641-017-0589-y
- Moser, M. L., J. A. Israel, M. Neuman, S. T. Lindley, D. L. Erickson., B. W. McCovey, and A.
- P. Klimley. 2016. Biology and life history of Green Sturgeon (Acipenser medirostris Ayres,
- 2343 1854): state of the science. J. Appl. Ichthyol., 32: 67–86. doi:10.1111/jai.13238
- Moyle, P. B. 2002. Inland Fishes of California. University of California Press, Berkeley, CA.
- 2345 502 pp.
- 2346 Moyle, P. B., R. M. Yoshiyama, J. E. Williams, and E. D. Wikramanayake. 1995. Fish species of
- special concern in California. University of California, Davis.
- Mussen, T. D., D. Cocherell, J. B. Poletto, J. S. Reardon, Z. Hockett, A. Ercan, H. Bandeh, M.
- Levent Kavvas, J. J. Cech Jr., and N. A. Fangue. 2014. Unscreened water-diversion pipes
- pose an entrainment risk to the threatened green sturgeon, *Acipenser medirostris*. PLoS ONE
- 2351 9(1): e86321. doi:10.1371/journal.pone.0086321
- Nakamoto, R. J., T. T. Kisanuki, and G. H. Goldsmith. 1995. Age and growth of Klamath River
- green sturgeon (*Acipenser medirostris*). USFWS # 93-FP-13, 20 p.
- Nelson, P. A., D. Behrens, J. Castle, G. Crawford, R. N. Gaddam, S. C. Hackett, J. Largier, D.
- P.Lohse, K. L. Mills, P. T. Raimondi, M. Robart, W. J. Sydeman, S. A. Thompson, and S.
- Woo. 2008. Developing wave energy in coastal California: potential socio-economic and
- environmental effects. California Energy Commission, PIER Energy-Related Environmental
- 2358 Research Program & California Ocean Protection Council CEC-500-2008-083.

2360 2361 2362 2363 2364 2365	 Nguyen, R. M. and C. E. Crocker. 2006. The effects of substrate composition on foraging behavior and growth rate of larval green sturgeon, <i>Acipenser medirostris</i>. Environ Biol Fish 76: 129. doi:10.1007/s10641-006-9002-y Niggemyer, A. and T. Duster. 2003. Final assessment of potential sturgeon passage impediments SP-F3.2 Task 3A. Prepared for CDWR under the direction of SWRI. Sacramento, CA. September 2003.
2366 2367	NMFS. 1990. 55 FR 24296, Endangered and Threatened Species: Listing and Recovery Priority Guidelines. Federal Register 55 pages 24296-24298. June 15, 1990
2368 2369 2370	NMFS. 2003. 68 FR 4433. Endangered and Threatened Wildlife and Plants; 12-Month Finding on a Petition to List North American Green Sturgeon as a Threatened or Endangered Species. Federal Register 68 pages 4433-4441.
2371 2372 2373	NMFS. 2006. 71 FR 17757. Endangered and Threatened Species: Endangered and Threatened Wildlife and Plants: Threatened Status for Southern Distinct Population Segment of North American Green Sturgeon. Federal Register 71 pages 17757-17766. April 7, 2006.
2374 2375	NMFS. 2008. Draft Biological Report, Proposed Designation of Critical Habitat for the Southern Distinct Population Segment of North American Green Sturgeon. September 2008.
2376 2377 2378	NMFS. 2009. 74 FR 52300. Endangered and Threatened Species: Final Rulemaking To Designate Critical Habitat for the Threatened Southern Distinct Population Segment of North American Green Sturgeon. Federal Register 74 pages 52300-52351. October 9, 2009.
2379 2380 2381	NMFS. 2009a. Biological Opinion on the Long-term Central Valley Project and State Water Project Operations Criteria and Plan. NOAA, NMFS, Southwest Regional Office, Sacramento, California.
2382 2383	NMFS. 2009b. Biological Opinion on Nationwide Permit 48 Washington. NMFS Northwest Region. April 28, 2009.
2384 2385 2386	NMFS. 2010. 75 FR 30714. Endangered and Threatened Species: Final Rulemaking To Establish Take Prohibitions for the Threatened Southern Distinct Population Segment of North American Green Sturgeon. Federal Register 75 pages 30714-30730. June 2, 2010.
2387 2388 2389 2390	NMFS. 2014. Recovery plan for the Evolutionarily Significant Units of Sacramento River winter-run Chinook salmon and Central Valley spring-run Chinook salmon and the Distinct Population Segment of California Central Valley steelhead. California Central Valley Area Office. April 2014.
2391 2392 2393	NMFS. 2015. Southern Distinct Population Segment of the North American Green Sturgeon (<i>Acipenser medirostris</i>) 5-Year Review: Summary and Evaluation. West Coast Region, Long Beach, CA.
2394 2395 2396	NMFS. 2016. Listing Endangered and Threatened Species and Designating Critical Habitat; Implementing Changes to the Regulations for Designating Critical Habitat. Federal Register 81 pages 7414-7440. February 11, 2016.

- NMFS. 2016a. Biological Opinion on Oroville Facilities Hydroelectric Project Relicensing
- 2398 (Project No. 2100-134). NOAA, NMFS, West Coast Region. December 5, 2016.
- Normandeau, Exponent, T. Tricas, and A. Gill. 2011. Effects of EMFs from Undersea Power
- Cables on Elasmobranchs and Other Marine Species. U.S. Dept. of the Interior, Bureau of
- Ocean Energy Management, Regulation, and Enforcement, Pacific OCS Region, Camarillo,
- 2402 CA. OCS Study BOEMRE 2011-09.
- North, J. A., R. A. Farr, and P. Vescei. 2002. A comparison of meristic and morphometric
- characters of green sturgeon *Acipenser medirostris*. J. Applied Ichthyology 18:234-239.
- ODFW. 2017. Comments submitted to NMFS regarding draft recovery plan for the Southern
- 2406 DPS of green sturgeon.
- Patten, K. 2014. The Impacts of nonnative Japanese Eelgrass (*Zostera japonica*) on commercial
- shellfish production in Willapa Bay, WA. Agricultural Sciences, 5, 625-633. doi:
- 2409 10.4236/as.2014.57066.
- Poletto, J. B., D. R. Cocherell, N. Ho, J. J. Cech Jr., A. P. Klimley, N. A. Fangue. 2014a.
- Juvenile green sturgeon (*Acipenser medirostris*) and white sturgeon (*Acipenser transmontanus*)
- behavior near water-diversion fish screens: experiments in a laboratory swimming flume.
- Canadian Journal of Fisheries and Aquatic Sciences 71: 1030–1038.
- Poletto, J. B., D. R. Cocherell, T. D. Mussen, A. Ercan, H. Bandeh, M. L. Kavvas, J. J. Cech Jr.,
- and N. N. Fangue. 2014b. Efficacy of a sensory deterrent and pipe modification in decreasing
- 2416 entrainment of juvenile green surgeon (*Acipenser medirostris*) at unscreened water
- 2417 diversions. Conserv. Physiol. 2: 1-12.
- 2418 Poytress, W. R., J. J. Gruber, and J. P. Van Eenennaam. 2011. 2010 upper Sacramento River
- green sturgeon spawning habitat and larval migration surveys. Annual Report of U.S. Fish
- and Wildlife Service to U.S. Bureau of Reclamation, Red Bluff, CA.
- 2421 Poytress, W. R., J. J. Gruber, and J. P. Van Eenennaam. 2012. 2011 upper Sacramento River
- green sturgeon spawning habitat and larval migration surveys. Annual Report of U.S. Fish
- and Wildlife Service to U.S. Bureau of Reclamation, Red Bluff, CA.
- 2424 Poytress W. R., J. J. Gruber, J. P. Van Eenennaam, and M. Gard M. 2015. Spatial and temporal
- 2425 distribution of spawning events and habitat characteristics of Sacramento River green
- 2426 sturgeon. Trans Am Fish Soc 144(6):1129-1142.
- Radtke, L. D. 1966. Distribution of smelt, juvenile sturgeon, and starry flounder in the
- Sacramento-San Joaquin Delta with observations on food of sturgeon. In Turner, J.L. and
- D.W. Kelly (eds.) Ecological studies of the Sacramento-San Joaquin Estuary. Part II;
- California Department of Fish and Game, Fish Bulletin 136:115-119.

2431	Rosales-Casian, J. R.	and C. Almeda-Juar	egui. 2009. Unusua	l occurrence of a	green sturgeon

- 2432 (Acipenser medirostris) at El Socorro Bay, Baja California, Mexico. California Cooperative
- Fisheries Investigations, CalCoFI Reports 50:169-171.
- Sardella, B. A. and D. Kultz. 2014. The physiological responses of green sturgeon (*Acipenser*
- 2435 *medirostris*) to potential global climate stressors. Physiological and Biochemical Zoology
- 2436 87(3): 456-463.
- Schaffter, R. G. 1997. White sturgeon spawning migrations and location of spawning habitat in
- the Sacramento River, California. California Fish and Game 83:1-20.
- Schreier, A., O. P. Langness, J. A. Israel and E. Van Dyke. 2016. Further investigation of green
- sturgeon (*Acipenser medirostris*) distinct population segment composition in non-natal
- estuaries and preliminary evidence of Columbia River spawning. Env. Biol. Fish. DOI
- 2442 10.1007/s10641-016-0538-1.
- Seesholtz A. M., M. J. Manuel, and J. P. Van Eenennaam. 2015. First documented spawning and
- 2444 associated habitat conditions for green sturgeon in the Feather River, California. Environ.
- 2445 Biol. Fishes 98(3):905-912.
- 2446 Silvestre, F., J. Linares-Casenave, S. I. Doroshov, and D. Kültz. 2010. A proteomic analysis of
- green and white sturgeon larvae exposed to heat stress and selenium. Science of the Total
- 2448 Environment 408:3176–3188.
- Soulé, M. E. 1980. Thresholds for survival: maintaining fitness and evolutionary potential. *In*:
- Soulé, M.E. and B.A. Wilcox, editors. Conservation biology: an evolutionary-ecological
- perspective, pp. 151-170. Sunderland, MA: Sinauer Associates.
- 2452 State Water Resources Control Board. 2016. Working Draft Scientific Basis Report for Ne w and
- 2453 Revised Flow Requirements on the Sacramento River and Tributaries, Eastside Tributaries to
- 2454 the Delta, Delta Outflow, and Interior Delta Operations. Available at
- 2455 http://www.waterboards.ca.gov/waterrights/water_issues/programs/bay_delta/comp_review.s
- 2456 html
- 2457 Stillwater Sciences and Wiyot Tribe Natural Resources Department. 2017. Status, distribution,
- 2458 and population of origin of green sturgeon in the Eel River: results of 2014–2016 studies.
- 2459 Prepared by Stillwater Sciences, Arcata, California and Wiyot Tribe, Natural Resources
- 2460 Department, Loleta, California, for National Oceanic and Atmospheric Administration,
- Fisheries Species Recovery Grants to Tribes, Silver Springs, Maryland.
- Thomas, M. J., M. T. Peterson, N. Friedenberg, J. P. Van Eenennaam, J. R. Johnson, J. J.
- 2463 Hoover, and A.P. Klimley. 2013. Stranding of spawning run green sturgeon in the
- Sacramento River: post-rescue movements and potential population-level effects. N.A. J.
- 2465 Fish. Management: 33:287-387.
- 2466 USBR and CDWR. 2012. Yolo Bypass Salmonid Habitat Restoration and Fish Passage
- 2467 Implementation Plan. September 2012. 140 pp.

- 2468 USFWS. 1995. Working paper on restoration needs: habitat restoration actions to double natural
- production of anadromous fish in the Central Valley of California. Volume 3, Section H:
- 2470 White and green sturgeon. Pp. 3-Xh-1 to 3-Xh-3. Prepared for the USFWS under the
- direction of the Anadromous Fish Restoration Program Core Group, Stockton, CA. 544 p.
- Van Eenennaam, J.P., M. A. H. Webb, X. Deng, S. I. Doroshov, R. B. Mayfield, J. J. Cech, Jr.,
- D. C. Hillemeier, and T. E. Wilson. 2001. Artificial spawning and larval rearing of Klamath
- River green sturgeon. Trans. Am. Fish. Soc. 130:159-165.
- Van Eenennaam, J. P., J. Linares-Casenave, X. Deng, and S. I. Doroshov. 2005. Effect of
- incubation temperature on green sturgeon embryos, *Acipenser medirostris*. Env. Biol. Fish.
- 2477 72:145-154.
- Van Eenennaam, J. P., J. Linares, S. I. Doroshov, D. C. Hillemeier, T. E. Wilson, and A. A.
- Nova. 2006. Reproductive conditions of the Klamath River green sturgeon. Trans. Am. Fish.
- 2480 Soc. 135:151-163.
- Vaz, P. G., E. Kebreab, S. S. O. Hung, J. G. Fadel, S. Lee, and N. A. Fangue. 2015. Impact of
- nutrition and salinity changes on biological performances of green and white sturgeon. PLoS
- 2483 ONE 10(4):e0122029. doi:10.1371/journal.pone.0122029
- Waples, R. S., D. Teel, J. M. Myers, and A. Marshall. 2004. Life history divergence in Chinook
- salmon: historic contingency and parallel evolution. Evolution 58:386-403.
- 2486 Washington State Department of Ecology. 2012. Preparing for a Changing Climate Washington
- State's Integrated Climate Response Strategy. Publication No. 12-01-004. Available at
- 2488 www.ecy.wa.gov/biblio/1201004.html
- 2489 Washington Department of Fish and Wildlife (WDFW) and Oregon Department of Fish and
- 2490 Wildlife (ODFW). 2012. Submission in response to Federal Register notice (77 FR 64959,
- 2491 October 24, 2012).
- Werner, I., J. Linares-Casenave, J. P. Van Eenennaam, and S. I. Doroshov. 2007. The effect of
- temperature stress on development and heat-shock protein expression in larval green
- sturgeon. (Acipenser medirostris) Env. Biol. Fish. 79:191-200.